

# **Historic Preservation Commission Regular Meeting**

City of Dripping Springs Council Chambers 511 Mercer Street – Dripping Springs, Texas Thursday, April 04, 2024, at 4:00 PM

# AGENDA

# CALL TO ORDER & ROLL CALL

# Commission Members

Dean Erickson, Chair Ashley Bobel, Vice Chair Delbert Bassett Minnie Glosson-Needham Haley Hunt Steve Mallett Richard Moore

Staff, Consultants, & Appointed/Elected Officials

City Administrator Michelle Fischer Planning Director Tory Carpenter Deputy City Attorney Aniz Alani Deputy City Secretary Cathy Gieselman Architectural Consultant Meredith Johnson, MSHP

# PRESENTATION OF CITIZENS

A member of the public that wishes to address the Commission on any issue, regardless of whether it is posted on this agenda, may do so during Presentation of Citizens. It is the request of the Commission that individuals wishing to speak on agenda items with a public hearing hold their comments until the item is being considered. Individuals are allowed two (2) minutes each to speak and may not cede or pool time. Those requiring the assistance of a translator will be allowed additional time to speak. Individuals are not required to sign in; however, it is encouraged. Individuals that wish to share documents with the Commission must present the documents to the City Secretary or City Attorney providing at least eight (8) copies; if eight (8) copies are not provided, the Commission will receive the documents the following day. Audio Video presentations will not be accepted during Presentation of Citizens. By law no action shall be taken during Presentation of Citizens; however, the Chair may provide a statement of specific factual information, recitation of existing policy, or direction or referral to staff.

# MINUTES

**<u>1.</u>** Approval of the March 7, 2024, Historic Preservation Commission regular meeting minutes.

## **BUSINESS AGENDA**

- **2.** Discuss and consider possible action regarding the Historic Preservation Commission Fiscal Year 2025 Budget Recommendation.
- **<u>3.</u>** Presentation, discussion, and consideration of acceptance of the Old Fitzhugh Road Local Historic District Resurvey Historic Resources Survey Report.
- **4.** Public hearing and consideration of approval of COA2024-0002: Application for Certificate of Appropriateness for the the addition of a covered entrance and roof line alterations for the existing building located at 575 Old Fitzhugh Road in the Old Fitzhugh Road Historic District. *Applicant: McKena & Bryan Strobel* 
  - a. Presentationb. Staff Reportc. Public Hearingd. COA2024-0002

## **CLOSED SESSION**

The Commission has the right to adjourn into closed session on any item on this agenda and at any time during the course of this meeting to discuss any matter as authorized by law or by the Open Meetings Act, Texas Government Code Sections 551.071 (Consultation With Attorney), 551.072 (Deliberation Regarding Real Property), 551.073 (Deliberation Regarding Prospective Gifts), 551.074 (Personnel Matters), 551.076 (Deliberation Regarding Security Devices or Security Audits), and 551.087 (Deliberation Regarding Economic Development Negotiations), and 551.089 (Deliberation Regarding Security Devices or Security Audits). Any final action or vote on any Closed Session item will be taken in Open Session.

#### **UPCOMING MEETINGS**

#### Historic Preservation Commission Meetings

May 2, 2024, at 4:00 p.m. June 6, 2024, at 4:00 p.m. July 11, 2024, at 4:00 p.m.

## **City Council Meetings**

April 16, 2024, at 6:00 p.m. May 7, 2024, at 6:00 p.m. May 21, 2024, at 6:00 p.m. June 4, 2024, at 6:00 p.m.

### ADJOURN

### TEXAS OPEN MEETINGS ACT PUBLIC NOTIFICATION OF MEETING

I certify that this public meeting is posted in accordance with Texas Government Code Chapter 551, Open Meetings. This meeting agenda is posted on the bulletin board at the City of Dripping Springs City Hall,

located at 511 Mercer Street, and on the City website at, www.cityofdrippingsprings.com, on March 29, 2024, at 11:30 AM.

Cathy Gieselman, Deputy City Secretary

*This facility is wheelchair accessible. Accessible parking spaces are available. Requests for auxiliary aids and services must be made 48 hours prior to this meeting by calling (512) 858-4725.* 



# Historic Preservation Commission Regular Meeting

City of Dripping Springs Council Chambers 511 Mercer Street – Dripping Springs, Texas Thursday, March 07, 2024, at 4:00 PM

# MINUTES

# CALL TO ORDER & ROLL CALL

With a quorum of the Commission present, Chair Erickson called the meeting to order at 4:01 p.m.

# Commission Members present were:

Dean Erickson, Chair Ashley Bobel, Vice Chair Minnie Glosson-Needham Steve Mallett Richard Moore

# Commission Members absent were:

Delbert Bassett Haley Hunt

# Staff, Consultants, & Appointed/Elected Officials

City Administrator Michelle Fischer Deputy City Secretary Cathy Gieselman Planning Director Tory Carpenter Deputy City Administrator Shawn Cox

# PRESENTATION OF CITIZENS

A member of the public that wishes to address the Commission on any issue, regardless of whether it is posted on this agenda, may do so during Presentation of Citizens. It is the request of the Commission that individuals wishing to speak on agenda items with a public hearing hold their comments until the item is being considered. Individuals are allowed two (2) minutes each to speak and may not cede or pool time. Those requiring the assistance of a translator will be allowed additional time to speak. Individuals are not required to sign in; however, it is encouraged. Individuals that wish to share documents with the Commission must present the documents to the City Secretary or City Attorney providing at least eight (8) copies; if eight (8) copies are not provided, the Commission will receive the documents the following day. Audio Video presentations will not be accepted during Presentation of Citizens. By law no action shall be taken during Presentation of Citizens; however, the Chair may provide a statement of specific factual information, recitation of existing policy, or direction or referral to staff.

No one spoke during Presentation of Citizens.

### **MINUTES**

# 1. Approval of the November 2, 2023, Historic Preservation Commission regular meeting minutes.

A motion was made by Commissioner Mallett to approve the November 2, 2023, Historic Preservation Commission regular meeting minutes. Vice Chair Bobel seconded the motion which carried unanimously 5 to 0.

## **BUSINESS AGENDA**

# 2. Presentation of the Fiscal Year 2025 Budget Calendar and consideration of the appointment of a Budget Committee.

Shawn Cox reviewed the budget calendar that was approved by City Council at the May 2<sup>nd</sup> meeting and addressed questions from Commissioners.

Michelle Fischer provided handouts and reviewed the FY2024 Budget and Commission Goals approved 4/6/23, handouts are on file. She will reach out to the sign vendor for a proposal to include signs for Old Fitzhugh Road and also have them look at Dripping Springs Historic plaques.

Commissioners shared concerns about the appearance of the planters and landscaping in the Historic District. Michelle will contact the landscaping vendor that previously maintained the area to see how much it would cost to clean it up and add some plants.

There were no appointments to the Budget Committee; the Commissioners provided staff direction regarding FY2025 budget planning. Shawn will provide additional budget information at the April meeting which will include up to date actuals of the FY2024 budget.

# **3.** Discuss and consider approval of the Historic Preservation Commission's participation in the Dripping Springs Women's Club Historical Mercer Street Walking Tour.

Michelle Fischer presented the Historical Mercer Street Tour information which is on file. The Women's Club asked for volunteers from the Commission to assist with two locations, the Domino Hall, and the Stephenson Building. Vice Chair Bobel, Commissioner Moore, and Commissioner Glosson-Needham volunteered to assist; Commissioner Mallett also said he may be able to assist. The tour is scheduled for April 21, 2024. A quorum notice will be posted for this event.

A motion was made by Vice Chair Bobel to approve the Historic Preservation Commission's participation in the Dripping Springs Women's Club Historical Mercer Street Walking Tour. Commissioner Moore seconded the motion which carried 5 to 0.

## **CLOSED SESSION**

The Commission has the right to adjourn into closed session on any item on this agenda and at any time during the course of this meeting to discuss any matter as authorized by law or by the Open Meetings Act, Texas Government Code Sections 551.071 (Consultation With Attorney), 551.072 (Deliberation

Regarding Real Property), 551.073 (Deliberation Regarding Prospective Gifts), 551.074 (Personnel Matters), 551.076 (Deliberation Regarding Security Devices or Security Audits), and 551.087 (Deliberation Regarding Economic Development Negotiations), and 551.089 (Deliberation Regarding Security Devices or Security Audits). Any final action or vote on any Closed Session item will be taken in Open Session.

The Commission did not meet in Closed Session.

### **UPCOMING MEETINGS**

#### Historic Preservation Commission Meetings

April 4, 2024, at 4:00 p.m. May 2, 2024, at 4:00 p.m. June 6, 2024, at 4:00 p.m.

#### **City Council Meetings**

March 19, 2024, at 6:00 p.m. April 2, 2024, at 6:00 p.m. April 16, 2024, at 6:00 p.m. May 7, 2024, at 6:00 p.m.

#### ADJOURN

A motion was made by Commissioner Mallett to adjourn the meeting. Vice Chair Bobel seconded the motion which carried 5 to 0.

This regular meeting adjourned at 5:04 p.m.

March 7, 2024 Page **3** of **3** 



05 March 2024

# A COST PROPOSAL TO CITY OF DRIPPING SPRINGS for HISTORIC PRESERVATION SERVICES for the historic districts in DRIPPING SPRINGS, TX

This cost proposal is not an agreement but is provided for budgetary purposes only. The fees outlined below are subject to change. The City of Dripping Springs, Texas (City) seeks a cost proposal from Post Oak Preservation Solutions, LLC (Post Oak) in order to to update the surveys for the Mercer Street and Hays Street Historic Districts as well as to update the Historic Preservation Program Implementation Manual.

# **Resurvey Hays Street Historic District**

Scope of Work	Fee Estimate
Retainer due upon execution of this agreement	\$1,625
Completion of survey fieldwork	\$3,250
Submit HRSR draft 1 to city of comments	\$6,500
Revise & Finalize HRSR	\$3,250
TOTAL	\$14,625

# **Resurvey Mercer Street Historic District**

Scope of Work	Fee Estimate
Retainer due upon execution of this agreement	\$1,625
Completion of survey fieldwork	\$3,250
Submit HRSR draft 1 to city of comments	\$6,500
Revise & Finalize HRSR	\$3,250
TOTAL	\$14,625



# Update & Revise Historic Preservation Program Implementation Manual

Scope of Work	Fee Estimate
In-depth document & program audit	\$2,500
Stakeholder Meetings	\$3,750
Draft 1 (text only)	\$6,900
Draft 2 (illustrated)	\$4,400
Final draft	\$4,000
TOTAL	\$21,550
ADD. OPTION: Public Meetings	\$1,500 per meeting
ADD. OPTION: Commission Training	\$1,750

2 of 2

Item 2.

# DRIPPING SPRINGS Texas

City of Dripping Springs FY 2025 Tax Rate & Budget Adoption Important Dates & Deadlines

Approved by Council: March 5, 2024

The attached Budget Calendar outlines the statutory dates and planning activities for City Staff, B Commissions, Committees and City Council as they relate to the Budget Process for Fiscal Year 2025. Calendar activities in RED note deadlines for staff & City Council, and Public Notifications. The Finance Director will coordinate with City Administration, the City Attorney and City Secretary regarding all notices, ordinances and resolutions as adopted, to include filing the proper documents with County and State Entities. The City Council will hold the following meetings regarding the Tax Rate and Budget Adoption:

- June 04, 2024: Budget Workshop
- June 18, 2024: Budget Workshop
- July 02, 2024: Budget Workshop
- July 16, 2024: Budget Workshop
- August 06, 2024: Budget Workshop, Set Proposed Tax Rate, and Discussion
- August 20, 2024: Budget Workshop
- September 03, 2024: Budget Workshop, Public Hearings on Tax Rate and Budget, and Possible Adoption of the Budget\*
- September 17, 2024: Adoption of Approved Budget and Tax Rate, and Ratification of Tax Rate\*\*

\*The Council may choose to either adopt the budget or postpone adoption to the following meeting on September 17, 2024.

# \*\*If the total property tax revenue is raised, the Council will need to Ratify the Tax Rate with a resolution.

All other calendar dates are related to the budget planning process for City staff to include recommendations from boards, commissions, and committees. Budget process activities are listed below each calendar for reference. The following boards, commissions and committees will submit budget recommendations:

- DSRP Board of Directors
- Economic Development Committee
- Emergency Management Committee
- Farmers Market Committee
- Founders Day Commission
- Historic Preservation Commission
- Parks & Recreation Commission
- TIRZ No. 1 & No. 2 Board
- Transportation Committee

The Finance Director will provide staff with the proper forms and budget planning materials related to individual requests and department requests. Staff will work with their supervisor and the Finance Director to draft and submit their requests, and Staff Liaisons to Boards, Commissions and Committees will hold meetings to discuss and provide recommendations for requests. The City Secretary will make sure that each meeting following approval of the Budget Calendar has a budget review/recommendation added to the abovementioned board and commission agendas. The City Secretary does not draft committee agendas but is available to staff for assistance. Please make sure you attach, or forward for attachment documents for agenda discussion items.



**City of Dripping Springs** 

FY 2025 Tax Rate & Budget Adoption

**Important Dates & Deadlines** 

March 5, 2024	City Council Approval of Budget Calendar and Presentation on Legislative Changes to the Budget Process
May 17, 2024	City Staff Department Budget Requests Due to Administration (includes individual staff member requests submitted to supervisors and IT related requests)
May 31, 2024	Board, Commission and Committee Budget Recommendations Due; City Staff Employee Pay Recommendations Due from Department Heads
June 4, 2024	City Council Budget Workshop
June 18, 2024	City Council Budget Workshop
June 28, 2024	Finance files Proposed Budget with City Secretary
July 2, 2024	City Council Budget Workshop
July 16, 2024	City Council Budget Workshop
August 6, 2024	City Council Budget Workshop, Set Proposed Tax Rate, and Discussion
August 15, 2024	Publication of Notice of Proposed Tax Rate, and Tax Rate and Budget Public Hearings (Submit for publication August 8, 2024)
August 15, 2024	Begin Continuous Notice of Proposed Tax Rate on City Website with Public Hearing Dates for Budget and Tax Rate Hearing, and Notice of Tax Rate
August 20, 2024	City Council Budget Workshop
September 3, 2024	City Council Budget Workshop – Public Hearings on Tax Rate and Budget (Must take action to either adopt or postpone adoption of the Budget to the September 17, 2024, City Council meeting)
September 17, 2024	City Council Meeting – Adoption of Budget, Ratification of the Tax Rate (if total property tax revenue is raised) and Adoption of the Tax Rate
September 18, 2024	Publication of Tax Rate and Budget on City Website, File Tax Rate and Budget with County and State Entities
September 26, 2024	Publication of Notice of Approved Tax Rate and Budget (Submit for publication on September 19, 2024)

# March 20Z4

MONDAY	TUESDAY	WEDNESDAY	THURSDAY	FRIDAY
				1
4	5	6	7	8
	CC Meeting:			
	Budget		Historic Preservation	**Staff obtain
	Presentation &		Commission Budget	proper budget
	Budget Calendar		Discussion	request forms from
	Approval			Finance Director
11	12	13	14	15
Founders Day		DSRP Board		
Commission Budget		Budget Discussion		
Discussion				
18	19	20	21	22
			Farmers Market	
			Committee	
		Parks & Recreation	Discussion	
TIRZ Board Budget		<b>Commission Budget</b>	Emergency	
Discussion		Discussion	Management	
			Commission Budget	
			Discussion	
25	26	27	28	29
Transportation				
Committee Budget		Economic		Departmental IT
Discussion		Development		budget requests
		Committee Budget		due to City
Founders Day		Discussion		Administrator
Commission Budget		DISCUSSION		Auministrator
Discussion				

- Finance provides necessary budget information and request forms to develop individual and department budget requests.
- Staff begins meeting with boards, commissions, committees, and council members to discuss budget recommendations and form budget planning committees, if that is usual practice.
- Staff department heads review IT related software and equipment requests with Administration, Finance & IT and determine any additional costs related to infrastructure. Requests due to Administration & Finance by March 29<sup>th</sup>.

# April 2024

			_	<u></u>
MONDAY	TUESDAY	WEDNESDAY	THURSDAY	FRIDAY
1	2	3	4	5
			Historic Preservation	HOT Grant
			Commission Budget	Application Available
			Discussion	
	Staff review draft budg	et requests with superviso	rs and Finance Director	
8	9	10	11	12
		DSRP Board		
		Budget Discussion		
	Staff review draft buda	et requests with superviso	ors and Finance Director	
15	16	17	18	19
			Farmers Market	
TIRZ Board Budget			Committee Budget	
Discussion		Parks & Recreation	Discussion	
		Commission Budget		
Founders Day		Discussion	Emergency	
Commission Budget		Discussion	Management	
Discussion			Committee Budget	
			Discussion	
22	23	24	25	26
Transportation		Economic		
Committee Budget				
Discussion		Development		
		Committee Budget		
		Discussion		
29	30			
			l	

\*\*Dates may vary according to progress

- Staff continues meeting with boards, commissions, committees, and council members to discuss budget recommendations and form budget planning committees, if that is usual practice.
- Staff reviews draft budget requests with supervisors and Finance.

# May 20z4

MONDAY	TUESDAY	WEDNESDAY	THURSDAY	FRIDAY
		1	2	3
			Historic Preservation Commission Approve Recommendation	HOT Grant Applications Due
6	7	8	9	10
		DSRP Board Approve Recommendation		
13	14	15	16	17
TIRZ Board Budget Approve Recommendation Founders Day Commission		Parks & Recreation Commission Approve Recommendation	Farmers Market Committee Approve Recommendation Emergency Management Committee Approve Recommendation	City Staff Department Budget Requests Due (Includes individual staff requests)
20	21	22	23	24
Transportation Committee Approve Recommendation		Economic Development Committee Approve Recommendation		
	City Ad	ministration Budget Deve	lopment	
27	28	29	30	31
				Board, Commission, Committee, & Council Member
	City Administration	Budget Development		Budget Recommendations
·				Due

- City Staff continues meeting with boards, commissions, committees, and council members to review and approve budget requests and recommendations.
- City Staff continues to develop individual and department budget requests and updates them with feedback provided by Administration & Finance. Staff/Departmental requests due by May 17<sup>th</sup>.
- Administration, Finance & IT work with vendors and staff on options and costs for IT related expenses.
- Administration & Finance draft proposed budget and review with staff and council members as necessary.
- All board, commission, committee, and council member recommendations due to Administration & Finance by May 31<sup>st</sup>.

# June 20z4

MONDAY	TUESDAY	WEDNESDAY	THURSDAY	FRIDAY
3	4	5	6	7
	CC Meeting: Budget Workshop			HOT Grant Program Recommendation Due
		Budget Review w/Mayor		
10	11	12	13	14
Founders Day Commission Approve Recommendation				
		Budget Review w/Mayor		
17	18	19	20	21
	CC Meeting: Budget Workshop			
		Budget Review w/Mayor		
		budget heview w/wayor		
24	25	26	27	28
				Proposed Budget Filed with City Secretary & Post to Website

- Administration & Finance begin budget review with the Mayor.
- City Council holds 1<sup>st</sup> budget workshop to review and discuss proposed budget on June 4<sup>th</sup>.
  - $\circ$   $\;$  Review of Budget Process Review of Assumptions
- City Council holds 2<sup>nd</sup> budget workshop to review and discuss proposed budget on June 18<sup>th</sup>.
  - $\circ$   $\;$  Review of General, Agriculture, Landscaping, Sidewalk, & PEG Funds  $\;$
- Finance files proposed budget with City Secretary on June 28<sup>th</sup>.
- City Secretary posts proposed budget on city website and copy given to reception for public inspection.

# July 20Z4

MONDAY	TUESDAY	WEDNESDAY	THURSDAY	FRIDAY
1	2	3	4	5
	CC Meeting: Budget Workshop			
8	9	10	11	12
15	16	17	18	19
	CC Meeting: Budget Workshop			
22	23	24	25	26
			Certified Tax Rolls Due	
29	30	31		

- City Staff continues to meet with council members assigned to discuss recommendations.
- City Council holds 3<sup>rd</sup> Budget Workshop on July 2<sup>nd</sup>.
  - Review of Utilities, Impact Fees & TWDB project.
- City Council holds 4<sup>th</sup> Budget Workshop on July 16<sup>th</sup>
  - o Review of Parks (General Fund), DSRP, Parkland Dedication & Development & HOT

# August 20z4

MONDAY	TUESDAY	WEDNESDAY	THURSDAY	FRIDAY
			1	2
5	6	7	8	9
	CC Meeting:			
	Budget Workshop			
	**Set Proposed Tax			
	Rate			
12	13	14	15	16
			**Publication of	
			Proposed Tax Rate & Budget Public	
			Hearings	
			Begin Continuous	
			Notice on City	
			website	
19	20	21	22	23
	CC Monting			
	CC Meeting: Budget Workshop			
	Budget Workshop			
26	27	28	29	30

- City Staff continues to meet with council members assigned to discuss recommendations.
- City Council holds 5<sup>th</sup> Budget Workshop on August 6<sup>th</sup>.
  - Review of outstanding or requested items.
- Council sets Proposed Tax Rate on August 6<sup>th</sup>.
- City Secretary submits notice to Century News and Hays Free Press regarding Public Hearing dates for proposed Tax Rate and Budget on August 8<sup>th</sup> for publication on August 15<sup>th</sup>.
- City Secretary & Communications begin continuous notification of public hearing on city website on August 15<sup>th</sup>.
- City Council holds 6<sup>th</sup> Budget Workshop on August 20<sup>th</sup>.
  - Review of outstanding or requested items.

Item 2.

# September 20z4

			<u> </u>	
MONDAY	TUESDAY	WEDNESDAY	THURSDAY	FRIDAY
2	3	4	5	6
	CC Meeting: Budget Workshop Public Hearing on Tax Rate & Budget			
9	10	11	12	13
16	17	18	19	20
	CC Meeting: 2 <sup>nd</sup> Public Hearing on Tax Rate & Budget Budget Adoption Tax Rate Ratification & Adoption	Publication of Tax Rate & Budget on City website File Tax Rate & Budget with County and State Entities		
23	24	25	26	27
			Publication of Notice of Approved Tax Rate & Budget	
30				

- City Staff continues to meet with council members assigned to discuss recommendations.
- City Council holds 7<sup>th</sup> Budget Workshop on September 3<sup>rd</sup>.
- Council holds public hearings for Proposed Tax Rate & Budget on September 3<sup>rd</sup>.
- City Council adopts Budget and Tax Rate on September 17<sup>th</sup>.
- Finance Director prepares Approved Budget for Fiscal Year 2025 with prescribed cover page.
- City Secretary submits notice to Century News and Hays Free Press regarding Approved Tax Rate and Budget on September 19<sup>th</sup> for publication on September 26<sup>th</sup>.
- City Secretary files Approved Tax Rate and Budget with Hays County and State Entities.

# Historic Preservation Commission FY 2025 Budget Approved:

GL Account Description	Description	FY 2024	FY 2024	FY 2024	FY 2025
		Adopted	Amended	YTD - 3.8.24	Proposed

Expenditures

 General Fund					
Historic District Consultant	3,500.00	3,500.00	2,215.40	3,500.00	
Update Historic Resource Surveys	10,000.00	16,250.00			Based on Quote from Contractor t
Training for Commissioners	3,000.00	3,000.00		3,000.00	
Total Other	16,500.00	22,750.00	2,215.40	6,500.00	
Special Projects		-			
OFR & Hays St. District Signage *	5,000.00	5,000.00		5,000.00	FY25 to include design & construct
Mercer Street pedestrian light banners design & production *	1,500.00	1,500.00		2,500.00	
Total Special Projects	6,500.00	6,500.00	-	7,500.00	
Total Expenditures	23,000.00	29,250.00	2,215.40	14,000.00	

# **Support of Projects:**

• Support improvements to Stephenson Bldg

• Support of advancement of Old Fitzhugh Rd. Improvement Project

# Notes:

\* Eligible for Hotel Occupancy Tax Funds

**\*\*** Eligible for Landscape Funds

# **Proposed Projects:**

- Update of Histroic District Design Standards Est. \$10,000
- Quotes for District Signange
- Hays Signage (Temporary)
- Pricing for New Banner Design
- Sign Design Proposal
- Landscaping

# Notes

to complete Mercer
ction costs





# Old Fitzhugh Road Local Historic District Resurvey Historic Resources Survey Report

**Project Limits**: Old Fitzhugh Road Historic District **City**: Dripping Springs **County**: Hays County, Texas

Submitted To: City of Dripping Springs
Submitted By: Post Oak Preservation Solutions LLC
Authors: Rebecca Lapham Wallisch and Rachel Alison (Architectural Historians)
Draft Submitted: March 8, 2024

# **1.** Table of Contents

1.	Table	e of Contents	1
2.	Intro	duction	4
3.	Sum	nary	5
4.	Surve	ey Methodology	6
2	1.1.	Pre-Survey Preparation	6
2	1.2.	Project Setting	6
	4.2.1.	Historic Land Use	6
	4.2.2.	Current Land Use	7
2	1.3.	Previous Survey Efforts	7
	4.3.1.	1988 Hardy Heck Moore Survey	7
	4.3.2.	2014 Roark-Foster, LLC Survey	7
2	1.4.	Field Survey	8
5.	Rese	arch and Literature Review	9
Ę	5.1.	Pre-Field Research	9
Ę	5.2.	On-site Research and Literature Review	9
6.	Evalu	ation Methodology	10
6	5.1.	Designations and Eligibility Criteria	10
6	5.2.	Criteria for Evaluation	10
6	5.3.	National Register Criteria	10
6	5.4.	National Register Criterion Considerations	11
6	6.5.	Area of Significance	12
6	5.6.	Period of Significance	12
6	6.7.	Seven Aspects of Integrity	13
6	5.8.	National Register Historic Districts	13
	6.8.1.	Contributing	14
	6.8.2.	Non-Contributing	14
6	5.9.	Old Fitzhugh Road Preservation Priority Rating	14
	6.9.1.	High Preservation Priority	14
	6.9.2.	Medium Preservation Priority	14
	6.9.3.	Low Preservation Priority	15
7.	Histo	ric Context	16
7	7.1.	History of Dripping Springs, Texas and Old Fitzhugh Road	16



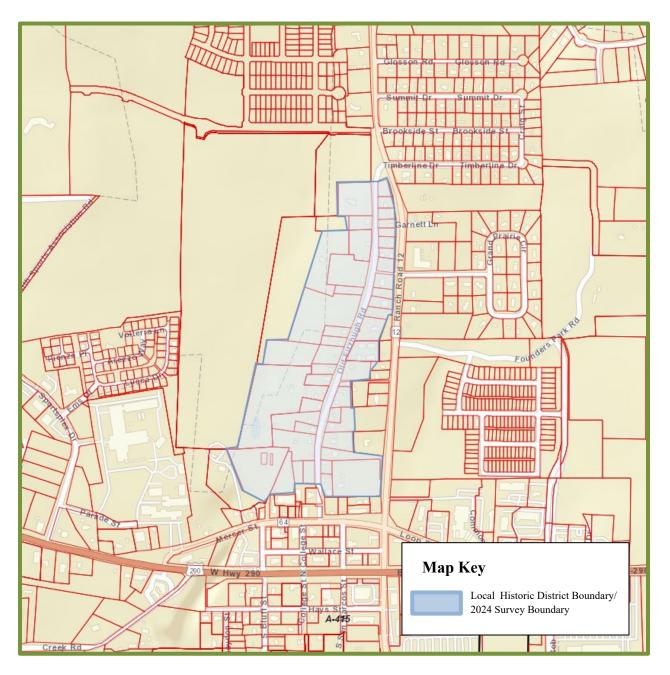
16

7.1.2	Turn of the Century Dripping Springs/Old Fitzhugh Road	18
7.1.3	The Interwar Years	19
7.1.4	Post-War Dripping Springs	20
7.1.5	Modern Dripping Springs	21
8. Surv	vey Results	23
8.1.	Age of Resources	23
8.2.	Architectural Styles and Forms of Resources	24
8.3.	Current Use of Resources	25
8.4.	Condition of Resources as of 2024	25
8.5.	Landscape	25
8.6.	Summary of High, Medium, and Low Preservation Priority Resources	26
8.7.	Threats to the Old Fitzhugh Road Local Historic District	26
9. Nati	onal Register of Historic Places Evaluations	27
9.1.	Potential Individually Eligible Resources	27
9.2 NR	HP Historic District Evaluation	27
9.2.1	Rural Historic Landscape	27
10. Rec	ommendations	33
10.1.	Update Preservation Ordinances and Design Guidelines	33
10.2.	Historic Preservation Commission Trainings	33
10.3.	Additional Survey Opportunities	33
10.3.	1. Heritage Tree Survey	33
10.3.	2. Archeological Survey	34
11. Con	clusion	35
12. Res	ources Consulted	36
13. App	endices	37
Appen	dix A: Maps	37
Appen	dix B: Inventory Table	47
Appen	dix C: Historic Resource Survey Photographs	76
Appen	dix D: Preservation Recommendations Memo	80
Appen	dix E: Inventory Forms	91

Early Settlement History

7.1.1.





# Map 1. Old Fitzhugh Road Local Historic District Survey Area.

The survey area is defined as the boundary of the determined by the City of Dripping Springs' local Old Fitzhugh Road Historic District. Image from Hays CAD, 2023.



# 2. Introduction

Post Oak Preservation Solutions LLC (Post Oak) was contracted by the City of Dripping Springs, Texas to complete a resurvey of the locally designated Old Fitzhugh Road historic district. The Old Fitzhugh Road local historic district was previously surveyed in 2014 by Roark-Foster Consulting, LLC. The district was also partially surveyed during a 1988 historic resources survey of Dripping Springs conducted by Hardy Heck Moore.

As identified by the City of Dripping Springs, the survey area encompassed resources located within the boundary of the locally listed Old Fitzhugh Historic District, which borders Old Fitzhugh Road to the east and west and terminates at the National Register of Historic Places (NRHP)-listed Mercer Street historic district boundary to the south and at the juncture with Ranch Road 12 to the north (see **Map 1**). Post Oak inventoried 76 extant resources on 40 parcels within the district boundaries, including historic-age resources, some vacant lots, and modern infill.

The local Old Fitzhugh Road historic district is a primarily residential and historically agricultural district with some more recent scattered commercial development. The earliest buildings within the district date to the turn of the 20th century, although the district encompasses numerous resources constructed during the post-war building boom, as well as some modern infill. Resources include residential buildings, domestic and agricultural outbuildings, and some commercial buildings. Architectural styles and forms include early American Folk, Folk Victorian, Craftsman, Minimal Traditional, and Ranch. Due to the ongoing growth of Dripping Springs, the district faces development pressure and the need for modern infrastructure.

This report includes a description of the project scope and methodology, a discussion of eligibility criteria, a historic context, an evaluation of survey results, recommendations for individual resources and the districts potentially eligible for federal designation, and recommendations for next steps.



# 3. Summary

#### Project Type:

Reconnaissance-level historic resources resurvey and inventory update

#### **Fieldwork Dates:**

January 11, 2024

#### **Project Limits:**

Old Fitzhugh Road Local Historic District boundary as shown in **Map 1** 

#### **Anticipated HRSR Completion:**

Draft 1: March 8, 2024

Final Draft: April 19, 2024

#### **Project Cutoff Date:**

Typically, "historic-age" is considered 50 years at the time of survey (2024). However, the period of significance for the survey area ends in 1970 corresponding with the construction of the Ranch Road 12 extension. Thus, "historicage" in this document refers to buildings constructed in 1970 or earlier.

#### **Project Setting:**

The survey area is located just north of the NRHP-listed Downtown Dripping Springs Historic District

#### Personnel:

Post Oak Preservation Solutions, LLC

- Ellis Mumford-Russell (Partner)
- Rebecca Wallisch (Project Manager/Senior Architectural Historian)
- Rachel Alison (Architectural Historian)

#### **Boundaries & Resources:**

The survey encompassed the boundary of the locally designated Old Fitzhugh Historic District within the City of Dripping Springs. The district is roughly bound by the unnamed driveway north of the Old Academy property to the south and by RR 12 to the north. Parcels located east and west of Old Fitzhugh, including some vacant lots, are included within the district boundary. Properties within the district are primarily domestic or commercial properties with some scattered domestic and agricultural outbuildings.

# 4. Survey Methodology

Post Oak Preservation Solutions (Post Oak) conducted a reconnaissance-level survey of all historicage properties (built in or before 1974) as well as vacant lots and new infill in the locally designated Old Fitzhugh Road Historic District (see **Map 2 in Appendix A**). The reconnaissance-level survey was conducted following the standards set in *National Register Bulletin 24* and the Secretary of the Interior's Standards for Identification. The results of the survey provide a basic inventory of all buildings within the survey area boundaries and their current condition and historic integrity. Each property with extant buildings or structures was documented on a survey form that provides general information on the buildings and structures. Photographs, an inventory table, and a keyed survey map have all been provided in this report to supplement the forms.

National Register criteria was used to evaluate the current condition of buildings and structures within the district to see if the district retained a high enough concentration of historically significant resources to qualify for listing on the National Register of Historic Places as an historic district. To provide a consistent measure of changes to the district over time, Post Oak assigned resources within the district a high, medium, or low preservation priority rating consistent with the previous two surveys conducted in the area in 1988 and 2014 (see **Section 6.10**).

# 4.1. Pre-Survey Preparation

Prior to fieldwork, Post Oak conducted desktop research and viewed source materials at the Dolph Briscoe Center for American History. The Post Oak project team also reviewed historic aerials, maps, Hays County Appraisal District (CAD) data, City of Dripping Springs GIS data, previous surveys, and other relevant sources to determine which resources were historic-age and extant. Field maps for the survey were created from this research.

# 4.2. Project Setting

# 4.2.1. Historic Land Use

Dripping Springs originated as a cluster of agricultural homesteads established along the Little Barton and Onion creeks in the early 1850s. Although sparsely settled, Dripping Springs and its reliable source of water became a primary waystation between Austin and Fredericksburg. By the turn of the twentieth century, a small, concentrated core of civic, commercial, and domestic buildings clustered around the Austin-Fredericksburg Road, known locally as Mercer Street. Despite this development, the local economy continued to revolve around subsistence farming and ranching, and the community remained overwhelmingly rural.

Development of Old Fitzhugh Road, an informal, meandering roadway extending north from the Mercer Street core, began around 1900 and evolved organically with large, irregularly shaped lots and scattered residential and agricultural development. The earliest extant resources originally constructed along Old Fitzhugh Road date to the late nineteenth and early twentieth centuries and are concentrated near the Mercer Street core (including Resources 23A-B, 31A, 33B, 36A-B, and 37A). The widening of the Austin-Fredericksburg Road (Mercer Street) and its designation as US-290 in the 1930s led to increased automobile travel through Dripping Springs and a wave of new development across town, including new residential development along Old Fitzhugh Road (such



as Resources 19A, 21A-B, 22A-B, 24, and 33A). The post-WWII building boom and the 1959 US-290 bypass sustained a significant period of mid-twentieth-century growth and development along Old Fitzhugh Road that included the construction of new dwellings (such as Resources 1, 5A, 10, 12, 15, 28, and 32A), as well as the relocation of several dwellings to the area (including Resources 8A, 9, 14, and 16). Since the 1970 extension of Ranch Road 12 (RR 12) north from US-290, many buildings that were constructed, repurposed, or relocated along the east side of Old Fitzhugh Road have egresses from both Old Fitzhugh Road and RR 12 (such as Resources 10, 14, and 15) or are oriented toward RR 12 entirely (such as Resources 5A and 8B).

# 4.2.2. Current Land Use

Sustained growth in Austin and Central Texas during recent decades has subsequently led to increasing suburban growth and development in Dripping Springs. Old Fitzhugh Road, which historically developed almost exclusively as a residential and agricultural area, has become increasingly commercial, with different areas zoned Local Retail, General Retail, and Commercial Services. Most conversion to commercial use has involved rehabilitating existing historic dwellings (including Resources 2A, 5A, 8B, 10, 14, 15, 19A, 20, and 27A). One historic dwelling was recently relocated to the area from Austin specifically to serve a commercial use (Resource 6). There are also heavily-modified and new-build commercial buildings near Mercer Street (Resources 37A-C). Modern residential infill along Old Fitzhugh Road has been relatively minimal (Resources 17, 18A-D, 34A-B, and 35).

# 4.3. Previous Survey Efforts

## 4.3.1. 1988 Hardy Heck Moore Survey

In 1988, Hardy Heck Moore (HHM) conducted a survey of pre-1945 buildings and structures in Dripping Springs, centered primarily around the commercial core along Mercer Street and extending along parts of Old Fitzhugh Road and adjacent streets and roadways. The 1988 HMM survey assigned High, Medium, and Low preservation priority ratings to surveyed resources.

# 4.3.2. 2014 Roark-Foster, LLC Survey

In 2014, the City of Dripping Springs contracted with Roark-Foster Consulting, LLC (Roark) for a historic resources survey report of resources located along Old Fitzhugh Road between Mercer Street and RR 12. The survey documented historic-age resources built in or before 1970 and evaluated them based on the priority ratings previously utilized in the HHM 1988 survey report. The 2014 Roark survey based their determinations on properties' potential architectural significance under National Register Criterion C and did not evaluate the properties for their potential association with significant events or persons under National Register Criteria A, B, or D (for more information see **Section 6.2**). At that time, Roark evaluated 36 historic-age buildings on 28 parcels, 23 of which were previously evaluated in 1988 by HHM and 15 of which were newly recorded.<sup>1</sup> The Roark survey did not evaluate all ancillary buildings and structures, particularly those that were not visible from the public right-of-way (ROW).



At the time of the 2014 survey, three buildings previously documented in 1988 had been demolished, while many others had been highly altered. Of the extant properties within the district, Roark determined that three retained a high degree of architectural integrity and were determined to be high preservation priorities as good intact examples of vernacular, hill country residential or agricultural properties (Post Oak Resources 31A, 33A, and 33B).

At the time of the 2014 survey, Roark identified several character defining features of the district, including the meandering road alignment, mature Live Oak trees, informal and irregular building setbacks, domestic and agricultural outbuildings, native limestone materials, limited commercial infill, and narrow roadway without curbs, gutters, or sidewalks.<sup>2</sup>

Since the 2014 survey, the study area has undergone further change. Several additional buildings were demolished (Post Oak Resources 30 and 39), some buildings have experienced alterations (Post Oak Resources 2A, 24, and 37A), and some lots have been developed with modern infill that compromises the historic character of the district (Post Oak Resources 18A-D and 37A-C). See Inventory Table **Appendix B** for an inventory of current resources within the district, including resources which were previously surveyed in the 1988 HHM survey and those inventoried in the 2014 Roark resurvey.

# 4.4. Field Survey

Post Oak conducted a field survey on January 11, 2024, which included:

- Photographing all elevations of each building unless prohibited due to lack of access from the public right-of-way,
- Photographing vacant lots, new construction, and overall streetscapes,
- Recording information about building style and alterations,
- Recording observations about the district's setting, landscape, and historic integrity.

Representative photographs of streetscapes were taken for context and are included in **Appendix C**. Surveyors made every effort to take photographs of each elevation of historic-age resources from the public right-of-way. In the limited circumstances when landscaping, fences, safety concerns, or other obstructions prevented clear photographs, Bing Maps, Google Maps, and StreetView were used to supplement images and evaluations of resources' current conditions.



<sup>&</sup>lt;sup>2</sup> Roark, 5

# **5. Research and Literature Review**

## 5.1. Pre-Field Research

In preparation for this HRSR, Post Oak conducted desktop research to develop a brief context for the survey area. Post Oak also consulted vertical files and source material located at the Dolph Briscoe Center for American History, housed at the University of Texas – Austin. Resources referenced included:

- Historic aerial images from USGS EarthExplorer: 1953,1958, 1962, 1970, 1981, and 1985
- National Register of Historic Places nominations, including: Dripping Springs Downtown Historic District, Joseph M. Pound Farmstead
- Dripping Springs Vertical File
- Hays County Deeds and Plat Maps
- A Complete History of Dripping Springs, Texas

## 5.2. On-site Research and Literature Review

During field survey, Post Oak conducted additional research at the Dripping Springs Public Library to further develop the historic contexts. Post Oak reviewed historic newspaper clippings and other relevant files located in the library's historic archives.



#### 6.1. Designations and Eligibility Criteria

This section discusses the criteria that the National Park Service and the Texas Historical Commission use for National Register of Historic Places (NRHP) eligibility and that are used within the field of historic preservation as best practice to evaluate the eligibility of historic resources. Each resource was assessed with these criteria, although in order to remain consistent with previous survey efforts, Post Oak utilized the National Register criteria to assign High, Medium, or Low preservation priority ratings rather than assigning contributing or non-contributing status to historic-age (constructed within the district Period of Significance, 1881 to 1970) resources (see **Section 6.6**).

### 6.2. Criteria for Evaluation

The National Register of Historic Places, a federally maintained list of historic resources that have been determined worthy of preservation for their significance, is administered by the National Park Service (NPS) at the federal level and by the Texas Historical Commission (THC) at the state level. Both entities provide guidance for evaluating historic resources. NPS National Register Bulletin 15: *How to Apply the National Register Criteria for Evaluation* defines criteria used to determine eligibility for listing and provides guidelines on how to apply the criteria.

Per NPS National Register Bulletin 15, historic resources should be evaluated to determine the:

- Area of Significance
- Period of Significance
- Integrity

The areas and periods of significance identified within the historic context (See **Section 7**) were used to evaluate buildings within the survey area. Seven aspects of integrity were evaluated for each building. In order to qualify for the NRHP, the resource or district must meet National Register Criteria for Evaluation, as defined by NPS National Register Bulletin 15.<sup>3</sup>

#### 6.3. National Register Criteria

The National Park Service has four established criteria under which a resource may be eligible for listing in the National Register of Historic Places. One or more criteria must be satisfied for eligibility. The resource must be a district, site, building, structure, or object that retains a high degree of integrity and meets one or more of the following criteria:

- **Criterion A:** Resources associated with events that have made a significant contribution to broad patterns of our history;
- Criterion B: Resources associated with the lives of persons significant in our past;

<sup>&</sup>lt;sup>3</sup> National Park Service, National Register Bulletin #15: How to Apply the National Register Criteria for Evaluation, Revised 1995.



- Item 3.
- **Criterion C:** Resources that embody the distinctive period of a type, period, or method of construction, or that represent the work of a master, or that possess high artistic values, or that represent a significance and distinguishable entity whose components may lack individual distinction;
- **Criterion D:** Resources that have yielded, or may be likely to yield, information important to prehistory or history.<sup>4</sup>

Although previous survey efforts did not consider resources' potential significance under Criterion A or B within the Old Fitzhugh Road local historic district, Post Oak did take into account a resource's potential significance under Criterion A or B when assigning High, Medium, or Low preservation priority ratings.

During this reconnaissance-level survey, Post Oak did not evaluate resources for their potential significance under Criterion D, as this is primarily utilized for archeological sites and subsurface resources. However, due to the early settlement activities in the area, it is likely that archeological deposits are present that may have the potential to yield information important to the history of the area.

# 6.4. National Register Criterion Considerations

In general, resources eligible for listing in the NRHP are at least 50 years old and do not include cemeteries, birthplaces or graves of historic figures, structures that have been moved from their original locations, reconstructed historic buildings, properties primarily commemorative in nature, and properties that have achieved significance within the past 50 years.<sup>5</sup> However, NPS has determined seven criteria considerations under which properties in the aforementioned list may qualify for the NRHP. These include:

- **Criterion Consideration A:** A religious property deriving primary significance from architectural or artistic distinction or historical importance; or
- **Criterion Consideration B**: A building or structure removed from its original location but which is significant primarily for architectural value, or which is the surviving structure most importantly associated with a historic person or event; or
- Criterion Consideration C: A birthplace or grave of a historical figure of outstanding importance if there is no appropriate site or building directly associated with his or her productive life; or
- **Criterion Consideration D:** A cemetery which derives its primary significance from graves of persons of transcendent importance, from age, from distinctive design features, or from association with historic events; or
- **Criterion Consideration E:** A reconstructed building when accurately executed in a suitable environment and presented in a dignified manner as part of a restoration master plan, and when no other building or structure with the same association has survived; or
- **Criterion Consideration F:** A property primarily commemorative in intent if design, age, tradition, or symbolic value has invested in with its own exceptional significance; or

<sup>&</sup>lt;sup>5</sup> National Park Service, National Register Bulletin #15: How to Apply the National Register Criteria for Evaluation.



<sup>&</sup>lt;sup>4</sup> National Park Service, National Register Bulletin #15: How to Apply the National Register Criteria for Evaluation.

 Criterion Consideration G: A property achieving significance within the past 50 years if it is of exceptional importance.<sup>6</sup>

Most of these criteria considerations do not apply to the Old Fitzhugh Road local historic district, but the district does contain several buildings that were moved to the area from other locations within the period of significance (8A, 9, 14, and 16A). These buildings are not by themselves architecturally significant or the only surviving structures associated with historic persons or events, and thus do not strictly meet Criterion Consideration B.

However, these buildings are reflective of community need during the development boom that occurred in Dripping Springs throughout the postwar and mid-twentieth-century period, and they contribute to the overall historical development patterns of the Old Fitzhugh Road district. Post Oak considered this significance in evaluating moved resources and did not automatically assign them as low priority.

# 6.5. Area of Significance

The area of significance is a broad historical theme associated with a property or area. Each historic resource must be associated with a historic context in order to be determined eligible for the NRHP or contributing to a potential district (**Section 7**). Preliminary review of the historic context identified several historical themes associated with the Old Fitzhugh historic district, although not all properties within the district have an association with every theme identified:

- Criterion A: Exploration/Settlement
- Criterion A: Community Planning and Development
- Criterion A: Agriculture
- Criterion C: Architecture
- Criterion D: Archeology (not evaluated as part of this effort)

See **Section 7** for more information on the historic context of the Old Fitzhugh Local Historic District.

## **6.6.** Period of Significance

The period of significance is the time period in which a historic resource gained architectural, historical, or geographical importance. Often, a resource is significant beginning at its date of construction through its early use. The historic context helps to identify areas of significance that the resource may be associated with and specific time periods that coincide with those areas of significance. Features of the resource and historic materials that date from the period of significance generally contribute to the character of the resource. A historic district will also have a period of significance related to its specific area of significance. Resources constructed outside of that period of significance (either before or after) are *typically* considered non-contributing.

Old Fitzhugh Road was historically a rural area consisting of scattered subsistence farms and ranches and late nineteenth and early twentieth century homesteads. Old Fitzhugh Road served as the primary route leading north out of town until the completion of RR 12 just east of Old Fitzhugh

<sup>&</sup>lt;sup>6</sup> National Park Service, National Register Bulletin #15: How to Apply the National Register Criteria for Evaluation.



Road ca. 1970. At that time, several of the buildings were re-oriented towards the new roadway alignment, and most of the northbound traffic was rerouted onto RR 12. The completion of RR 12, combined with the rapid growth of the community in the last decades of the twentieth century, signaled a shift in the area from rural and largely agricultural to a more suburban and developed region. As a result, the recommended period of significance begins in 1881, the construction date of the oldest known resource within the district (Resource 37A), to 1970, when RR 12 was completed.

# 6.7. Seven Aspects of Integrity

In addition to having an area and period of significance, a historic property eligible for designation in the National Register of Historic Places must also retain integrity. Integrity is the retention of a substantial number of historic features and materials from the period of significance that give a resource "the ability [to] convey its significance.".<sup>7</sup> Key character-defining features and the majority of the resource's structural, material, and contextual history should remain intact.

NPS identifies seven aspects of integrity:

- Location
- Design
- Setting
- Materials
- Workmanship
- Feeling
- Association

Historic resources must retain high degrees of integrity in all or most of the seven aspects. Specific aspects of integrity may be more important depending on the area of significance. For example, if a building is significant for its architecture, then a high level of integrity of design, materials, and workmanship is important.

## 6.8. National Register Historic Districts

Historic districts are areas with concentrations of historic resources that share a common area or areas of significance, period of significance, and that include a substantial number of resources that retain sufficient integrity to convey the identified area or areas and period of significance. Typically, properties in a district may be either contributing or non-contributing to the area and period of significance. However, in order to remain consistent with previous survey efforts, Post Oak utilized the National Register criteria to assign High, Medium, or Low preservation priority ratings rather than assigning contributing or non-contributing status to resources within the Old Fitzhugh Road historic district.

<sup>&</sup>lt;sup>7</sup> National Park Service, National Register Bulletin #15: How to Apply the National Register Criteria for Evaluation.



## 6.8.1. Contributing

Contributing resources to a historic district were constructed during the historic-age period, still convey their association with the area(s) and period of significance associated with the district, and retain sufficient historic integrity to convey their significance.

### 6.8.2. Non-Contributing

Non-contributing resources are either not historic-age, do not have associations with the area(s) or period of significance, or have been substantially modified outside of the period of significance.

## 6.9. Old Fitzhugh Road Preservation Priority Rating

Although Post Oak utilized National Register criteria to evaluate historic-age resources within the Old Fitzhugh Road local historic district, the preliminary evaluation indicated that the district no longer retains a high enough concentration of historically significant resources that would qualify it for listing on the NRHP as an historic district. Thus, per a virtual meeting with City of Dripping Springs staff on February 15, 2024, Post Oak assigned preservation priority ratings to resources within the district based on their potential significance under NRHP Criterion A, B, and C to remain consistent with previous survey efforts.

Resources assigned high preservation priorities would likely be contributing resources in an NRHPeligible historic district. Resources assigned medium priority ratings *may* be considered contributing, while resources assigned low priority ratings would be considered non-contributing resources to an NRHP-eligible historic district.

#### 6.9.1. High Preservation Priority

Resources that were assigned a high preservation priority rating are those constructed or moved during the period of significance (1881-1970) and that:

- Contribute significantly to local history or broader historical patterns; OR,
- Had an association with longstanding residents of the area that likely made significant contributions to the community; OR,
- Are architecturally distinct or are a rare example of a specific building form, architectural style, or plan-type; OR,
- Are a good representative example of a common local building form, architectural style, or plan-type; AND,
- Retain good to excellent historic integrity, including historic materials, character-defining features, and physical context of the resource and/or landscape.

#### 6.9.2. Medium Preservation Priority

Resources that were assigned a medium preservation priority rating are those constructed or moved during the period of significance (1881-1970) and that:

- Contribute significantly to local history or broader historical patterns; OR,
- Had an association with longstanding residents of the area that likely made significant contributions to the community; OR,



- Are architecturally distinct or are a rare example of a specific building form, architectural style, or plan-type; OR,
- Are a good representative example of a common local building form, architectural style, or plan-type; AND,
- Retain only fair historic integrity due to moderate alterations or deterioration of the resource and/or landscape.

# 6.9.3. Low Preservation Priority

Resources that were assigned a low preservation priority rating were either constructed outside the period of significance (1881-1970), or were those constructed during the period of significance and that:

- Retain little to no historic integrity due to significant alterations or deterioration of the resource and/or landscape; OR,
- Were moved to their current location outside the period of significance; OR,
- Were demolished.



# 7. Historic Context

The Old Fitzhugh Road local historic district was first developed in the late nineteenth century by Anglo and European settlers. The area historically consisted of scattered homes and small-scale subsistence farms and ranches. As transportation networks improved in the early decades of the twentieth century, numerous new residences were constructed along the roadway, many of which utilized local construction materials such as lumber and native limestone. A majority of these early homes were humble bungalows, some with modest Craftsman style details. In the mid-century, homes in the district incorporated more modern materials and forms typical of the post-war era, including Minimal Traditional and Ranch styles. In the late twentieth and early twenty-first century, as Dripping Springs experienced exponential growth, several buildings within the district were demolished, and modern infill was constructed on newly subdivided or vacant lots.

# 7.1. History of Dripping Springs, Texas and Old Fitzhugh Road

The locally designated Old Fitzhugh Road Historic District is located within the Phillip A. Smith League, issued to Phillip A. Smith by Certificate No. 56 in 1838. George W. Glasscock was later named assignee of the survey.<sup>8</sup> The property changed hands numerous times until 1872, when a portion of the property belonging to Mr. Burrell J. Marshall became the property of his widow and her new husband W.T. Chapman. Chapman platted a townsite in 1881, with additional lots platted and sold off in subsequent years. Lots at the southeast end of the district were originally part of the John Short Block (also called Fourth Addition). The land located along the east side of Old Fitzhugh was deeded to W.H. Robbins in 1893, and to R.E. Spaw in 1904. That year, Spaw sold most of the acreage to his brother-in-law E.P. Shelton.<sup>9</sup> On the west side of Old Fitzhugh, the land was deeded to W.H. Robbins in 1893, and the land subsequently passed through several hands over the following decades and was eventually purchased by Pete L. Turner in 1920.<sup>10</sup>

# 7.1.1. Early Settlement History

The City of Dripping Springs is in north-central Hays County, Texas, approximately 20 miles west of the capitol city of Austin. The area was historically occupied by numerous Native American tribes, including the Comanche and Tonkawa, who took advantage of the region's abundant natural resources and protected the area against Anglo and European settlement through the early nineteenth century. However, following the annexation of Texas to the U.S. in the 1840s, numerous new settlers flooded into Texas, and by 1850 several families had established small subsistence homesteads along the Little Barton and Onion Creeks near present-day Dripping Springs. Most early settlers to the area came from neighboring southern states, and brought with them plantation agricultural practices, including the use of stolen/enslaved labor. Initial homesteads were simple log dwellings, often constructed by enslaved laborers.<sup>11</sup>



<sup>&</sup>lt;sup>8</sup> Waits, *The Complete History of Dripping Springs*, 189.

<sup>&</sup>lt;sup>9</sup> Waits, *The Complete History of Dripping Springs*, 219.

<sup>&</sup>lt;sup>10</sup> Waits, *The Complete History of Dripping Springs*, 221.

<sup>&</sup>lt;sup>11</sup> Greene, "Dripping Springs, TX;" Terri Myers *Dripping Springs Downtown Historic District National Register Nomination – Reference ID 13000504,* accessed January 22, 2024, https://atlas.thc.texas.gov/NR/pdfs/13000504/13000504.pdf, 27.

Early transportation to the region consisted of crude horse and foot trails, and early settlers likely arrived in Dripping Springs via the Austin to Fredericksburg Road, which had been established to get supplies to Fort Scott (near present-day Fredericksburg) and roughly followed present-day US 290 and Mercer Street.<sup>12</sup> In the 1850s, several settlers collaborated to complete a new north-south roadway that would connect Dripping Springs to Cannonville and the Hays/Comal County line (roughly present-day FM 1826 and CR 150).

Due to the rocky, uneven terrain characteristic of the Central Texas Hill country, early settlers did not initially form the townsite in a common linear grid, but rather adapted to the local environment, establishing homes, farms, and businesses that conformed to the rocky outcroppings, creeks, and streams that traversed the region.<sup>13</sup> In 1857 the first post office opened, and the small community was officially named Dripping Springs.<sup>14</sup>

In the 1860s, most residents living in Dripping Springs were engaged in agriculture, with corn and beans the primary crops. However, the hard soil made large-scale farming difficult, and livestock raising proved a more successful endeavor. Prior to the U.S. Civil War, the small community built several local mills, and the native Cypress trees provided a good source of lumber for local construction and sale.<sup>15</sup> Following the Civil War, enslaved African Americans who had been held in bondage were finally free to pursue lives and opportunities elsewhere. Thus, a majority left the rural community to find work in urban areas, or in the numerous newly established freedom colonies across Texas, including the Peyton Colony between Henly and Blanco roughly 14 miles southwest of Dripping Springs..<sup>16</sup> In the 1860s, a new road was completed connecting Dripping Springs to San Marcos, and in the 1880s, changes were made to the Austin-Fredericksburg Road. At that time, a round trip to Austin from Dripping Springs would take the average traveler at least three days..<sup>17</sup>

In the late 1860s through 1870s, development in Dripping Springs slowly increased, with new businesses constructed along Mercer Street. Like many hill country communities, particularly those not serviced by a railroad, local materials such as native limestone and Cypress lumber were popular construction materials utilized on many buildings in the area..<sup>18</sup> As the community became more established, occupations of residents diversified beyond agriculture, including merchants, carpenters, builders, and masons..<sup>19</sup> In 1881, the townsite was officially platted by W.T. Chapman, and the Austin-Fredericksburg Road (roughly present-day Mercer Street) was the main commercial core of the community. That year the first school opened, Dripping Springs Academy, and Chapman constructed a two-story boarding house across Fitzhugh Road to house students (Resource 37A)..<sup>20</sup>



<sup>&</sup>lt;sup>12</sup> Waits, *The Complete History of Dripping Springs*, 147.

<sup>&</sup>lt;sup>13</sup> Myers, *Dripping Springs Downtown Historic District National Register Nomination*, 10.

<sup>&</sup>lt;sup>14</sup> Greene, "Dripping Springs, TX."

<sup>&</sup>lt;sup>15</sup> Myers, Dripping Springs Downtown Historic District National Register Nomination, 29.

<sup>&</sup>lt;sup>16</sup> Around Dripping Springs, 46; For more information on Freedom Colonies in Texas, see the *Freedom Colonies Atlas* at https://www.thetexasfreedomcoloniesproject.com/atlas.

<sup>&</sup>lt;sup>17</sup> Waits, *The Complete History of Dripping Springs*, 148-149

<sup>&</sup>lt;sup>18</sup> Myers, Dripping Springs Downtown Historic District National Register Nomination, 11.

<sup>&</sup>lt;sup>19</sup> Myers, Dripping Springs Downtown Historic District National Register Nomination, 30.

<sup>&</sup>lt;sup>20</sup> Waits, *The Complete History of Dripping Springs*, 114

By 1884 the town boasted several businesses, a steam gristmill, cotton gin, and 130 residents..<sup>21</sup> That year, I.C.P. McLendon purchased a portion of Block 6 in the 2<sup>nd</sup> Addition and likely constructed a small, one-story residence soon after (Resource 36A)..<sup>22</sup> In the 1880s a railroad was established traveling to Oatmansville (present-day Oak Hill in Austin), and thus the nearest rail connection to Dripping Springs was a distance of over 10 miles.

## 7.1.2. Turn of the Century Dripping Springs/Old Fitzhugh Road

By the turn of the century, downtown Dripping Springs along Mercer Street consisted of several mercantile stores, a blacksmith, a cotton gin, a dentist, a drug store, and doctor's office (Dr. Pound).<sup>23</sup> In 1900, a second doctor moved to the area, Edgar Poe Shelton..<sup>24</sup> Around that time, an informal roadway was established that traveled through the Academy property north to the houses and lots along present-day Old Fitzhugh Road, eventually leading to the small community of Fitzhugh northeast of Dripping Springs for which the road was named. The roadway changed course over the years to accommodate new properties and destinations, and was alternately called Eve Street, Shingle Hill Road, Fitzhugh Road, Post Office Road, and now Old Fitzhugh Road.<sup>25</sup>

In 1902, Isaac Vanzandt "I.V." and Katie Davis purchased a lot of land just north of the Academy building from W.H. Robbins, including a five-room home built in the 1890s. I.V. was a rancher and his wife Katie worked as a teacher.<sup>26</sup> Across the street lived the Sheltons, and the children were known to play in the U-shaped yard in front of the Davis home. Because transportation methods were crude, the Davis family made two trips a year to Austin for supplies.<sup>27</sup> In 1916 the Davis family expanded their home and several of the Davis boys constructed a two-room addition on the east side of the house (Resource 33B).<sup>28</sup> Two years later, Robert E. "Bob" Spaw purchased 5.38 acres of land along the east side of Old Fitzhugh Road. That year, Spaw sold the land to his brother-in-law Dr. Shelton, who also owned Block 7 to the south of this property.<sup>29</sup> Shelton moved into the 1881 home on Old Fitzhugh Road built by J.A. Smith (no longer extant). Shelton subsequently subdivided his larger landholdings, selling smaller lots to Dripping Springs families.

In the early twentieth century, Bob Spaw founded the Dripping Springs Telephone Company and established lines that connected Dripping Springs to Austin, Driftwood and Henly. The switchboard was first located in the McCuistion drug store. The line was later extended to Blanco, San Marcos, and Wimberley. Around 1908 William Sampson "Samp" McClendon took charge of the company, and sources claim the switchboard was kept at the home of his parents, Isaac C.P. and Sallie McClendon, around 1910 (Resource 36A). Soon after, Samp McLendon bought property on Old Fitzhugh Road and built a house in 1912. The front room of the house was a unique angled shape designed to house the telephone switchboard (Resource 31A). In 1918 McClendon sold the house



<sup>&</sup>lt;sup>21</sup> Greene, "Dripping Springs, TX."

<sup>&</sup>lt;sup>22</sup> Waits, *The Complete History of Dripping Springs, 115.* 

<sup>&</sup>lt;sup>23</sup> Myers, Dripping Springs Downtown Historic District National Register Nomination, 32.

<sup>&</sup>lt;sup>24</sup> Myers, Dripping Springs Downtown Historic District National Register Nomination, 32.

<sup>&</sup>lt;sup>25</sup> Waits, *The Complete History of Dripping Springs*, 150.

<sup>&</sup>lt;sup>26</sup> Waits, *The Complete History of Dripping Springs*, 23.

<sup>&</sup>lt;sup>27</sup> Brademan and Layton, "The Life and History of Bradley Davis," 144

<sup>&</sup>lt;sup>28</sup> Waits, *The Complete History of Dripping Springs*, 122.

<sup>&</sup>lt;sup>29</sup> Waits, *The Complete History of Dripping Springs*, 219.

and business to Arthur Patton, although several years later he repurchased the property when Patton moved to  ${\rm Buda.}^{30}$ 

In 1912 John T. Spaw purchased a lot of land from Samp McLendon on the east side of Old Fitzhugh Road. In order to save on materials, Spaw repurposed lumber from the old Middlebrook school and church to construct his wood frame house (Resource 23A). Later, Spaw added native limestone to the exterior which he personally hauled from Creek Road.<sup>31</sup>

In the early decades of twentieth century, the town continued to be largely rural with an economy centered around agriculture, particularly livestock raising. Sheep and goats were common livestock as they required less to feed than cattle and could produce wool and mohair for sale. However, the advent of automobile was soon to increase development in the small community. A 1916 sketch map of Dripping Springs shows a concentration of residences along Old Fitzhugh Road.<sup>32</sup>

## 7.1.3. The Interwar Years

In 1920 Pete L. Turner, a farmer, purchased 171 acres north of downtown Dripping Springs from J.L. Patterson. Shortly thereafter, he constructed a small, front gable, wood frame residence on a portion of the property, where he lived until his death in 1956 (Resource 11A). Turner went on to sell off subdivided lots of his larger landholdings, and as a result numerous new homes were constructed along Old Fitzhugh Road..<sup>33</sup>

Around 1923, Samp McLendon built a small house north of his 1912 house and moved the telephone switchboard there (Resource 27A). In 1923 IIa Mae Horner and her husband Wallace moved into the house and IIa Mae took over as switchboard operator, a position she held for 37 years (until 1960).<sup>34</sup> In the mid-1920s, D.W. Crenshaw, who operated the town drug store, purchased a lot on the east side of Old Fitzhugh Road across from the Dripping Springs Academy. Crenshaw demolished an old two-story home on the property and constructed a house in the prevailing Craftsman style (Resource 38A).<sup>35</sup>

The proliferation of the automobile had a dramatic impact on development throughout Texas, and also in Dripping Springs. In 1926 the Austin-Fredericksburg Road through Dripping Springs was straightened and was eventually designated State Highway 20.<sup>36</sup>

The onset of the Great Depression, combined with a drop in the cotton market in the 1930s, had a profound impact on the economy of Texas during that time. However, rural, isolated communities like Dripping Springs who had long relied on subsistence farming, local fishing, and use of native materials for construction, fared better than many of Texas's larger communities and cities. In 1931 the Dripping Springs Chamber of Commerce was formed to boost development and economic



<sup>&</sup>lt;sup>30</sup> Waits, *The Complete History of Dripping Springs*, 53.

<sup>&</sup>lt;sup>31</sup> Waits, *The Complete History of Dripping Springs*, 119.

<sup>&</sup>lt;sup>32</sup> Roark-Foster Consulting, *Historic Resources Survey Report, Old Fitzhugh Road, City of Dripping Springs, Hays County, TX.* August 2014, 1.

<sup>&</sup>lt;sup>33</sup> Waits, *The Complete History of Dripping Springs*, 124.

<sup>&</sup>lt;sup>34</sup> Waits, *The Complete History of Dripping Springs*, 54.

<sup>&</sup>lt;sup>35</sup> Hays County Deed Record Volume 92, Page 110 and *Clear Springs, Limestone Ledges,* 451.

<sup>&</sup>lt;sup>36</sup> Waits, *The Complete History of Dripping Springs*, 32.

growth in the community.<sup>37</sup> Furthermore, federal relief programs like the Works Progress Administration (WPA) supplied much needed employment opportunities improving the nation's infrastructure, including the construction or expansion of roadways.

With the dramatic increase in automobile usage, in the late 1930s the Austin-Fredericksburg Road was widened, paved, and redesignated U.S. Highway 290.<sup>38</sup> At that time, the primary route heading north out of town was the narrow, two-lane, Old Fitzhugh Road. In the late 1930s, Johnny Spaw erected his new barber shop, the Haydons constructed their filling station and garage, and the new Allen Stephenson High School was constructed with funding from the WPA.<sup>39</sup> By 1939, Dripping Springs boasted two stores, three garages, a beauty shop, barber shop, theater, two cafes, a post office, drug store, blacksmith, and a wool and mohair warehouse.<sup>40</sup>

Dripping Springs residents continued the long tradition of reusing old building materials to construct new buildings, and when the old Dripping Springs hotel was demolished Tom Ragland took the opportunity to repurpose the lumber into his new residence along Old Fitzhugh Road (Resource 19A)..<sup>41</sup> Similarly, following the death of her husband, in 1941 Katie Davis decided to construct on a new home on the land owned north of their original homestead. Davis took down a majority of the original home, with the exception of the front two rooms (Resource 33B) and utilized the materials in the construction of her new home (Resource 33A). Davis never ended up living in the new home, subsequently rented it out, and later sold it..<sup>42</sup>

The community remained largely insular and homogenous through the interwar period, with a newspaper article in the *San Marcos Record* in 1939 noting that it was "strictly a white settlement."<sup>43</sup> However, in the subsequent decades, new families moved to the area, and Dripping Springs' demographics slowly diversified.

## 7.1.4. Post-War Dripping Springs

Like most places in the U.S., the onset of World War II put a pause on most non-defense related construction, and very little appears to have been built during that time. However, in the post-war era, expansion of transportation networks, the post-war building boom, and the advent of mass-produced construction materials saw a shift in the construction of buildings in Dripping Springs, both in style and material. Between 1950 and 1970 numerous new properties were developed along Old Fitzhugh Road, many in the popular Minimal Traditional or Ranch styles.<sup>44</sup>

According to local historian Carl Waits, in the mid-1940s one of the first Hispanic families settled in Dripping Springs, the Garzas. Originally from South Texas, Sesario and Concepcion Garza had first encountered the community while working as migrant agricultural laborers, and in 1944 the family



<sup>&</sup>lt;sup>37</sup> Waits, *The Complete History of Dripping Springs*, 32.

<sup>&</sup>lt;sup>38</sup> Waits, *The Complete History of Dripping Springs*, 151.

<sup>&</sup>lt;sup>39</sup> Waits, *The Complete History of Dripping Springs*, 32.

<sup>&</sup>lt;sup>40</sup> Waits, *The Complete History of Dripping Springs*, 32.

<sup>&</sup>lt;sup>41</sup> Waits, *The Complete History of Dripping Springs*, 120.

<sup>&</sup>lt;sup>42</sup> Waits, *The Complete History of Dripping Springs*, 124.

<sup>&</sup>lt;sup>43</sup> Waits, *The Complete History of Dripping Springs*, 25. It should be noted that African American residents did reside in and around Dripping Springs, as indicated in Waits, who notes Alex McGowan who delivered mail and supplies between Austin and Dripping Springs and lived near the Travis County border, 149.

<sup>&</sup>lt;sup>44</sup> Roark, *Historic Resources Survey Report, Old Fitzhugh Road,* 4.

purchased property within the Old Fitzhugh Road area from P.L. Turner. The Garzas constructed two homes on the property and invited extended family members to live there until they were able to secure other lodging.<sup>45</sup>

The establishment of the Interstate Highway system and increased funding for expanding road networks throughout the U.S. saw new transportation development through Dripping Springs in the mid- to late-twentieth century. In the late 1950s the present alignment of US 290 was completed, running south of downtown Dripping Springs rather than along Mercer Street, and new businesses were constructed along the new alignment.<sup>46</sup> By 1954 Dripping Springs had roughly 330 residents and 13 religious and civic organizations, the Dripping Springs Independent School District was founded, and a new school was completed.<sup>47</sup> Around that time, poultry raising became a popular local agricultural pursuit, and area residents raised turkey to sell at market.<sup>48</sup> In town, new businesses opened, including the James Lupkin Insulation Company, the Glosson Grocery, J.W. Wilson and Appliance, Dripping Springs Lumber Company, and numerous new gas and service stations along the new US 290 alignment. As expanded auto travel brought more travelers through the community, several modern strip shopping complexes were also constructed along US 290.<sup>49</sup>

Transportation improvements in the mid-century also created a new method for continuing the community's long honored tradition of re-using construction materials and the wholesale moving of houses. As transportation methods improved, the ability to move entire houses allowed area residents to establish homes quickly and affordably on vacant lots along Old Fitzhugh Road, and several repurposed dwellings were relocated to the area in the 1950s and 1960s, some traveling from as far away as Austin (Resources 9, 14 and 16A). Although this was most prevalent in the postwar era, this tradition has continued through recent decades, as is the case for Resource 6.

Around 1970, Ranch Road (RR) 12 was extended north from US 290, becoming the primary northsouth route through Dripping Springs and bypassing Old Fitzhugh Road. Many of the larger lots on the east side of the district were truncated by the new roadway, and new commercial and residential properties were constructed to take advantage of the auto traffic along RR 12 (Resource 8B). Properties along the west side appear to have maintained their more agricultural characteristics, as they were not hemmed in by the new roadway.

## 7.1.5. Modern Dripping Springs

In 1981 Dripping Springs officially incorporated, and by the mid-1980s reportedly had 20 businesses and 600 residents. <sup>50</sup> The community faced some uncertainty during an economic downturn in the mid-1980s, however began to recover by the subsequent decade.



<sup>&</sup>lt;sup>45</sup> Waits, *The Complete History of Dripping Springs*, 25.

<sup>&</sup>lt;sup>46</sup> Waits, *The Complete History of Dripping Springs*, 151.

<sup>&</sup>lt;sup>47</sup> "Houses Tell Town's History," *Austin American Statesmen,* March 10, 1954, p13.

<sup>&</sup>lt;sup>48</sup> L.W Freeman, *Around Drippings Springs (*Arcadia Publishing, 2011), 84.

<sup>&</sup>lt;sup>49</sup> Waits, *The Complete History of Dripping Springs*, 92-93.

<sup>&</sup>lt;sup>50</sup> Greene, "Dripping Springs, TX."

In 2000, the population within incorporated Dripping Springs had reportedly reached 1,548.<sup>51</sup> In the twenty-first century, patterns of prolific growth in Austin and the surrounding areas resulted in exponential growth in Dripping Springs, with a population estimated at 7,057 within city limits in 2022, although roughly 40,000 residents were reported in the city's extra-territorial jurisdiction..<sup>52</sup> In 2022 the demographics of the community were 82 percent White, 1.1 percent Black or African American, 4.7 percent Asian, 10 percent Hispanic or Latino, and 5 percent two or more races..<sup>53</sup>



<sup>&</sup>lt;sup>51</sup> Texas State Library and Archive Commission, "2000 Census: Population of Texas Cities," accessed March 1, 2024, https://www.tsl.texas.gov/ref/abouttx/popcity2000.html.

<sup>&</sup>lt;sup>52</sup> Connor Board, "It's a great community still': Booming growth in Dripping Springs causes both excitement and challenges," accessed February 28, 2024, https://www.kvue.com/article/money/economy/boomtown-2040/booming-growth-dripping-springs-excitement-challenges/269-e3fbb319-21fa-4f18-9745-6951c89ab08c.

<sup>&</sup>lt;sup>53</sup> U.S. Census Bureau, "Quick Facts Dripping Springs,) accessed January 29, 2024,

https://www.census.gov/quickfacts/fact/table/drippingsprings/PST045222?

# 8. Survey Results

The 2024 Old Fitzhugh Road survey consisted of assessing 40 parcels and a total of 82 resources within the designated survey boundary and documenting historic-age resources, vacant lots, and modern infill (see Maps in **Appendix A**, Historic Resources Inventory Table in **Appendix B**, general project area photographs in **Appendix** C, and Historic Resource Inventory Forms in **Appendix D**). The survey area contains a total of 76 extant resources and 6 vacant lots. Post Oak created survey forms for parcels with extant resources, however; no survey forms were created for vacant lots, although they are included on the inventory table. Extant resources include primary buildings, which mainly consist of single-family dwellings, as well as ancillary buildings and structures, which mainly consist of garages, carports, and sheds. For the purposes of this survey, "historic-age" refers to any building or structure constructed in or before 1970. Site features such as rock walls, fencing, wells, etc. were noted on Historic Resource Inventory Forms but were not individually assessed. No historic-age street elements, such as lighting or signage, were observed or documented as part of this survey.

# 8.1. Age of Resources

The survey area contains a total of 76 extant resources. Construction dates of extant resources in the district range from 1881 (Resource 37A) to c. 2016 (Resources 37B-C). Just over half (40 resources, 53% of total resources) were constructed or moved to the district before 1970. Under half (30 resources) were constructed after 1970, while one historic-age building dating to 1907 was moved to the district after 1970 (Resource 6), for a total of 31 resources and 41% of total resources constructed or moved to the district after 1970. Ancillary structures comprise the majority of resources constructed or moved to the district after 1970 (19 out of 31 resources, 61% of total post-1970 resources). Construction dates for five resources (7% of total resources) were unable to be confirmed.



TABLE 1. AGE OF RESOURCES.54							
AGE	NUMBER OF RESOURCES	PERCENTAGE OF RESOURCES					
Late 19 <sup>th</sup> – Early 20 <sup>th</sup> Centuries (1881-1918)	7	9%					
Interwar Years (1919-1941)	16	21%					
WWII (1942-1945)	3	4%					
Post-War & Mid-20 <sup>th</sup> -Century (1946-1970)	14	18%					
Modern (1971-current)	31	41%					
Unknown	5	7%					
TOTAL	76	100%					

## 8.2. Architectural Styles and Forms of Resources

Architectural styles of extant historic-age resources include National Folk (ex. Resources 23A and 36A), Folk Victorian (Resource 31A), Vernacular Craftsman (ex. Resources 7A and 11A) and Stylized Craftsman (Resources 14 and 33A), Minimal Traditional (ex. Resources 9 and 12), and Ranch (ex. Resources 1 and 5A). Regardless of style, a majority of extant historic-age resources are 1-story, or at most a very low 1½-story, with low-pitched roofs and simple massing. Most historic-age resources have roofs covered with corrugated or standing-seam metal. Many historic-age resources utilize native limestone either as a main cladding material (such as Resources 22A, 23A, and 27A) or as decorative features such as chimneys, accent walls, water tables, and foundations (as on Resources 5A, 10, 12, 15, 28). Most historic-age resources are also relatively plain with modest or no decorative detailing. Resource 14, which stands out as one of the most stylized buildings in the district, was relocated to the district c. 1970, likely from Austin.

Non-historic-age resources deviate significantly from the historic-age building styles and types in the district. Resource 18A-D, constructed in 2011, consists of four densely grouped multi-family buildings, a contrast to the historically spread-out single-family dwellings in the district. They are New Traditional–Craftsman in style and are 2 stories with complex roof shapes and multiple decorative cladding types, in contrast with the simple forms and materials of historic-age buildings in the district. Resource 34A, constructed c. 1999, is relatively modest with little detail, which is



<sup>&</sup>lt;sup>54</sup> Moved buildings were categorized into time periods based on the date they were moved.

more in keeping with the historic-age resources in the district, but it is 2 stories tall with a steeply pitched roof, in contrast with the historic-age buildings in the district, which are mainly 1- to 1½-stories with low-pitched roofs. Resource 37A, the only historic-age 2-story building in the district, was heavily altered c. 2016. It loosely follows the 2-story cross-gable massing of the original historic resource, but its use of cladding and window openings/windows emphasizes its verticality, whereas the historic design of the resource placed more emphasis on its horizontal lines. Resource 37C, constructed c. 2016, has complex massing with 2-story towers, in contrast with the simple forms and 1- to 1½-story massing of most historic-age buildings in the district.

## 8.3. Current Use of Resources

The survey area currently contains 21 single-family residences, 12 former single-family residences that have been converted to commercial use, one non-historic telecommunications building (Resource 25), one modern multi-family development (Resources 18A-D), one modern commercial development (Resources 37A-C), and five vacant lots (Resources 3, 4, 13, 29, and 30).

### 8.4. Condition of Resources as of 2024

Many historic-age resources in the district have experienced modifications and changes over time. The most common alterations noted include replacement of original doors and windows, alterations to porches including replacement materials and enclosures, the installation of non-historic siding materials, replacement roofing materials, and rear or side additions. Some of these modifications are typical of ongoing maintenance and have not resulted in a total loss of integrity to historic-age buildings. The most significant alterations affecting the integrity of historic-age resources occur on former single-family residences that have been converted to commercial use (such as Resources 2A, 19A, and 20), and on the former 1881 boarding house (Resource 37A).

### 8.5. Landscape

Aside from the historic buildings and structures themselves, the historic rural landscape is a major character-defining feature of the Old Fitzhugh Road local historic district. Key characteristics of the Old Fitzhugh Road landscape, including those identified in the 2014 Roark survey, are:

- Meandering alignment of the road itself
- Mature oak trees lining and overhanging the road
- Informal yards with mature oak trees and native plants
- Informal and irregular setback of buildings from the street frontage
- Low density of buildings
- Use of native limestone for landscaping borders, fencing, retaining walls, and wells
- Lack of curbs, gutters, sidewalks, and paved driveways

Increased commercial use has led to the construction of multiple access drives and parking lots throughout the district (such as those associated with Resources 2A, 8B, 10, 14, 15, 17A-C, 22B, and 37A-C). Most of these drives and lots are covered with gravel rather than paved, but many cover a considerable amount of the associated parcels, which were historically informal green space covered with trees and native plants. This has begun to alter the landscape and negatively impact the integrity of setting, feeling, and association of a historic rural residential and agricultural landscape.



Per conversations with the City of Dripping Springs, Post Oak also evaluated the district based on National Park Service Criteria for a Rural Historic Landscape. For more information, see Section **9.2.1**.

### 8.6. Summary of High, Medium, and Low Preservation Priority Resources

The survey area contains a total of 82 resources, including 76 extant resources and 6 vacant lots. Adapting the National Register of Historic Places Criteria for Eligibility, which are considered the standard for evaluating historic resources, Post Oak categorized each resource as a High, Medium, or Low Preservation Priority in order to remain consistent with previous survey efforts.

TABLE 2. HIGH, MEDIUM, AND LOW PRESERVATION PRIORITY RESOURCES							
PRIORITY TYPE	NUMBER OF RESOURCES	PERCENTAGE OF RESOURCES					
High	33	40%					
Medium	8	10%					
Low	41	50%					
TOTAL	82	100%					

## 8.7. Threats to the Old Fitzhugh Road Local Historic District

The largest threat to the integrity of the Old Fitzhugh Road district is development pressure as Dripping Springs continues to grow. The proximity of Old Fitzhugh Road to a primary thoroughfare through town and directly adjacent to the historic commercial core makes it a logical area for development and expansion. However, insensitive alterations to historic residential dwellings converted to commercial use, insensitive infill, and insensitive changes to the landscape have already begun to impact the integrity and character of the Old Fitzhugh Road district. Further development and changes should be made thoughtfully to preserve the rural residential and agricultural character of the district.

Increased commercial activity has also necessitated infrastructure improvements along Old Fitzhugh Road, including drainage, pedestrian experience, and vehicular access. Changes made to the streetscape to meet these needs should be made sympathetically to preserve the informal, rural character of the roadway. Furthermore, infrastructure improvements should take into consideration the location of heritage trees, which are a character defining feature of the area and an irreplaceable resource.



# 9. National Register of Historic Places Evaluations

### 9.1. Potential Individually Eligible Resources

During inventory and evaluation of resources within the Old Fitzhugh Road local historic district, Post Oak identified two properties that may have the potential to be individually eligible for listing on the NRHP, Resources 27A and 31A. Both resources were purpose-built in the early twentieth century to house the community's telephone switchboard, which provided connectivity from the rural, isolated community to adjacent Central Texas cities and towns. Both resources have been recently restored or rehabilitated and retain good overall historic integrity.

### 9.2 NRHP Historic District Evaluation

As previously noted, during preliminary review of the inventoried resources, Post Oak determined that the district, as a whole, did not retain sufficient historic integrity or a concentration of historically significant resources to be eligible for listing on the National Register as an historic district.

### 9.2.1 Rural Historic Landscape

Due to the historically rural nature of the survey area, Post Oak evaluated a potential rural historic landscape within the Old Fitzhugh Road historic district boundaries. The period of significance for the potential rural historic landscape associated with farming and ranching extends from ca. 1855, when settlement, farming, and ranching began in the area, to 1970, when RR 12 was completed and altered the area's land use pattern. The following evaluation of a rural historic landscape follows the three-step process outlined in the NPS Bulletin's *Guidelines for Evaluating and Documenting Rural Historic Landscapes*, which begins with an overview of the 11 landscape characteristics. This evaluation considers the survey area and adjacent area as a whole.

#### Processes

Land Use and Activities: Land use and activities refer to the human activities that left an imprint on the landscape. Small scale subsistence farming and ranching was the first agricultural pursuit in the area, as the region's rocky soil made large-scale farming endeavors untenable. As a result, ranching was more common in the survey area, and smaller livestock like sheep, goats, and poultry dominated. Activities associated with ranching that are visible around the project area include some remnant grazing areas for livestock, particularly along the west side of Old Fitzhugh Road and concentrated at the southern end of the district near Mercer Street. Review of historic and current aerial photographs suggests that some native woodlands or scrublands were likely cleared for livestock grazing, and the wood was used in building construction or sold. Some extant agricultural outbuildings remain on some of the larger lots within the district, although many historic-age outbuildings have been demolished. Furthermore, water for residents and livestock was procured through hand dug wells, many lined with native limestone, some of which are still extant within the survey area.

As noted in the historic context, the survey area remained largely rural with unimproved roads until the early twentieth century. Prior to that time, road networks through the study area were fluid and appear to have shifted continuously to accommodate new residences and farmsteads. However, with the subdivision of larger lots in the northern portion of the study area in the early twentieth



century, the current alignment of Old Fitzhugh Road became more static. Research conducted as part of this effort did not reveal when Old Fitzhugh Road was paved, although it remains a narrow two-lane road with minimal shoulders consisting of gravel.

The exponential growth of the larger Dripping Springs community in the late twentieth and early twenty-first centuries has seen an influx of modern commercial and residential infill, and the demolition or extensive alteration of some historic-age buildings within the district.

Patterns of Spatial Organization: This characteristic pertains to the interrelation among physical components, prominent landforms, and natural elements. The NPS bulletin states, "The organization of the properties is reflected in the road systems, distance between the ranches, the proximity to water, and orientation of structures to sun and wind."<sup>55</sup> In the project area, the spatial organization of the properties was historically rural, with small to medium sized farms and ranches oriented towards Old Fitzhugh Road. The earliest building clusters were located on the southern end of the survey area near the commercial core on Mercer Street. In the early twentieth century, larger lots on the northern end of the district were subdivided and sold off, and numerous residences, primarily small bungalows, were constructed during that time. Following transportation improvements in the mid-century, the study area experienced another period of development, with small Minimal Traditional and some larger Ranch style homes being completed, several of which appear to have been moved to the area from elsewhere.

Throughout the project area, the terrain consists primarily of rangeland for livestock with scattered woodlands or scrublands. The spatial organization on agricultural properties mainly consists of domestic work zones (essentially acting as the operational hub of the property), adjacent agricultural work zones with buildings and structures supporting the day-to-day operations, and fields and pastures.

Some of the agricultural properties no longer have residences and ancillary buildings that constituted the domestic work zone. As land use in the project area changed in the mid-century, and goods became more readily available, subsistence farming became less commonplace. Subsequently, many of the domestic or agricultural outbuildings that historically supported farming or ranching endeavors are no longer extant.

<u>Response to the Natural Environment</u>: This characteristic refers to how natural features, such as topography, waterways, woodlands, or grasslands influenced the location and organization of the rural community. As noted in the historic context, the region consists of rocky dry soil that prohibited large-scale crop cultivation. The region's hilly topography also required early settlers to choose relatively flat locations for building structures, as mechanized equipment for rock removal was not available. Finally, the lack of any prominent waterways directly adjacent to the district required that residents construct hand-dug wells to access water for their families and livestock. Early settlement was largely concentrated at the south end of the district near the commercial center along Mercer Street, and lack of substantial transportation networks required that settlers utilize native materials in their construction. Thus, through the early twentieth century, much of the native tree stock was cleared for use in building construction and to make way for livestock grazing,

<sup>&</sup>lt;sup>55</sup> National Park Service, *National Register Bulletin: Guidelines for Evaluating and Documenting Rural Historic Landscapes*, 4.



although native trees, including Live Oak, were retained near residences to provide much needed shade. Furthermore, local limestone was dug or hauled and provided hardy material for fences, wells, and other purposes. Eventually, as transportation networks improved and materials became more readily available, buildings and structures were concentrated along Old Fitzhugh Road, although the region's hilly terrain is still evident on several of the properties within the district on sloping or elevated lots (Resources 6, 8A, 16A).

<u>Cultural Traditions</u>: Cultural traditions affect the ways that the land is used, which can affect the crops that are grown or the livestock that is raised. The early settlers of the region participated in small-scale subsistence ranching and some farming. Because cattle were difficult and expensive to maintain, smaller farm animals like goats, sheep, and poultry were the most commonly raised livestock in the survey area. However, there are no visible land use practices, methods of transportation, construction methods, use of plants, or evidence of craftsmanship that is known to have been influenced by a particular cultural group or tradition in the area.

#### Components

<u>Circulation Networks:</u> These networks constitute the infrastructure for transporting people, goods, and raw materials. There are two main types of circulation networks in the project vicinity – the primary transportation corridor (Old Fitzhugh Road), and internal road systems within properties. As identified in the historic context, Dripping Springs remained primarily rural with an unimproved road system until the early twentieth century. At that time, the Austin-Fredericksburg Road (present US 290) through Dripping Springs was expanded and rerouted south of the commercial core of Dripping Springs, and Old Fitzhugh Road was formalized roughly following its present-day alignment. In the mid-century, US 290 was widened and designated a highway, and the expanded transportation network allowed better transportation of goods and services to markets, and new construction materials were introduced to local building construction. Around 1970, RR 12 was completed east of the district, becoming the primary north-south roadway from Dripping Springs and rerouting through traffic off Old Fitzhugh Road. As a result, several properties on the east side of the district feature dwellings or commercial properties oriented towards RR 12 rather than Old Fitzhugh Road.

The second type of circulation networks are internal networks on properties and typically consist of dirt and gravel roads. They are generally focused around the domestic work zone and connect to the agricultural work zones and fields and pastures. Historic and current aerial photographs indicate that as primary road networks to the region improved in the mid-century, and truck farming enabled the easy movement of fresh produce and meats into the community, the need for subsistence farming and ranching in the community waned. Nonetheless, the 1962 historic aerial indicates that many of the properties within the district still had cleared areas at the rear of their properties for livestock raising or small-scale crop cultivation, while primary residences and domestic structures were concentrated adjacent to Old Fitzhugh Road. Few internal roadway networks appear on either the 1953 or 1962 historic aerials, except for one large lot located near present-day Resource 17A. The property was partially subsumed by RR 12 in the 1970s, and the land between RR 12 and Old Fitzhugh Road was subsequently subdivided and redeveloped.

<u>Boundary Demarcations:</u> Boundary demarcations delineate ownership and land usage areas. Based on the NPS bulletin, common features that marked historic boundaries include tree lines, fences, walls, hedges, drainage ditches, roadways, creeks, and rivers. Research suggests the properties within the survey area were subdivided numerous times since the late nineteenth century, and lot lines have not been consistent over time. Lack of historic photographs of the area make it difficult to discern what late nineteenth and early twentieth century boundary demarcations may have consisted of, although historic aerials from the 1950s and 1960s do indicate the presence of some planted trees and vegetation along lot lines. Currently lot lines and property boundaries are generally demarcated through wood or metal fences, although some remnants of historic boundary demarcations, including stone entrance gates and pathways (Resources 11 and 32) remain.

The completion of RR 12 in the early 1970s on the east side of the district altered many of the property demarcations along the east side of Old Fitzhugh Road at that time, and many properties were truncated and subsequently subdivided.

Vegetation Related to Land Use: The variation in vegetation over time can be indicative of past land uses and changes to land use over time. The dominant land use in the area was historically primarily residential with small-scale subsistence ranching and farming, although in recent decades the rapid population growth and expansion of the community of Dripping Springs as a whole has seen the introduction of commercial enterprises in the district (Resources 2A, 8B, 17A, 19A, 20A, 22B, 27A, and 37A-C) and some dense residential development (Resources 18A-D). In general, vegetation changes visible on aerial photography include the early clearing of grasslands and woodlands to create pastures for livestock grazing and small-scale crop cultivation, which were still evident on the 1950s and 1960s historic aerials. However, recent aerial photographs indicate that many of the formerly cleared areas of land have been returned to woodlands and vegetative cover has increased. This reflects the shift in land use in the project area from primarily rural with small-scale subsistence farms and ranches, to a mixed-use area with residential, commercial, and multi-unit housing. Increased transportation networks in the mid-century reduced the need for subsistence farming and ranching, as foodstuffs, goods, and construction materials became readily available.

<u>Buildings, Structures, and Objects:</u> These resources cater to the human necessities for inhabiting and utilizing the land. Their function, materials, age, condition, construction methods, and placement signify the traditions, requirements, and capabilities of those who constructed them. Review of relevant historic source material, aerial photographs and maps, and field survey suggest that buildings, structures, and objects within the district vary based on distinct periods of development within the district. The earliest buildings, structures, and objects within the district consist of wood-frame structures dating to the late nineteenth and early twentieth centuries (Resources 23A, 23B, 24, 31A, 33B, and 36A and 36B) and reflect the early settlement and development phase of Dripping Springs. These buildings are modest structures and feature National Folk or Folk Victorian elements common of the era. One resource dating to that time period (Resource 6) is not original to the district and was moved to its current location ca. 2015.

The second phase of development occurred in the 1920s through the onset of World War II and following improved transportation to the region. These resources consist primarily of small bungalows, some with modest Craftsman details (Resources 7C, 11A, 11B, 38A, 38B, 19A, 21A, 21B, 22A, 24, 27A, 33A, and 33C.) Secondary structures consist of simple, wood frame sheds and garages. Several of these properties also feature hand-dug, limestone lined wells and other landscape features like stone or concrete entrance gates, pathways, or steps.



There are also several historically residential buildings within the district that date to this time period but were moved to their location during the mid-century (Resource 9, 14, and 16A). Because these properties were moved within the period of significance and are consistent with land use practices of historically small, rural, Hill Country communities, they do not automatically detract from the district's ability to convey its historical significance. Rather, they indicate a shift in land use and construction practices that is in and of itself historically significant and reflective of the needs of the community during that time.

The third phase of development occurred in the post-war era, when the nation experienced a rapid building boom and new materials and construction techniques became readily available. Buildings and structures from this era reflect nationwide trends in design and are primarily Minimal Traditional and modest Ranch style dwellings with perfunctory secondary structures including garages and sheds (Resources 1, 2A, 5A, 7A, 7B, 8B, 10, 11A, 12, 15, 28, 32A, and 40A).

Finally, the last phase of development in the district reflects the exponential growth of the Dripping Springs community in the late twentieth and early twenty-first centuries. During this time period, many of the former residential properties within the district were converted to commercial use (Resource 2A, 14, 19A, 20A, 22B, 27A) and some properties were redeveloped with modern infill (Resources 17A-C, 18A-D, 19B, 25, 32B-D, 34A, 34B, 35, 37A-C). These alterations have largely occurred outside the identified period of significance, they interrupt the continuity of the historicage built resources, and they impact the district's ability to reflect its historical significance as a primarily rural, residential and agricultural community.

<u>Clusters:</u> Clusters are the groupings of buildings, fences, stock ponds, root cellars, and other features common to agricultural complexes that may reveal information about historical or continuing activities. Main residences in the district were historically and are currently clustered adjacent to Old Fitzhugh Road with domestic outbuildings, including garages and sheds, located primarily near the domestic work zone. Small scale features like hand-dug wells were also primarily noted in the domestic work zones near primary residences. Pastures and livestock grazing were historically concentrated to the rear of the residences with some scattered agricultural outbuildings including barns and sheds, although many are no longer extant. Historic and current aerials indicate that some former rangeland has reverted to vegetated woodland or scrubland. While some building clusters may be extant, they are intermixed with modern commercial and residential development or alterations to historic-age structures along Old Fitzhugh Road.

<u>Archeological Sites</u>: Post Oak does not have an archeologist on staff with access to the THC's Texas Archeology Study Association (TASA) to review any previously recorded archaeological sites within the survey area. However, due to the long period of settlement and agricultural activity in the area, it is likely that archeological deposits are present, and Post Oak recommends consideration of further archeological study to determine potential significance of archeological sites.

<u>Small-scale Elements</u>: These are features that may contribute to the setting of the landscape, such as pathways, historic fences or gates, and bridges or road signs, that mark the location of historic activities. The important small-scale elements in the study area include several historic masonry fences and gates, and hand-dug wells and cisterns. These small-scale features contribute to the understanding of the district's history and are important and significant reminders of district's rural, light-agricultural history.



#### **RHL Evaluation**

The subsequent stage in assessing a prospective rural historic landscape involves determining the significance of the properties. Within the agricultural context, there is no evidence to suggest that the area holds significance for its role in farming or ranching techniques, vegetation management, or livestock breeding. Thus, no significant innovations or noteworthy trends in the area were uncovered that would elevate the district's status to an important agricultural region in Dripping Springs, Hays County, or the state. Small-scale subsistence farming and ranching was commonplace throughout Central Texas, and the prevalence of modern infill within the district negatively impacts its ability to convey its historic association with early settlement activities or early to mid-twentieth century agricultural practices. Therefore, a potential rural historic landscape within or partially within the survey area is recommended not eligible under Criterion A.

While many early families who settled in Dripping Springs established homesteads within the district, most of the turn of the century properties have been drastically altered and their current conditions make it difficult to discern the early lifeways and practices of these residents. Furthermore, while many of the early to mid-twentieth century resources are associated with prominent residents of the community, their significance is best understood within the context of their business endeavors, which were largely concentrated in the Mercer Street historic district. One exception is the McLendon properties (Resources 27A, 31A, and 36A), which may have individual significance associated with the development of telecommunications to Dripping Springs. As a result, it is recommended that the district is not eligible as a potential rural historic under Criterion B.

Finally, there is no cohesive concentration of architectural or artistic elements within the rural landscape linked to farming or ranching that convey their significance as a unified collection of resources illustrating a specific method, era, or style of construction. As a result, a potential rural historic landscape is recommended not eligible under Criterion C. Post Oak did not evaluate the district under Criterion D, as this primarily pertains to below-ground archaeological resources, which would require the consultation of an archaeologist. The non-historic-age residential, light industrial, and commercial development that is present along the Old Fitzhugh Road corridor, coupled with alterations to the inventoried historic-age resources, adversely affect the area's integrity of design, workmanship, materials, setting, and feeling. Thus, Post Oak recommends that there is no NRHP-eligible rural historic landscape in the survey area.

However, despite the changes to the district over time, the district still maintains many of its character-defining features, including irregular building setbacks, large lots, heritage trees, and small building footprints. Post Oak recommends maintaining and celebrating these characteristics (for more see **Section 10**).



# **10.** Recommendations

"Preservation" doesn't—and shouldn't—mean that built environments must remain stagnant and changeless. To the contrary, preserving historic built environments necessitates adaptation and flexibility as community and individual needs shift over time. However, changes to historic built environments can be made thoughtfully to meet current needs as well as retain the character that their communities connect with and love.

## **10.1.Update Preservation Ordinances and Design Guidelines**

The existing Historic Preservation Standards and Design Guidelines for Dripping Springs Historic District and Landmark Properties were adopted in 2007, while the Dripping Springs Historic Districts Vision Statements were adopted in 2015. Due to the exponential growth of the region in subsequent decades, the area is currently facing substantial development pressure. Since it has been some time since the Design Guidelines and Vision Statements were adopted, it would be beneficial to revisit these documents to examine what is working or what might need adjustment, especially as development needs change. The documents could also be updated to make them more user-friendly.

As part of the current agreement between Post Oak and the City of Dripping Springs, Post Oak has reviewed and analyzed the current Preservation Ordinances and Design Guidelines as they relate to the Old Fitzhugh Road Local Historic District as well as the Mercer Street and Hays Street Local Historic Districts. A Historic Preservation Memo has been produced and contains further in-depth analysis and recommendations (see **Appendix E**).

## 10.2. Historic Preservation Commission Trainings

It can be beneficial for Historic Preservation Commissions to attend occasional commission trainings, especially as they gain new members or adopt new ordinances and guidelines. Lead by qualified preservation professionals, trainings educate commission members on regulatory procedures and best practices for the stewardship of historic resources.

The National Alliance of Preservation Commissions offers a training program.<sup>56</sup>, and Post Oak provides training services as well.

## 10.3. Additional Survey Opportunities

## 10.3.1. Heritage Tree Survey

Since mature trees are a major character-defining feature of the Old Fitzhugh Road district, it would be beneficial to consult with a heritage tree professional to conduct an official survey of trees in the district, particularly as the City considers major infrastructure projects in the area. Heritage trees are an invaluable resource, both to the overall setting of the area, as well as the surrounding ecosystem, and once removed cannot be replaced.



<sup>&</sup>lt;sup>56</sup> National Alliance of Preservation Commissions, Commission Assistance and Mentoring Program, https://www.napcommissions.org/camp.

#### 10.3.2. Archeological Survey

Given the settlement and land use patterns of the area, there are likely to be deposits and other archeological resources in the Old Fitzhugh Road district. At least one source notes that human remains were found and then reburied during the 1930s. If it is of interest to the community, an archeological survey could yield additional information about the history and development patterns of the district.



# **11.** Conclusion

Post Oak's 2024 survey of the locally designated Old Fitzhugh Road historic district revealed a historically rural residential and agricultural area characterized by modest single-family dwellings, the use of native building materials such as wood and limestone, low building density with irregular setbacks from the street frontage, an informal landscape with mature Live Oak trees and native plants, and the informal alignment of Old Fitzhugh Road itself. Since the construction of the Ranch Road 12 extension in 1970 and increasing development pressure in recent decades as Dripping Springs faces suburban growth and expansion, the Old Fitzhugh Road district has experienced increased commercial activity, alteration of existing historic resources, and modern infill.

Of the total number of resources within the district, Post Oak assigned a combined 50% with High or Medium Preservation Priority ratings and 50% with a Low Preservation Priority rating. Given the level of alteration within the district, Post Oak recommends that the district is not eligible for listing on the National Register as an historic district or a rural historic landscape.

However, the Old Fitzhugh Road district is still a unique and invaluable resource to the City of Dripping Springs. Post Oak recommends updating the Dripping Springs Preservation Ordinance and Design Guidelines, formal training for Historic Preservation Commission members, and conducting a heritage tree survey to strengthen the City's ability to meet community needs, guide development and growth, and preserve the distinctive historic character of the Old Fitzhugh Road district.



# 12. Resources Consulted

- Brademan Kelly and Kelley Layton. "The Life and History of Bradley Davis." Undated. Available at the Dripping Springs Library Historic Archive Files.
- Board, Connor. "It's a great community still': Booming growth in Dripping Springs causes both excitement and challenges," accessed February 28, 2024, https://www.kvue.com/article/money/economy/boomtown-2040/booming-growth-drippingsprings-excitement-challenges/269-e3fbb319-21fa-4f18-9745-6951c89ab08c.
- Freeman, L.W. Around Drippings Springs. Arcadia Publishing, 2011.
- Greene, Daniel P. "Dripping Springs, TX." *Handbook of Texas Online*. Accessed January 22, 2024. <u>https://www.tshaonline.org/handbook/entries/dripping-springs-tx</u>. Published by the Texas State Historical Association.
- Hardy Heck Moore. Historic Resources Survey of Dripping Springs, Texas. May 1988.
- Stovall, Francis, et al. *Clear Springs, Limestone Ledges: A History of San Marcos and Hays County.* Texas: Hays County Historical Commission, 1986.
- Roark-Foster Consulting. *Historic Resources Survey Report, Old Fitzhugh Road, City of Dripping Springs, Hays County, TX.* August 2014.
- Myers, Terri. Dripping Springs Downtown Historic District National Register Nomination Reference ID 13000504. Accessed January 22, 2024. https://atlas.thc.texas.gov/NR/pdfs/13000504/13000504.pdf.
- Texas State Library and Archives Commission. "2000 Census: Population of Texas Cities, Arranged in Descending Order." Accessed February 23, 2022. <u>https://www.tsl.texas.gov/ref/abouttx/popcity2000.html</u>.
- U.S. Census Bureau, "Quick Facts Dripping Springs." Accessed January 29, 2024. https://www.census.gov/quickfacts/fact/table/drippingsprings/PST045222?.
- Waits, Carl. *The Complete History of Dripping Springs Texas and the P.A. Smith Survey.* Austin: Nortex Press, 2003.

**Newspapers** 

--- "Houses Tell Town's History." Austin American Statesmen, March 10, 1954, p13.

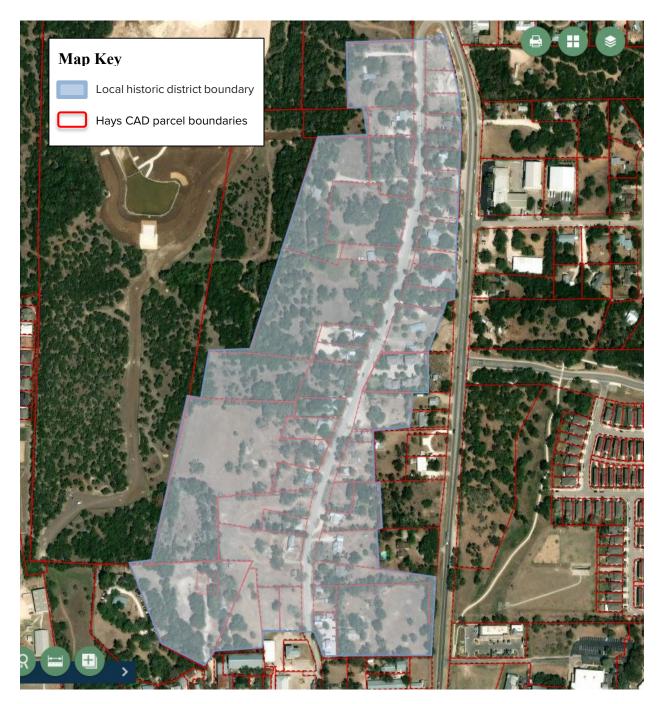
Hays County Deed Records --- Volume 92, Page 110



# 13. Appendices

# Appendix A: Maps

Map 2. Old Fitzhugh Road Historic District Survey Area on 2023 Aerial








Map 3: 1958 Aerial photograph of Old Fitzhugh Road, courtesy of USGS Earth Explorer.



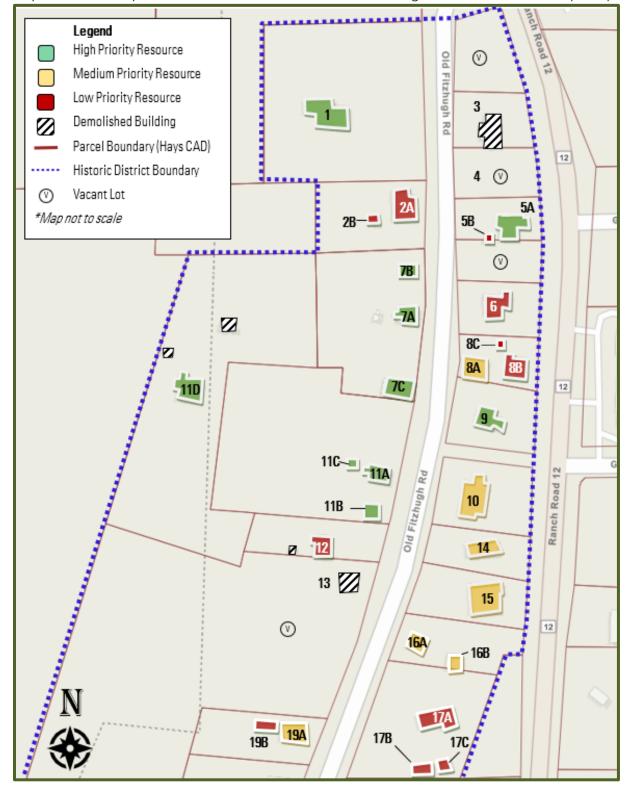


Item 3.



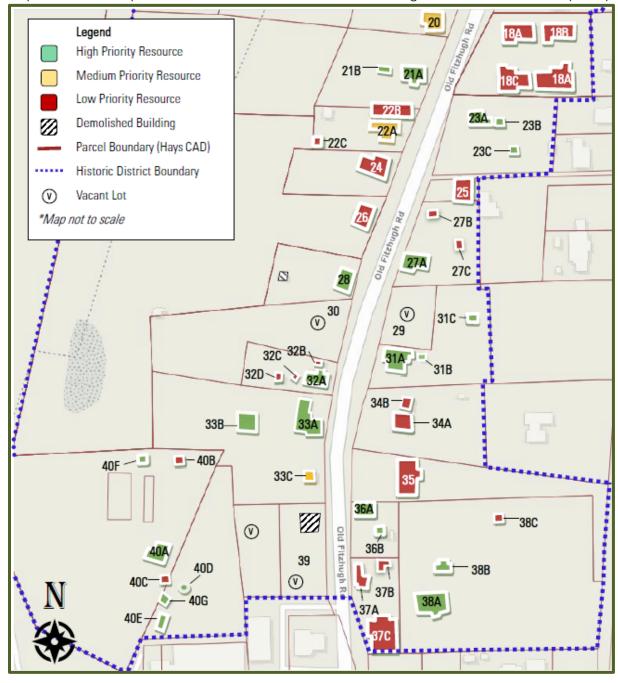
Map 4: 1962 Aerial photograph of Old Fitzhugh Road, courtesy of USGS Earth Explorer. Note realignment of US 290 south of Mercer Street.





Map 5.1 Sketch map of inventoried resources within Old Fitzhugh Road Historic District (2024)





Map 5.2 Sketch map of inventoried resources within Old Fitzhugh Road Historic District (2024)



Map 6.1 Aerial map of inventoried resources within Old Fitzhugh Road Historic District (2024)





Item 3.

Old Fitzhugh Local Historic District Resurvey 2024 – Historic Resources Survey Report 42

Map 6.2 Aerial map of inventoried resources within Old Fitzhugh Road Historic District (2024)





Map 6.3 Aerial map of inventoried resources within Old Fitzhugh Road Historic District (2024)





Map 6.4 Aerial map of inventoried resources within Old Fitzhugh Road Historic District (2024)





Map 6.5 Aerial map of inventoried resources within Old Fitzhugh Road Historic District (2024)





Appendix B: Inventory Table

HISTORIC NAME/ YEAR BUILT/ LAT LONG	HAYS CAD PARCEL ID (2024)/ HHM ID (1988)/ ROARK ID (2014)	HISTORIC USE/ CURRENT USE/ FORM OR STYLE	HISTORIC PHOTO/AERIAL (IF AVAILABLE) OR CURRENT AERIAL	2024 PHOTO (POST OAK)	HISTORIC CONTEXT NOTES*			
RESOURCE #1 - 775 OLD FITZHUGH								
Ca. 1970	RT110501	Domestic/			Unnamed source in DS library files			

Ca. 1970	RTH0501	Domestic/		Officiallieu source in D3 library lies
		Single dwelling		states that the original 1954 house
Davidson House	1 (Roark)			burned in 1969 and was rebuilt in 1970.
		Ranch		Roark states 1965, CAD lists 1976 with
30.200535,			and and a set of the s	2008 carport. Property originally
-98.088359			All and an and a second and a	belonged to the Stephenson family.
				Purchased by Nelson W. and Doris
			Librory Electron detect	Breed Davidson (1952-1980), sold to
			Library files undated	the Kroll family in the 1980s.

# RESOURCE #2A - 750 OLD FITZHUGH RD

Ca. 1960	R17904	Commerce/Business	Allow the state of		Early property owners include T.L.
					Maxey (1940s), Mavel Herwig (late
Mulhollen House	2 (Roark)	Ranch			1950s), Jesse Langston, and D.R.
					Mulhollen (1960-1992). Unnamed
30.200084,					source in DS library files states
-98.087956					Mulhollen House built in the late 1950s
					Waits and Roark give a construction
					date of 1960, when D.R. Mulhollen
			Library files undated	the second s	purchased the property.

# RESOURCE #2B - 750 OLD FITZHUGH RD

Ca. 2021	R17904	Commerce/ Secondary structure	- Harris Madara and and	N/A – Not historic-age
	N/A	No style	2023 Google Earth	

	ALTERATIONS	HHM (1988)/ ROARK (2014)/ POST OAK RECOM.
70. th	Non-historic roof; c. 2008 carport addition on the west elevation.	N/A (HHM) Medium (Roark) High (POPS)
Os.	Non-historic roof; c. 2007 rear porch; c. 2016 siding; c. 2016 windows; c. 2016 entry doors; c. 2016 altered garage.	N/A (HHM) Low (Roark) Low (POPS)
	Not historic-age; no alterations noted.	N/A Low (POPS) – Not historic-age

HISTORIC NAME/ YEAR BUILT/ LAT LONG	HAYS CAD PARCEL ID (2024)/ HHM ID (1988)/ ROARK ID (2014)	HISTORIC USE/ CURRENT USE/ FORM OR STYLE	HISTORIC PHOTO/AERIAL (IF AVAILABLE) OR CURRENT AERIAL	2024 РНОТО (POST OAK)	HISTORIC CONTEXT NOTES*	ALTERATIONS	HHM (1988)/ ROARK (2014)/ POST OAK RECOM.
RESOURCE #3 - 2	28491 N RR 12						
N/A 30.200454, -98.087472	R17940 N/A	Domestic/Single dwelling Vacant lot			Vacant lot	Residence demolished ca. 2023	N/A (HHM) N/A (Roark) Low (POPS) – Vacant Lot
RESOURCE #4 - 2	28485 RR 12		2011 Google Streetview				
N/A 30.200286, -98.087351	R17939 N/A	Domestic/Single dwelling Vacant lot	2011 Google Streetview		Originally part of the Nelson M. Davidson property, later conveyed to James R. Hall. Previous owners include L.E. and Mary Dupuy (1970s), Don Dupuy (1980), Bill O'Day (1980s), and the Hudson family (1988-2022). The former residence was demolished ca. 2015.	Residence demolished ca. 2023.	N/A (HHM) N/A (Roark) Low (POPS) – Vacant Lot
RESOURCE #5A	- 28465 RANCH RO	AD 12					
Ca. 1970 Dupuy House 30.199986, -98.087345	R17938 3 (Roark)	Domestic/Single dwelling Health Care/Medical Office Ranch	2020 Google Earth		Originally part of the Nelson M. Davidson property, later conveyed to James R. Hall. Previous owners include L.E. and Mary Dupuy (1970s), Don Dupuy (1980), Lowie Edward Walker and Sherly Elayne Walker (1980-1984), sold to Steve and Kay Carter in 1984.	Non-historic windows; c. 2023 wooden pergola added to the west (rear) elevation.	N/A (HHM) Medium (Roark) High (POPS)

HISTORIC NAME/ YEAR BUILT/ LAT LONG	HAYS CAD PARCEL ID (2024)/ HHM ID (1988)/ ROARK ID (2014)	HISTORIC USE/ CURRENT USE/ FORM OR STYLE	HISTORIC PHOTO/AERIAL (IF AVAILABLE) OR CURRENT AERIAL	2024 PHOTO (POST OAK)	HISTORIC CONTEXT NOTES*	ALTERATIONS	HHM (1988)/ ROARK (2014)/ POST OAK RECOM.
RESOURCE #5B -	28465 RANCH RO	AD 12					
Unknown, likely not historic-age 30.199926, -98.087439	R17938 N/A	Secondary structure/Shed No style	2020 Google Earth		N/A	Not historic-age; no alterations noted.	N/A (HHM) N/A (Roark) Low (POPS) – Not historic-age
RESOURCE #6 - 2	28101 RR 12	I				L	
Ca. 1907 (moved ca. 2015) 30.199564, -98.087335	R17936 N/A	Domestic/Single dwelling Commerce/ Business – Book store National Folk - Gable-Front-&-Wing	ALLANDER Streetview		Originally part of the Nelson M. Davidson property, later conveyed to James R. Hall. Previous owners include CB and Mary Blowers (1971-2010), Voorheis Family Trust (2010), and Alisa Naumann (2014-2017). CAD lists the construction date as 1907.	C. 2015, moved from original location on Rainey Street in Austin; c. 2016, concrete foundation and east/west elevation porches added.	N/A (HHM) N/A (Roark) Low (POPS)
RESOURCE #7A -	730 OLD FITZHUG	H RD			· · · · · · · · · · · · · · · · · · ·	•	:
William Roberts House Ca. 1945 30.199535, -98.087931	R17905/R17906 44 (HHM) 4A (Roark)	Domestic/Single dwelling Vernacular Craftsman	HHM 1988		This property encompasses portions of two lots originally part of P.L. Turner landholdings. This portion of the lot contains the William Allison Roberts House, likely constructed 1945 when the Roberts purchased the property from Turner. Remained in the Roberts family until it was sold to Leslie Renfro in 2011.	Non-original roof; non-original porch posts; c. 2019 entry doors.	Low (HHM) Medium (Roark) High (POPS)

HISTORIC NAME/ YEAR BUILT/ LAT LONG	HAYS CAD PARCEL ID (2024)/ HHM ID (1988)/ ROARK ID (2014)	HISTORIC USE/ CURRENT USE/ FORM OR STYLE	HISTORIC PHOTO/AERIAL (IF AVAILABLE) OR CURRENT AERIAL	2024 PHOTO (POST OAK)	HISTORIC CONTEXT NOTES*	ALTERATIONS	HHM (1988)/ ROARK (2014)/ POST OAK RECOM.
RESOURCE #7B -	730 OLD FITZHUG	H RD					
Ca. 1945 30.199196, -98.087991	R17905/R17906 4B (Roark)	Domestic/Garage No style	1962 USGS Aerial		N/A	Non-original roof; non-original siding; non-original doors.	N/A (HHM) Medium (Roark) High (POPS)
<b>RESOURCE #7C -</b> Wade and Velma Turner House Ca. 1940 30.199196, -98.087991	730 OLD FITZHUG R17905/17906 45 (HHM) 4C (Roark)	H RD Domestic/Single dwelling Vernacular Craftsman	ННМ 1988		This was likely the original home of Wade and Velma Turner. Wade was a local stonemason. Noah Edwards purchased a larger tract of land from E.O Wiley . Jr. in 1959 that included this parcel. In 1960 Lupe and Aggie Lerma purchased the lot with the small house from Noah Edwards. They sold property to Benito F. Garza in 1978. Garza's son Ramiro "Ramsey" purchased it in 1997.	Likely non-original siding; likely non-original porch posts.	Low (HHM) Medium (Roark) High (POPS)
RESOURCE #8A - Ca. 1900 (Roark) 30.199283, -98.087581	• <b>650 OLD FITZHUG</b> R17935 5 (Roark)	<b>5H RD/2</b> Domestic/Single dwelling National Folk -			Originally part of the P.L. Turner landholdings that were later sold to C.W. Spillar (1946) and then Nelson M. Davidson (1953) and James R. Hall	Some non-original windows; non-original entry door; porch has likely been altered.	N/A (HHM) Medium (Roark)
		Hall-&-Parlor	Library files undated.		(1959). Later owners include George and Florence Johnson and their heirs (1971-1996), Billie Jean Parker (1996-2000), and Cheryl Elizondo (2000-2004). Building was moved to its current location.		Medium (POPS)

HISTORIC NAME/ YEAR BUILT/ LAT LONG	HAYS CAD PARCEL ID (2024)/ HHM ID (1988)/ ROARK ID (2014)	HISTORIC USE/ CURRENT USE/ FORM OR STYLE	HISTORIC PHOTO/AERIAL (IF AVAILABLE) OR CURRENT AERIAL	2024 PHOTO (POST OAK)	HISTORIC CONTEXT NOTES*
--	--	--	---	--------------------------	-------------------------

RESOURCE #8B - 28109 RR 12

Ca. 1975	R17935	Commerce/			The building was constructed in the
		Business			1970s by owner George L. Johnson as
30.199265,	N/A				a residence following the completion of
-98.087250		No Style		A CALLER AND A CALL	the new alignment of RR12. Later
					owners include Jean Parker (1998),
			The second second second		Cherly Elizondo (2000), who converted
					the building to commercial use (Ole
			San Carta a	And And And Annual Property in the second se	Hen House).
			2020 Google Earth		

## RESOURCE #8C - 650 OLD FITZHUGH RD

not historic-age	17935 N/A	Domestic/Secondary structure No Style		N/A
-98.087532°			2020 Google Earth	

## RESOURCE #9 - 602 OLD FITZHUGH RD

Ca. 1940	R17932	Domestic/Single	and a state of the second		Unnamed source in DS library files
(moved ca. 1960)		dwelling	and the second		states the house was moved from
	58 (HHM)				Austin 1959-1960, confirmed via aerial
30.198987,		Minimal Traditional			analysis. Roark lists the construction
-98.087498	6 (Roark)				date as 1940, CAD lists 1950. Property
					originally part of the P.L. Turner
			HHM 1988		acreage, then to James R. Hall (1959),
					who moved house to lot for his mother.
					Later owners include Calvin Knauth,
					Alice and A.H. Benney (1972-1986),
					Aileen Gillis (1986-1999), and later
					members of the Gillis family.
			Library files undated		

	ALTERATIONS	HHM (1988)/ ROARK (2014)/ POST OAK RECOM.
as 1 of	Not historic-age; no alterations noted.	N/A (HHM) N/A (Roark)
101		
ed		Low (POPS) — Not historic-age
	Not historic-age; no alterations noted.	N/A (HHM)
		N/A (Roark)
		Low (POPS) – Not historic-age
_	Moved to its current location ca. 1960.	Low (HHM)
al	Non-original east (rear) addition; non-original siding on east (rear)	Medium (Roark)
ty	addition.	High (POPS)
), Ier.		
lei.		

HISTORIC NAME/ YEAR BUILT/ LAT LONG	HAYS CAD PARCEL ID (2024)/ HHM ID (1988)/ ROARK ID (2014)	HISTORIC USE/ CURRENT USE/ FORM OR STYLE	HISTORIC PHOTO/AERIAL (IF AVAILABLE) OR CURRENT AERIAL	2024 PHOTO (POST OAK)	HISTORIC CONTEXT NOTES*	ALTERATIONS	HHM (1988)/ ROARK (2014)/ POST OAK RECOM.
RESOURCE #10 -	27979 RANCH ROA	ND 12					
Clower House 1963 (Waits) 30.198618, -98.087507	R17933 8 (Roark)	Domestic/Single dwelling Commerce/Business – Childcare Ranch	2020 Google Earth		James Hall sold lot to Jonathon Clower in 1962, subsequently built house on lot. Property reverted to Hall in 1963, then sold to John Greiner in 1965, Calvin Knauth in 1966, L.D. and Mary Beth Spears in 1980, then Aileen Gillis in 1985 who converted to daycare.	Non-original canopy; non-original vinyl siding; non-original windows; non-original entry door.	N/A (HHM) Low (Roark) Medium (POPS)
RESOURCE #11A	- 601 OLD FITZHUG	H RD				•	
Pete L. Turner House 1921 30.198689, -98.088072	R17907 46 (HHM) 7A (Roark)	Domestic/Single dwelling Domestic/Single dwelling Vernacular Craftsman	HHM 1988		P.L. Turner homesite, who owned the property until his death in 1956. In 1959 the property was subdivided, and the lot was sold to Noah Edwards, later Raymond and Betty Whisenant (1966). Whisenant family retained property until 2013. Historic masonry gatepost has '1937' etched into concrete curb.	Non-original siding; non-original entry door. Historic wood clapboards extant at porch; historic clapboards may be extant under non-original asbestos siding.	Low (HHM) Medium (Roark) High (POPS)
	- 601 OLD FITZHUG						
Ca. 1930 (Roark) 30.198503, -98.088088	R17907 7B (Roark)	Secondary structure/ Shed No style	1962 USGS Aerial		This gable outbuilding with partially unenclosed side room appears to be one of the few remaining domestic or agricultural outbuildings dating to the early twentieth century.	Does not appear to have any substantial alterations, although siding and roof material may have been updated over time.	N/A (HHM) Medium (Roark) High (POPS)

HISTORIC NAME/ YEAR BUILT/ LAT LONG	HAYS CAD PARCEL ID (2024)/ HHM ID (1988)/ ROARK ID (2014)	HISTORIC USE/ CURRENT USE/ FORM OR STYLE	HISTORIC PHOTO/AERIAL (IF AVAILABLE) OR CURRENT AERIAL	2024 PHOTO (POST OAK)	HISTORIC CONTEXT NOTES*	ALTERATIONS	HHM (1988)/ ROARK (2014)/ POST OAK RECOM
<b>RESOURCE #11C</b>	- 601 OLD FITZHUG	H RD					
Ca. 1930 30.198708, -98.088123°	R17907 N/A	Secondary structure/ Shed No style			This gable outbuilding with side room appears to be one of the few remaining domestic or agricultural outbuildings dating to the early twentieth century.	Does not appear to have any substantial alterations, although siding and roof material may have been updated over time.	N/A (HHM) N/A (Roark) High (POPS)
RESOURCE #11D	- 803 OLD FITZHUG	iH RD					
Ca. 1960 30.199150, -98.089203	R17903 N/A	Agriculture/ Outbuilding? Possible secondary dwelling	1962 USGS Aerial		This building is not visible from public ROW, however, it appears to be a residence. It is likely the property formerly belonging to Antanacio Boconegra and Eriberta Garza Boconegra and Benito Falcon Garza and Florencia Cordoba Garza (per deed V184/P390), who purchased in 1960 and subsequently built a residence.	Unknown, not visible from public ROW. Historic aerial photographs indicate a likely addition on the east elevation.	N/A (HHM) N/A (Roark) High (POPS)
	575 OLD FITZHUG						
Ca. 1975 George Fry House 30.198343, -98.088446	R17910 N/A	Domestic/Single dwelling Minimal Traditional	Library files undated		Originally part of the P.L. Turner landholdings, it was sold to Vanda Volmering in 1941, who built a house. In 1970 Volmering's heirs sold to the Garcia family. In 1975, George A. Fry purchased the property, the original house was demolished, and a new house constructed. The Fry family still owns the home.	Not historic-age; no alterations noted. Although not yet 50 years old, the building retains excellent integrity from its date of construction, c. 1975.	N/A (HHM) N/A (Roark) Low (POPS) – Not historic-age

HISTORIC NAME/ YEAR BUILT/ LAT LONG	HAYS CAD PARCEL ID (2024)/ HHM ID (1988)/ ROARK ID (2014)	HISTORIC USE/ CURRENT USE/ FORM OR STYLE	HISTORIC PHOTO/AERIAL (IF AVAILABLE) OR CURRENT AERIAL	2024 PHOTO (POST OAK)	HISTORIC CONTEXT NOTES*	ALTERATIONS	HHM (1988)/ ROARK (2014)/ POST OAK RECOM.
RESOURCE #13 -	FORMERLY 731 OLI	D FITZHUGH ROAD					
Della Cockrell House 1941 (since demolished) 30.198180, -98.088226°	R155318 N/A	Domestic/Single dwelling Vacant Lot Vernacular Craftsman (no longer extant)	Waits P126	2008 Google Streetview	P.L. Turner sold land to Della Cockrell in 1941 and she constructed the home soon after. Joseph B. Townsend purchased it in 1961, remaining until his death in 2002. Property was later replatted as Old Town Acres.	House demolished ca. 2010	N/A (HHM) N/A (Roark) Low (POPS) – Demolished
RESOURCE #14 -	600 OLD FITZHUGI	H RD / 27951 RR 12				I	
Ca. 1925 (moved ca. 1970 per CAD) 30.198660, -98.087479	R17931 17 (HHM) 9 (Roark)	Domestic/Single dwelling Commerce/Business Craftsman	ННМ 1988		This building does not appear on the 1962 aerial in this location and was likely moved prior to 1983. Previous owners of the property include Fred and Betty Garnett (1969-1971), Lewis C. and Oralia Cruz (1971-1979), and Fay and Zelma F. Jones (1979-2002).	C. 2022, ramp with wood/composite decking and metal railings added along the north elevation leading to the front porch/primary entrance.	Medium (HHM) Medium (Roark) Medium (POPS)
	700 OLD FITZHUG						
Ca. 1965 30.198101, -98.087469	R17929 10 (Roark)	Domestic/Single dwelling Commerce/Business – Hair Salon Ranch	1981 USGS Aerial		Originally constructed as a dwelling. T.B. Porter purchased from James Hall in 1973, sold to Alfred and Carol Chance that year. United Methodist Church purchased in 1975, then sold to Daisy Binkley in 1979. Juanita and Douglas Jernigan purchased in 1980, then sold to Carl Ann and Joseph R Felkel in 1993.	C. 2019, east (rear) elevation garage doors removed and rear porch with secondary entrance added; non-original windows; non-original entry doors.	N/A (HHM) Medium (Roark) Medium (POPS)

HISTORIC NAME/ YEAR BUILT/ LAT LONG	HAYS CAD PARCEL ID (2024)/ HHM ID (1988)/ ROARK ID (2014)	HISTORIC USE/ CURRENT USE/ FORM OR STYLE	HISTORIC PHOTO/AERIAL (IF AVAILABLE) OR CURRENT AERIAL	2024 PHOTO (POST OAK)	HISTORIC CONTEXT NOTES*	ALTERATIONS	HHM (1988)/ ROARK (2014)/ POST OAK RECOM.
RESOURCE #16A	- 560 OLD FITZHU	GH RD					
Ca. 1935 (moved) 30.197769,	R17930 59 (HHM)	Domestic/Single dwelling	the second second		The building was likely moved from Austin and does not appear on the 1962 aerial but does appear on the	Non-original foundation.	Low (HHM) Medium (Roark)
-98.087634	11 (Roark)	National Folk - Massed-Plan	HHM 1988		1983 aerial. James R. Hall, county surveyor, sold the property to William R. and Bessie Scott in 1973 and the property was later inherited by John Scott Jr, Janie Scott, and Jessie Scott in 2020.		Medium (POPS)
RESOURCE #16B	- 560 OLD FITZHU	GH RD		I	I	L	
Unknown 30.197739, -98.087670	R17930 N/A	Secondary structure/Shed	1981 USGS Aerial		N/A	Non-original siding.	N/A (HHM) N/A (Roark) Medium (POPS)
RESOURCE #17A	- 766 OLD FITZHUG						
Ca. 1975 30.197485, -98.087766	R17927 N /A	Commerce/Business	1981 USGS Aerial		CAD says 1992 but building appears on 1981 aerial. James Hall sold lot to John L. Barnes in 1971, although later defaulted and property went to FHA. Purchased by H. Alyne Rodgers in 1975, sold to Mac Belk in 1976.	2006, west elevation porch added.	N/A Low (POPS) – Not historic-age

Unknown	R17930	Secondary structure/Shed	Charles of the second	N/A
30.197739, -98.087670	N/A		And Annies	
			1981 USGS Aerial	

0. 4075	R17927	Commerce/Business	CONTRACT OF THE OWNER OF		CAD says 1992 but buildir
Ca. 1975					1981 aerial. James Hall sol
	N/A	No style	READ AND STREET, U		L. Barnes in 1971, although
30.197485,			and and the set		defaulted and property we
-98.087766			COLUMN AND AND AND AND AND AND AND AND AND AN		Purchased by H. Alyne Ro
			23 C 1 1 1 1 1 1 1 1 1 1 1 1 1 1 1 1 1 1		sold to Mac Belk in 1976.
			Part and a second of the	HAUSOF	
				Contraction of the local division of the loc	
			1981 USGS Aerial		

HISTORIC NAME/ YEAR BUILT/ LAT LONG	HAYS CAD PARCEL ID (2024)/ HHM ID (1988)/ ROARK ID (2014)	HISTORIC USE/ CURRENT USE/ FORM OR STYLE	HISTORIC PHOTO/AERIAL (IF AVAILABLE) OR CURRENT AERIAL	2024 PHOTO (POST OAK)	HISTORIC CONTEXT NOTES*
--	--	--	---	--------------------------	-------------------------

# RESOURCE #17B - 766 OLD FITZHUGH RD

1992 (CAD)	R17927	Secondary structure/Garage			N/A
30.197239, -98.087839	N/A	No style			Va
					C-2
			2024 Google Earth	The second s	

# RESOURCE #17C - 766 OLD FITZHUGH RD

2006 (CAD)	R17927	Secondary structure/Shed		A CARLAR	N/A
30.197259, -98.087703°	N/A	No style	an estin		
			2024 Google Earth		

# RESOURCE #18A-D - 430 OLD FITZHUGH RD

2011 (CAD)	R136041	Domestic/Multiple dwelling			N/A
30.196905,	N/A			Charles States I Hotely	
-98.088013		New Traditional -		Contraction of the second seco	
		Craftsman		TO STREET	
			ADD TO LA DE		
			2024 Google Earth		
			2024 Google Earth		

ALTERATIONS	HHM (1988)/ ROARK (2014)/ POST OAK RECOM.
Not historic-age; no alterations noted.	N/A Low (POPS) – Not historic-age
Not historic-age; no alterations noted.	N/A Low (POPS) – Not historic-age
Not historic-age; no alterations noted.	N/A Low (POPS) – Not historic-age

HISTORIC NAME/ YEAR BUILT/ LAT LONG	HAYS CAD PARCEL ID (2024)/ HHM ID (1988)/ ROARK ID (2014)	HISTORIC USE/ CURRENT USE/ FORM OR STYLE	HISTORIC PHOTO/AERIAL (IF AVAILABLE) OR CURRENT AERIAL	2024 PHOTO (POST OAK)	HISTORIC CONTEXT NOTES*
--	--	--	---	--------------------------	-------------------------

# RESOURCE #19A - 501 OLD FITZHUGH RD

			· · · · · · · · · · · · · · · · · · ·		
Tom W. Ragland	R17914	Domestic/Single		A PARTICIPAL AND A PART	Property was originally part of P.L.
House		dwelling			Turner landholdings, sold to T.W.
	48 (HHM)		att at the second second		Ragland in 1939. Ragland built a home
Ca. 1939		Commerce/Business		A CONTRACT	that year, using reclaimed lumber from
	12 (Roark)		" ALCON THE PARTY OF THE PARTY		the former Dripping Springs Hotel. He
30.197390,		Vernacular			owned the property until he sold it to
-98.088618		Craftsman			M.T. and Abbie Lee Jones in 1963. Billie
					Lynn Taylor inherited the property in
					1982, and later sold it to Lila Murray in
			Library files undated		2002. Now the Sidecar Tasting Room.

#### RESOURCE #19B - 501 OLD FITZHUGH RD

2021 (CAD/Aerials)	R17914	Secondary structure/Shed		N/A
30.197446°, -98.088775°		No style	2024 Google Eat	

#### **RESOURCE #20 - 511 OLD FITZHUGH RD**

T NOTES*	ALTERATIONS	HHM (1988)/ ROARK (2014)/ POST OAK RECOM.
art of P.L. to T.W. built a home I lumber from gs Hotel. He he sold it to a in 1963. Billie property in Lila Murray in asting Room.	Non-historic roof; non-historic windows; non-historic siding; altered front porch gable; non-historic front porch posts/railings. Roark suggests the building may have been moved but this is not supported by historic aerial analysis.	Low (HHM) Medium (Roark) Medium (POPS)
	Not historic-age, no alterations noted.	N/A Low (POPS) – Not historic-age
old to T.W. subdivided s lot to J.D. n 1940, they on after. A. Wallace in 950, James L. Id to Melvin J. 52, Austin nia Lee y Baen 1974,	Non-historic siding; non-historic windows; enclosed porch (north side pre-2008, south side c. 2015); 2021 west deck addition.	Low (HHM) Medium (Roark) Medium (POPS)

HISTORIC NAME/ YEAR BUILT/ LAT LONG	HAYS CAD PARCEL ID (2024)/ HHM ID (1988)/ ROARK ID (2014)	HISTORIC USE/ CURRENT USE/ FORM OR STYLE	HISTORIC PHOTO/AERIAL (IF AVAILABLE) OR CURRENT AERIAL	2024 PHOTO (POST OAK)	HISTORIC CONTEXT NOTES*	ALTERATIONS	HHM (1988)/ ROARK (2014)/ POST OAK RECOM.
RESOURCE #21A	- 519 OLD FITZHUG	GH RD					
Jim and Nora Howard House Ca. 1936 30.196792, -98.088869	R17916 50 (HHM) 14A (Roark)	Domestic / Single Dwelling National Folk - Gable-Front	Library files undated		Property was originally part of P.L. Turner landholdings, sold to Jim .H. Howard and Nora Bryant in 1936. The house was likely built shortly after. Property was sold to Clarence Williamson and William McNair in 1949, and then Betty and Charlie Haydon in 1959. The property remained in the Haydon family until 2022.	Historic-age south addition.	Low (HHM) Medium (Roark) High (POPS)
RESOURCE #21B	- 519 OLD FITZHUG	GH RD	· · · · · · · · · · · · · · · · · · ·			•	
Ca. 1936 30.196866, -98.088792°	R17916 14B (Roark)	Secondary structure/Shed No style	218 2023 Google Earth		N/A	Non-original roof; non-original siding; non-original doors.	N/A (HHM) Medium (Roark) High (POPS)
	A - 515 OLD FITZHU						
Jesse E. Ragland House 1941 (Waits) 30.196589, -98.088948	R17917 51 (HHM) 16 (Roark)	Domestic/Single dwelling Vernacular Craftsman	Library files undated		P.L. Turner sold this property to J. and Nora Howard in 1936. They subdivided the lot and sold this portion to Jesse E. Ragland in 1941. The Ragland's owned the property until 1970 when they sold to Eddie W. Needham. Needham sold to Sherri Lynne Johnson (later Bennett) in 1996.	Addition on south elevation; non-original roof; non-original windows.	Low (HHM) Medium (Roark) High (POPS)

HISTORIC NAME/ YEAR BUILT/ LAT LONG	HAYS CAD PARCEL ID (2024)/ HHM ID (1988)/ ROARK ID (2014)	HISTORIC USE/ CURRENT USE/ FORM OR STYLE	HISTORIC PHOTO/AERIAL (IF AVAILABLE) OR CURRENT AERIAL	2024 PHOTO (POST OAK)	HISTORIC CONTEXT NOTES*	ALTERATIONS	HHM (1988)/ ROARK (2014)/ POST OAK RECOM.
RESOURCE #22B	- 515 OLD FITZHU	GH RD					
Unknown 30.196590°, -98.088885°	R17917/R17916* *The building appears to straddle two parcels with separate ownership.	Commerce/ Specialty Store No style	22B 2018 Google Earth		N/A - Unknown. Waits states that Mrs. Sherri Lynne Bennett established an upholstery business "in a building next to her house" in 1993 but does not specify if the building was constructed at that time.	Unable to confirm presence on historic aerials due to dense tree cover although appears evident in 1985. Does not appear to have been surveyed by Roark in 2014. Limestone veneer and piers added c. 2016; vinyl gable shingles added c. 2019.	N/A (HHM) N/A (Roark) Low (POPS)
RESOURCE #22C	- 515 OLD FITZHUG	GH RD					
Ca. 2007 (CAD) 30.196419°, -98.089481°	R17917 N/A	Secondary structure/ Shed No style	22C O 2023 Google Earth		N/A	Not historic-age, no alterations noted.	N/A (HHM) N/A (Roark) Low (POPS) – Not historic-age
RESOURCE #23A	- 400 OLD FITZHU	IGH RD	I	I		I	
John T. Spaw House (Waits) Ca. 1913 (Waits) 30.196538, -98.088399	R17925 60 (HHM) 15 (Roark)	Domestic/Single dwelling Commerce/ Business National Folk - Pyramidal	HHM 1988		Built by John T. Spaw, originally with wood siding, using lumber from the old Middlebrook school and church. Spaw added stones personally hauled from Creek Road at a later time. The building remained in the Spaw family, inherited by subsequent generations, until it was sold in 2002.	Stone veneer added during period of significance; non-original vinyl windows; non-original porch roof.	Medium (HHM) Medium (Roark) High (POPS)

HISTORIC NAME/ YEAR BUILT/ LAT LONG	HAYS CAD PARCEL ID (2024)/ HHM ID (1988)/ ROARK ID (2014)	HISTORIC USE/ CURRENT USE/ FORM OR STYLE	HISTORIC PHOTO/AERIAL (IF AVAILABLE) OR CURRENT AERIAL	2024 PHOTO (POST OAK)	HISTORIC CONTEXT NOTES*	ALTERATIONS	HHM (1988)/ ROARK (2014)/ POST OAK RECOM.
	- 400 OLD FITZHU	IGH RD					
Ca. 1915	R17925	Agriculture/ Smokehouse (per		The plane of the	According to the 2014 Roark survey, this is the last remaining smokehouse	It appears the resource may have some replacement siding, but it was	N/A (HHM)
30.196517, -98.088246	N/A	Roark) No style	S STATE		located within the survey area. Roark did not assign the resource a survey number.	difficult to view from the public ROW.	N/A (Roark)
		NO SLYIE	1958 USGS Aerial		numbei.		High (POPS)
RESOURCE #23C	- 400 OLD FITZHU	GH RD	·		·		
Unknown – possibly	R17925	Secondary structure/Shed	Le as and		Unable to confirm presence on historic aerials due to dense tree cover. Does	No apparent alterations.	N/A (HHM)
historic-age	N/A	No style	the strange	THE ALL IN	not appear to have been surveyed by Roark in 2014.		N/A (Roark)
30.196387, -98.088356			1958 USGS Aerial				High (POPS)
RESOURCE #24 -	505 Old Fitzhugh F	₹d					
Jesse and Nora Howard House	R17898	Domestic/Single dwelling	Constant P		The property was sold by Turner to Jesse .H. and Nora Byrant Howard in	Non-historic clerestory addition; 2013 covered porch on west (rear)	Low (HHM)
Ca. 1936	52 (HHM)	Vernacular			1936, and they likely constructed the current dwelling. Nora Bryant sold the	elevation; non-original roof; non-original windows and doors.	Low (Roark)
30.196257, -98.089039	17 (Roark)	bungalow	ННМ 1988		property to W.E. and Clarence McNair in 1949, and it later passed to Charlie "Buck" Haydon in 1959.		Low (POPS)

HISTORIC NAME/ YEAR BUILT/ LAT LONG	HAYS CAD PARCEL ID (2024)/ HHM ID (1988)/ ROARK ID (2014)	HISTORIC USE/ CURRENT USE/ FORM OR STYLE	HISTORIC PHOTO/AERIAL (IF AVAILABLE) OR CURRENT AERIAL	2024 PHOTO (POST OAK)	HISTORIC CONTEXT NOTES*
RESOURCE #25					
Ca. 1985	R17924	Industry/ Communications	A KARA		N/A
30.19610,	N/A				
-98.08848		No style	2017 Google Earth		

#### **RESOURCE #26**

Ca. 1980	R17900	Secondary		Property originally part of W.A. and Ila
		structure/Garage		Mae Horner landholdings purchased in
30.195953,	N/A			1930. The Horners sold the property to
-98.089164		No style		Johnny Gonzales in 1979, then Donny
				Ray George (1983), Wanda Greer and
				Rose Glass, and later Olivia Gonzales.
				Numerous structures on the property
			2008 Google Streetview	have since been demolished.
			2000 Google Streetview	

# RESOURCE #27A - 310 OLD FITZHUGH RD

1923 (Waits) 30.195692, -98.088820	R17923 61 (HHM)	Domestic/Single dwelling- Industry/ Communications	Contraction of the second	Around 1923, Samp McLendon built this small house north of his 1912 house (Resource 31A) and moved the telephone switchboard there. Ila Mae
-96.066820	18 (Roark)	Business/Bar National Folk - Pyramidal	HHM 1988	Horner and her husband Wallace moved into the house and Ila Mae took over as switchboard operator, a position she held for 37 years (until 1960). In 1962 James O. Roberts purchased the building and added the rock veneer at that time. The property later passed to Mary Alice Roberts (1998), Alsia Ferrer (2015), and was rehabilitated as the Dog 'N' Bone business ca. 2019.

	ALTERATIONS	HHM (1988)/ ROARK (2014)/ POST OAK RECOM.
	Not historic-age, no alterations noted.	N/A (HHM)
		N/A (Roark)
		Low (POPS) – Not historic-age
lla ed in y to iny nd es. rty	Main residence (a mobile home) and numerous outbuildings on the property demolished ca. 2018.	N/A (HHM) N/A (Roark) Low (POPS)
t this ae took the erty	C. 1962, exterior stone veneer installed; c. 2019, rehabilitated and converted to commercial use. The gravel drives and parking lot, which cover a significant portion of the parcel, somewhat detract from the integrity of setting and the feeling/association of a rural landscape.	Low (HHM) Medium (Roark) High (POPS)* Potentially individually eligible

HISTORIC NAME/ YEAR BUILT/ LAT LONG	HAYS CAD PARCEL ID (2024)/ HHM ID (1988)/ ROARK ID (2014)	HISTORIC USE/ CURRENT USE/ FORM OR STYLE	HISTORIC PHOTO/AERIAL (IF AVAILABLE) OR CURRENT AERIAL	2024 PHOTO (POST OAK)	HISTORIC CONTEXT NOTES*	ALTERATIONS	HHM (1988)/ ROARK (2014)/ POST OAK RECOM.
RESOURCE #27E	3 - 310 OLD FITZHUC	GH RD					
Ca. 2019 30.196011°, -98.088680°	R17923 N/A	Recreation	2023 Congle Earth		Non-historic unenclosed stage platform	Not historic-age, no alterations noted.	N/A - Not historic-age Low (POPS) – Not historic-age
RESOURCE #270	C - 310 OLD FITZHUC	SH RD					•
N/A 30.195858°, -98.088598°	R17923 N/A	Commerce/ Business (food truck)	2023 Spogle Earth		Non-historic-age food truck	Not historic-age, no alterations noted.	N/A - Not historic-age Low (POPS) – Not historic-age
RESOURCE #28	- 301 OLD FITZHUGI	H RD					1
Minnie Horner House 1950 (Waits/CAD) 30.195608, -98.089345	R17918 19 (Roark)	Domestic/Single dwelling Minimal Traditional	1958 USGS Aerial Waits, P125		P.L. Turner sold to W.A. and Ila Mae Horner in 1930. A house was constructed on the property in 1950, later home to their daughter Minnie. Minnie Horner provided ice to the community from the 1920s through 1950s and kept an icehouse in a small insulated wood building downtown. Mrs. Horner also sold milk, cream, and butter, and often would sell her goods from her Model T coupe. The Horners sold the property to Virgil and Bonnie Prescott, and it remained in their family until 2018 when it was sold to Barbara Jannard.	Possibly historic-age addition on north elevation; non-original aluminum lap siding.	N/A (HHM) Medium (Roark) High (POPS)

Minnie Horner	R17918	Domestic/Single	2 (** 1948 · · · · · · ·		P.L. Turner sold to W.A. and IIa Mae
House		dwelling	and the same the		Horner in 1930. A house was
	19 (Roark)		A BAR AND		constructed on the property in 1950
1950 (Waits/CAD)		Minimal Traditional	ANY ANY		later home to their daughter Minnie
			A REAL PROPERTY AND		Minnie Horner provided ice to the
30.195608,					community from the 1920s through
-98.089345			1958 USGS Aerial		1950s and kept an icehouse in a sm
				The second s	insulated wood building downtown
					Mrs. Horner also sold milk, cream, a
					butter, and often would sell her goo
					from her Model T coupe. The Horne
			THE REPORT OF THE PARTY		sold the property to Virgil and Bonn
					Prescott, and it remained in their fai
					until 2018 when it was sold to Barba
			Waits, P125		Jannard.

HISTORIC NAME/ YEAR BUILT/ LAT LONG	HAYS CAD PARCEL ID (2024)/ HHM ID (1988)/ ROARK ID (2014)	HISTORIC USE/ CURRENT USE/ FORM OR STYLE	HISTORIC PHOTO/AERIAL (IF AVAILABLE) OR CURRENT AERIAL	2024 РНОТО (POST OAK)	HISTORIC CONTEXT NOTES*	ALTERATIONS	HHM (1988)/ ROARK (2014)/ POST OAK RECOM.
RESOURCE #29 -	300 OLD FITZHUG	H RD					
N/A - Vacant lot 30.195415, -98.088903	R17840 20 (Roark)	Domestic/Single dwelling Vacant lot	1962 USGS Aerial	29 ° 2023 Google Earth	Roark lists a building at 300 Old Fitzhugh Road with a 1925 construction date. However, aerial analysis indicates the presence of a mobile home on the property at the time of the 2014 survey. A residence does not appear on the lot in the 1958 or 1962 aerials.	N/A - Vacant lot	N/A (HHM) Low (Roark) Low (POPS)
RESOURCE #30 -	FORMERLY 275 OL	D FITZHUGH ROAD					
Ca. 1965 (demolished c. 2015) Bradley Davis House 30.195212, -98.089552	R17919 21 (Roark)	Domestic/Single dwelling Vacant Lot No style	Library files undated	2023 Google Earth	Formerly part of I.V. and Katie Davis tract, later went to son Bradley Davis who built the home in 1964. Davis owned the property until 1998, then sold to Dennis and Mary Kyle.	Residence demolished ca. 2015.	N/A (HHM) Low (Roark) Low (POPS) – Demolished
RESOURCE #31A	- 250 OLD FITZHUG	GH RD					-
W.S. McClendon House and Telephone Exchange Ca. 1912 30.195130, 98.088955	R121424 62 (HHM) 22 (Roark)	Domestic/Single dwelling- Industry/ Communications Folk Victorian	HHM 1988		W. S. "Samp" McLendon home built 1912 with a unique angled room in projecting front gable to house telephone switchboard. The only L-plan dwelling remaining in the city (per HHM). Restored in 1995 by Charlie Haydon.	C. 2003, east elevation addition; non-historic windows; non-historic front door.	High (HHM) High (Roark) High (POPS)* Possibly individually eligible

HISTORIC NAME/ YEAR BUILT/ LAT LONG	HAYS CAD PARCEL ID (2024)/ HHM ID (1988)/ ROARK ID (2014)	HISTORIC USE/ CURRENT USE/ FORM OR STYLE	HISTORIC PHOTO/AERIAL (IF AVAILABLE) OR CURRENT AERIAL	2024 PHOTO (POST OAK)	HISTORIC CONTEXT NOTES*	

#### RESOURCE #31B - 250 OLD FITZHUGH RD

And A A A
and a state of the

# RESOURCE #31C - 250 OLD FITZHUGH RD

Unknown - historic-age	R121424 N/A	Secondary structure/ Outbuilding			N/A
30.195349, -98.088422			1962 USGS Aerial	2018 Google Earth	

# RESOURCE #32A - 251 OLD FITZHUGH RD

Ca. 1951	R17920	Domestic/Single dwelling		K A LO A	Originally part of the I.V. and Katie Davis tract, subdivided and sold to JW Butler
Walter and	53 (HHM)				in 1949. Walter and Gertrude Clayton
Gertrude Clayton		Minimal Traditional			purchased in 1951 and built home.
House	23 (Roark)				Stayed in Clayton family until sold to
					James and Martha Flaherty in 1980s,
30.195015,			HHM 1988		then Richard and Katherine Wright, Tim
-98.089481			ППМ 1900	The second second	Wright, and Maureen Casedy (1994).
			Library files undated		inghi, and mateen ousedy (1991).

	ALTERATIONS	HHM (1988)/ ROARK (2014)/ POST OAK RECOM.
	Unknown - not visible from public ROW.	N/A (HHM)
		N/A (Roark)
		High (POPS)
	Unknown - not visible from public ROW.	N/A (HHM)
		N/A (Roark)
		High (POPS)
ivis er	Non-original windows; non-original front door; possible historic-age rear	Low (HHM)
	addition and side porch on north	Low (Roark)
	elevation.	High (POPS)
im		

HISTORIC NAME/ YEAR BUILT/ LAT LONG	HAYS CAD PARCEL ID (2024)/ HHM ID (1988)/ ROARK ID (2014)	HISTORIC USE/ CURRENT USE/ FORM OR STYLE	HISTORIC PHOTO/AERIAL (IF AVAILABLE) OR CURRENT AERIAL	2024 PHOTO (POST OAK)	HISTORIC CONTEXT NOTES*	ALTERATIONS	HHM (1988)/ ROARK (2014)/ POST OAK RECOM.				
RESOURCE #32B - 251 OLD FITZHUGH RD											
Ca. 2000 30.195119, -98.089475	R17920 N/A	Secondary structure/ Carport No style	2023 Google Earth		N/A - Not historic-age	Not historic-age, no alterations noted.	N/A (HHM) N/A (Roark) Low (POPS) – Not historic-age				
RESOURCE #32C	- 251 OLD FITZHUG	GH RD									
Ca. 2000 30.195018, -98.089637°	R17920 N/A	Secondary structure/ Shed No style	2023 Google Earth		N/A - Not historic-age	Not historic-age, no alterations noted.	N/A (HHM) N/A (Roark) Low (POPS) – Not historic-age				
RESOURCE #32D	- 251 OLD FITZHUG	GH RD									
Ca. 2016 (Aerial analysis) 30.195016, -98.089730	R17920 N/A	Secondary structure/ Shed No style	2023 Google Earth	Not visible from public ROW.	N/A - Not historic-age	Not historic-age, no alterations noted.	N/A (HHM) N/A (Roark) Low (POPS) – Not historic-age				

HISTORIC NAME/ YEAR BUILT/ LAT LONG	HAYS CAD PARCEL ID (2024)/ HHM ID (1988)/ ROARK ID (2014)	HISTORIC USE/ CURRENT USE/ FORM OR STYLE	HISTORIC PHOTO/AERIAL (IF AVAILABLE) OR CURRENT AERIAL	2024 PHOTO (POST OAK)	HISTORIC CONTEXT NOTES*
--	--	--	---	--------------------------	-------------------------

# RESOURCE #33A - 215 OLD FITZHUGH RD

Katie Davis	R17921	Domestic/Single			Built by local carpenter (per HHM).
House		dwelling		N 52	Katie Davis dismantled the main portion
	54 (HHM)		TAN CONTRACTOR OF THE REAL	Hills and the state	of the ca. 1902 home directly south to
1941 (Waits)		Craftsman			construct the residence. Roark gave the
	24A (Roark)				building a high preservation priority
30.194724,					rating due it being one of the few
-98.089560			A REAL PROPERTY OF THE PARTY OF		"traditional family farms that were once
			HHM 1988	and the second	common within the study area." Waits
				Contraction of the second	states Katie Davis never lived in the
			Library files undated		house but rented it out.

# RESOURCE #33B - 215 OLD FITZHUGH RD

I.V. and Katie	R17921	Domestic/Single			Waits stated this was a two-room 1916
Davis House		dwelling			addition to the original 1890s house.
					The main building was torn down in
1916 (Addition -	55 (HHM)	Secondary			1941, and Bradley Davis used the
Waits)		structure/Storage			addition for storage. Roark assigned a
	24B (Roark)				high preservation priority rating due its
30.194424,		National Folk			role as one of the few "traditional family
-98.089560				A REAL PROPERTY AND A PROPERTY AND A REAL PROP	farms that were once common within
			HHM 1988		the study area."

# RESOURCE #33C - 215 OLD FITZHUGH RD

Ca. 1970 (aerial analysis)	R17921 N/A	Agriculture/Shed No style		Although one of the few remaining agricultural outbuildings in the study area, the building was constructed ca.
30.194773,				1970 and does not have associations
-98.089931				with the early development of the
			2023 Google Earth	property.

S*	ALTERATIONS	HHM (1988) ROARK (2014 POST OAK REC	4)/
1). portion uth to ave the rity v e once Waits the	C. 1980, north ell addition; non-historic front doors.	Medium (HHM) High (Roark) High (POPS)	
a 1916 use. n in ned a due its l family rithin	Loss of the main portion of the house occurred during the period of significance. Additional alterations include replacement front doors and concealed windows.	Medium (HHM) High (Roark) High (POPS)	
ng udy ed ca. cions e	No alterations noted.	N/A (HHM) N/A (Roark) Low (POPS)	

HISTORIC NAME/ YEAR BUILT/ LAT LONG	HAYS CAD PARCEL ID (2024)/ HHM ID (1988)/ ROARK ID (2014)	HISTORIC USE/ CURRENT USE/ FORM OR STYLE	HISTORIC PHOTO/AERIAL (IF AVAILABLE) OR CURRENT AERIAL	2024 PHOTO (POST OAK)	HISTORIC CONTEXT NOTES*
RESOURCE #34A	- 216 OLD FITZHU	GH RD			
Ca. 1999	R71262	Domestic/Single		×	Original lot was part of the land sold

Ca. 1999	R/1262	Domestic/Single	ALC: NO		T ~ Aller	Original lot was part of the land sold
		dwelling	the l	O CONTRACTOR OF THE OWNER OWNER OWNER OF THE OWNER OWNE OWNER OWNE		from J.A. Smith to Dr. E.P. Shelton in
30.194779,	N/A	C C	1			1898. Later belonged to Edgar V.
-98.088915		No style	1	president and the second		Shelton (1954), John E. Shelton (1962),
-90.000915		NO Style	÷.//	1		and Clarence Shelton (1968) who
						subdivided the lot. Misty and Russell
				EN STATISTICS		Shelton built home 1996. Later sold to
			1,	A A A A A A A A A A A A A A A A A A A		Lori McCarter (2002) and Karen Shelton
			2	023 Google Earth		Britsch (2006). Now owned by PKB
			8	N date is is a		Luna Enterprises LLC.

#### RESOURCE #34B - 216 OLD FITZHUGH RD

2003 (CAD)	R71262	Secondary		1. 1880	N/A - Not historic-age
2003 (CAD)	171202	-		at all an	N/A - Not Historic-age
		structure/Garage		Standard Science (22) Standard	
30.194838,	N/A				
-98.088884		No style		11 Martin Contraction of the second s	
		-			
			A Station of the second se		
			200 ) Lo x		
			A CONTRACT OF A		
				and the second	
			2023 Google Earth	and the second s	

# RESOURCE #35 - 214 OLD FITZHUGH RD

R91736	Domestic/Single	and the state of t		J.A. Smith built the first residence in
	dwelling			1883, later purchased in 1898 by Dr. E.P.
63 (HHM) - no				Shelton. Shelton and family resided in
	Ranch			the home throughout his life. Later
				belonged to Edgar V. Shelton (1954),
		TRACE.		John E. Shelton (1962), and Clarence
				Shelton (1968) who subdivided lot. The
		and the state of t		old home was demolished in the late
		111114 4000		20th century. Ruthie May and Jack
		HHM 1988 -		Huey bought lot in 1998 and likely built
				the current dwelling soon after.
	R91736 63 (HHM) - no longer extant	dwelling 63 (HHM) - no	63 (HHM) - no	63 (HHM) - no longer extant       dwelling         Ranch       Fanch

IOTES*	ALTERATIONS	HHM (1988)/ ROARK (2014)/ POST OAK RECOM.
and sold Jar V. ton (1962), ) who d Russell ter sold to aren Shelton by PKB	Not historic-age, no alterations noted.	N/A (HHM) N/A (Roark) Low (POPS) – Not historic-age
	Not historic-age, no alterations noted.	N/A (HHM) N/A (Roark) Low (POPS) – Not historic-age
lence in 8 by Dr. E.P. resided in e. Later on (1954), Clarence led lot. The n the late d Jack I likely built fer.	Not historic-age, no alterations noted. On the same parcel as the former Dr. Shelton House (HHM No. 63).	Medium (HHM) N/A (Roark) Low (POPS) – Not historic-age/ Demolished

HISTORIC NAME/ YEAR BUILT/ LAT LONG	HAYS CAD PARCEL ID (2024)/ HHM ID (1988)/ ROARK ID (2014)	HISTORIC USE/ CURRENT USE/ FORM OR STYLE	HISTORIC PHOTO/AERIAL (IF AVAILABLE) OR CURRENT AERIAL	2024 PHOTO (POST OAK)	HISTORIC CONTEXT NOTES*	ALTERATIONS	HHM (1988)/ ROARK (2014)/ POST OAK RECOM.
RESOURCE #364	A - <b>150 OLD FITZHU</b> R23576 64 (HHM) / 25A (Roark)	GH RD Domestic/Single dwelling - Industry/ Communications National Folk - Massed-Plan	With the second seco		Unnamed DS library source claims this is the I.C.P. McLendon House built in 1884 which later housed the telephone exchange until his son Samp built a new house at 115 OFR in 1912. The McLendon family sold the property to O.V. Stubbs in 1921. Subsequent sales of the property include to J.E. Spaw in 1925, I.D. Hedges in 1934, D.W. Crenshaw in 1936, O.J. Bean in 1937, John W. Ireland in 1957, and Bessie Ireland Scott in 1971. Roark refers to the home as the Patton house, although deed records do not suggest he ever owned the property. If the source material is accurate, this is one of the oldest remaining homes in the district.	Post-1988, infilled front porch; non-original aluminum lap siding; non-original window and door surrounds.	Medium (HHM) Low (Roark) High (POPS)
RESOURCE #36E 1910 (Roark) 30.194060, -98.089061	8 - <b>150 OLD FITZHU</b> R23576 25B (Roark)	GH RD Secondary structure/Shed No style	1952 USOS Aerial		One of the few remaining historic-age outbuildings associated with early twentieth century development.	Replacement roof; non-original wood plank doors cover what appear to be historic wood doors with glazing.	N/A (HHM) Medium (Roark) High (POPS)

HISTORIC NAME/ YEAR BUILT/ LAT LONG	HAYS CAD PARCEL ID (2024)/ HHM ID (1988)/ ROARK ID (2014)	HISTORIC USE/ CURRENT USE/ FORM OR STYLE	HISTORIC PHOTO/AERIAL (IF AVAILABLE) OR CURRENT AERIAL	2024 PHOTO (POST OAK)	HISTORIC CONTEXT NOTES*	ALTERATIONS	HHM (1988)/ ROARK (2014)/ POST OAK RECOM.
RESOURCE #37A	- 102 OLD FITZHUG	GH RD					
W.T. Chapman Boarding House 1881, altered ca. 2016 30.193815, -98.089213	R23575 65 (HHM) 26A (Roark)	Domestic/ Boarding house - Domestic/Single dwelling Commerce/ Business No style	1954 Austin Statesman Library files undated		In 1881, W.T. Chapman platted the townsite, and the Austin-Fredericksburg Road (roughly present-day Mercer Street) was the main commercial core of the community. That year the first school opened, Dripping Springs Academy, and Chapman constructed a two-story boarding house across Fitzhugh Road to house students. The building was later converted to a residence, and was remodeled several times throughout the twentieth century, most recently ca. 2016 when the entire exterior, and likely interior, was substantially altered.	Original building was remodeled and extensively altered beyond recognition c. 2016. Current structure retains similar form and massing, but materials and proportions have been changed. Current structure is unrecognizable as an historic 1881 boarding house and residence.	Low (HHM) Low (Roark) Low (POPS) – Altered
RESOURCE #37B	- 102 OLD FITZHUG	GH RD					
Ca. 2016 30.193918, -98.089024°	R23575 N/A	Secondary structure/Garage No style	During the second secon		N/A – Not historic-age	Not historic-age, no alterations noted.	Low (POPS) – Not historic-age

Ca. 2016	R23575	Secondary structure/Garage		N/A – Not historic-age
30.193918,	N/A			
-98.089024°		No style	2023 Google	

HISTORIC NAME/ YEAR BUILT/ LAT LONG	HAYS CAD PARCEL ID (2024)/ HHM ID (1988)/ ROARK ID (2014)	HISTORIC USE/ CURRENT USE/ FORM OR STYLE	HISTORIC PHOTO/AERIAL (IF AVAILABLE) OR CURRENT AERIAL	2024 PHOTO (POST OAK)	HISTORIC CONTEXT NOTES*
RESOURCE # 370	- 102 OLD FITZHU	GH RD			
Ca. 2016	R23575	Commerce/Business			N/A – Not historic-age

Ca. 2016	R23575	Commerce/Business	, Bat	N/A – Not histori
30.193517, -98.089017	26B (Roark) - Since demolished	No style	2023 Google Esti	

# RESOURCE #38A - 100 OLD FITZHUGH RD

Ca. 1925	R17947	Domestic/Single dwelling	HARLING A WILL IN THE	- Car	Originally part of John Short Addition, eventually sold to I.C.P. McLendon, then
D.W. Crenshaw/ John E. Spaw	66 (HHM)/	Craftsman	ASTR LA SHILE OF		John R. Hamilton (1886), R.H. Haines (1899), J.B. Middlebrooks (1906), and
House	28 (Roark)	Cruitsman			W.L. Dye (1916). D.W. Crenshaw and
					wife purchased in 1925, demolished old structure, built new home. In 1941
30.193653,					Crenshaw family sold to J.E. Spaw.
-98.088678					Remained in Spaw family until ca. 2011.
			HHM 1988		Roark calls this residence the
					Dye/Logan house although this
					appears incorrect.

# RESOURCE #38B - 100 OLD FITZHUGH RD

Ca. 1925 30.193847, -98.088626	R17947 N/A	Domestic/Secondary structure No style	1962 USGS Aerial		Associated with 1920s Crenshaw homestead and subsistence farm/ranch. One of the few parcels within the district that still engages in small-scale agriculture.
--------------------------------------	---------------	---	------------------	--	--

	ALTERATIONS	HHM (1988)/ ROARK (2014)/ POST OAK RECOM.
	Not historic-age, no alterations noted.	Low (POPS) — Not historic-age
on, then es d d old	Possible early alterations prior to 1930; non-historic carport on north elevation; non-original porch railings; c. 2016, historic foundation removed and replaced with concrete piers.	Medium (HHM) Medium (Roark) High (POPS)
in	No significant alterations noted.	N/A High (POPS)

HISTORIC NAME/ YEAR BUILT/ LAT LONG	HAYS CAD PARCEL ID (2024)/ HHM ID (1988)/ ROARK ID (2014)	HISTORIC USE/ CURRENT USE/ FORM OR STYLE	HISTORIC PHOTO/AERIAL (IF AVAILABLE) OR CURRENT AERIAL	2024 PHOTO (POST OAK)	HISTORIC CONTEXT NOTES*	ALTERATIONS	HHM (1988)/ ROARK (2014)/ POST OAK RECOM.
RESOURCE #38C	- 100 OLD FITZHU	GH RD					
Ca. 2000 (aerial analysis) 30.194170, -98.088235	R17947 N/A	Agriculture/ Outbuilding No style	1962 USGS Aerial	023 Google Earth	N/A - Not historic-age	Not historic-age, no alterations noted.	N/A Low (POPS) – Not historic-age
RESOURCE #39 -	311 Old Fitzhugh R	oad					
N/A - Demolished 30.194092, -98.089541	R60325 66 (HHM)/ 28 (Roark	N/A - Demolished	1962 USGS Aerial	39 <b>•</b> 2023 Google Earth	Legal description lists property as WT Chapman #2, Block 3. According to Waits, this property changed ownership many times before purchase by A.L. Davis in 1907, who sold it to Dripping Springs School District in 1931. Buildings on property were likely the Davis barn (north) and the school bus building (south).	CAD ID no longer extant, address shows two buildings to the north of the old academy building. Both demolished by 1990.	Low (POPS) – Demolished
<b>RESOURCE #40A</b>	- 380 MERCER ST						
Garza Ranch Ca. 1965 30.193979, -98.090547	R17897 N/A	Domestic/Single dwelling No style	Google Earth 2017		Property ownership of this parcel was difficult to discern; it appears it was inherited by W.S. Chapman's widow who conveyed it to her daughter Fannie Coopwood in 1918. Coopwood sold to W.S. Garnett, Sr. and W.S. Garnett, Jr. (deed mentions a well, an old barn) in 1935, then by Garnett's heirs to Mary Lou Haster in the 1950s, Epifanio and Francisco Garza in 1960, and Richard and Rosa Garza in 1974. This residence was likely constructed by members of the Garza family.	Much of the masonry veneer is in disrepair and is crumbling from the building's exterior. There appears to be a shed roof addition on the north elevation.	N/A High (POPS)

HISTORIC NAME/ YEAR BUILT/ LAT LONG	HAYS CAD PARCEL ID (2024)/ HHM ID (1988)/ ROARK ID (2014)	HISTORIC USE/ CURRENT USE/ FORM OR STYLE	HISTORIC PHOTO/AERIAL (IF AVAILABLE) OR CURRENT AERIAL	2024 PHOTO (POST OAK)	HISTORIC CONTEXT NOTES*	ALTERATIONS	HHM (1988)/ ROARK (2014)/ POST OAK RECOM.
RESOURCE #40E	- 380 MERCER ST						
Ca. 1975 30.194521, -98.090449	R17897 N/A	Agriculture/ Outbuilding No style	Google Earth 2017		See Resource 40A. Likely constructed during the period of Garza family ownership.	Not historic-age; replacement siding.	N/A Low (POPS) – Not historic-age
<b>RESOURCE #400</b> Ca. 1975 30.193743, -98.090534	<b>C - 380 MERCER ST</b> R17897/R23572 N/A	Agriculture/ Outbuilding No style			See Resource 40A. Likely constructed during the period of Garza family ownership.	Not historic-age; replacement siding.	N/A Low (POPS) – Not historic-age
	D - 380 MERCER ST		Google Earth 2017				
Ca. 1960 30.193641, -98.090462	R23572 N/A	Agriculture/ Outbuilding	1962 USGS Aerial		See Resource 40A.	No significant alterations noted.	N/A High (POPS)

HISTORIC NAME/ YEAR BUILT/ LAT LONG	HAYS CAD PARCEL ID (2024)/ HHM ID (1988)/ ROARK ID (2014)	D HISTORIC USE/ CURRENT USE/ 88)/ FORM OR STYLE (IF AVAILABLE) OR CURRENT AERIAL		2024 PHOTO (POST OAK)	HISTORIC CONTEXT NOTES*	ALTERATIONS	HHM (1988)/ ROARK (2014)/ POST OAK RECOM.	
RESOURCE # 40	E - 380 MERCER ST							
Ca. 1940 30.193567, -98.090555	R23572 N/A F - 380 MERCER ST	Agriculture/ Barn	1962 USGS Aerial		See Resource 40A. Likely constructed during the Garnett family ownership.	No significant alterations noted, some missing roof material.	N/A High (POPS)	
Ca. 1940 30.194509, -98.090745	R165789/R17897	Object/Ruin	1958 USGS Aerial		See Resource 40A. This may be a remnant of the old Garnett family home/property. Sketch map in <i>Clear</i> <i>Springs, Limestone Ledges</i> indicates the presence of "rock pens" on the Garnett property, so it is also possible this historically served an agricultural or ranching purpose.	Limestone walls of a former structure, possibly a residence. Structure no longer has a roof, doors, or windows.	N/A High (POPS)	

HISTORIC NAME/ YEAR BUILT/ LAT LONG	HAYS CAD PARCEL ID (2024)/ HHM ID (1988)/ ROARK ID (2014)	HISTORIC USE/ CURRENT USE/ FORM OR STYLE	HISTORIC PHOTO/AERIAL (IF AVAILABLE) OR CURRENT AERIAL	2024 PHOTO (POST OAK)	HISTORIC CONTEXT NOTES*	ALTERATIONS	HHM (1988)/ ROARK (2014)/ POST OAK RECOM.
RESOURCE # 400	G - 380 MERCER ST						
Ca. 1940 30.193629, -98.090529	R23572 N/A	Object/Ruin	1962 USGS Aerial Deard Ca. 1916 Sketch Map courtesy Clear Springs, Linestone Ledges Rex Pars Will Garnett Rex Pars Will Garnett I.V. Day Mrs Jane Davis Ban I.V. Day Mrs Jane Davis Ban Mrs Jane Davis Davis Davis Davis Davis Davis Davis Davis Davis Davis Davis Davis Davis Davis Davis Davis Davis Davis	ict Data 2024, and Hays County Deed Records (Market Party Pa	See Resource 40A. This may be a remnant of the old Garnett family home.	This limestone chimney is all that remains of a former residence on the property.	N/A High (POPS)

\*Primary source material in this table derived from Waits, Roark 2014, HHM 1988, Hays County Appraisal District Data 2024, and Hays County Deed Records (various).

# Appendix C: Historic Resource Survey Photographs

Photo 1: View along OFR from district's northern boundary at RR 12, facing south.



Photo 2: Streetscape along OFR showing Resource 9 at left, facing southeast.





Photo 3: Streetscape along OFR showing Resource 11 at left, Resource 10 at right. View north.

Photo 4: Streetscape along OFR showing Resource 11 at right facing northeast.





Photo 5: Streetscape along OFR showing Resource 26 at left and Resource 27 at right, facing northeast.



Photo 6: Streetscape along OFR from Resource 34 showing Resource 31A at right, view northeast.







Photo 7: Streetscape along OFR from Resource 39 showing Resources 33B and 33A at left, Resource 36 at right, facing north.

Photo 8: Streetscape along OFR at southern edge of district boundary showing Resource 37A at right, view south.





Appendix D: Preservation Recommendations Memo



Sent: 8 March 2024

# TO:Michelle Fischer - City of Dripping SpringsFROM:Ellis Mumford-Russell & Rachel Alison - Post Oak Preservation SolutionsRE:Historic Preservation Recommendations

The following represents preservation recommendations for the historic districts and historic resources in the City of Dripping Springs. These recommendations are based on the existing conditions, pressures, strengths, and weaknesses in the historic preservation program in the City as well as guidance from the National Park Service (NPS) and local preservation best practices, in many cases provided by the National Alliance of Preservation Commissions (NAPC).

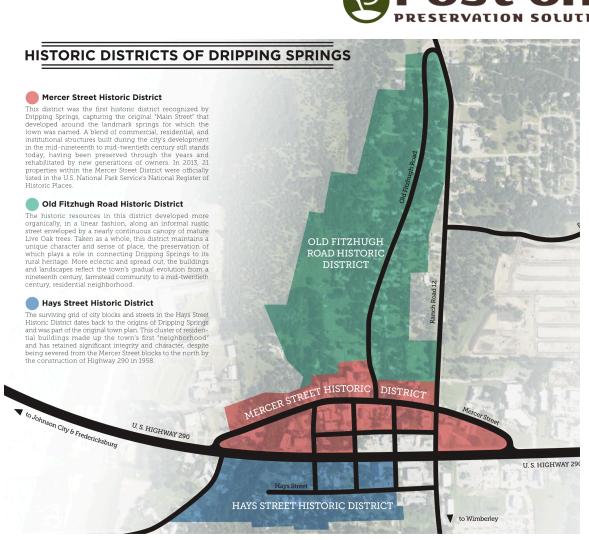
## **Historic Preservation Ordinance & Implementation Standards**

A review of city code produced the following analysis:

Strengths	Opportunities
Broad opportunities for use of conditional overlays	Regulating paint colors can be contentious and lead to accusations of bias or being "taste police".
Pre-application meetings encouraged and required for larger projects.	No opportunity for administrative approval beyond very small projects.
"Certificate of Completeness" requirement ensures adequate documentation for applications	Enhance incentives or grant opportunities.
Applicants given opportunity to address comments from administrative review prior to public hearing	Consider encouraging the City to adopt the International Existing Building Code to allow flexibility for historic buildings.
Clear guidance in the ordinance that unpainted stone or masonry should not be painted	
CofA not required for ordinary repairs & maintenance (under \$10k)	
Expedited process for small projects	
Good, thorough staff review packet & checklist	
Incentive program	

## **Design Guidelines & Vision Statements**

The existing *Historic Preservation Standards and Design Guidelines for Dripping Springs Historic District and Landmark Properties* were adopted in 2007, while the *Dripping Springs Historic Districts Vision Statements* were adopted in 2015. The City currently contains three local historic districts for which these Design Guidelines and Vision Statements apply—the Mercer Street Historic District (also listed in the National Register of Historic Places), the Old Fitzhugh Road Historic District, and the Hays Street Historic District—as well as individual historic landmarks located outside of these districts, such as the Dr. Joseph M. and Sarah Pound Farmstead.



Map showing Dripping Springs Local Historic Districts Map from Historic Dripping Springs Brochure

Review of these Design Guidelines and Vision Statements produced the following analysis:

#### Strengths

- The Design Guidelines provide an excellent introduction to the "hill country vernacular" character of Dripping Springs and guides to architectural styles.
- The Design Guidelines provide good guidance on the sequence of research and work to plan successful preservation projects.
- The Design Guidelines provide excellent clarity between recommended and not recommended treatments.
- Recommended treatments are based on the United States Secretary of the Interior's Standards, which are included in the document.
- The Design Guidelines provide guidance on the design of new construction within the historic districts.
- The Design Guidelines include helpful flowcharts for the Certificate of Appropriateness application process, appeals processes, and the Economic Hardship application.
- The Vision Statements identify the distinct character of each district and outline preservation priorities for each district.

#### Opportunities

It has been some time since the Design Guidelines and Vision Statements were adopted. It can be beneficial to revisit documents such as these every five to ten years to examine what is working or what might need adjustment.

• Consider conducting an audit of the review process. What elements of the process are the most successful? Are there particular steps of the process that are consistently difficult to navigate?

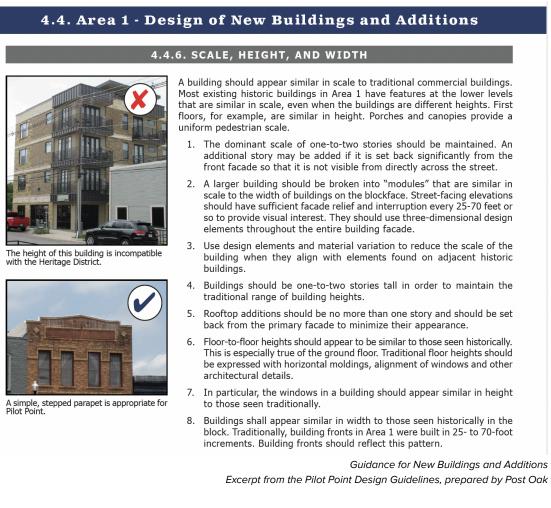
Item 3.



• Consider analyzing past cases. Which cases have been the most successful? Which have been the most challenging? Are there overlapping elements that suggest why cases are successful or challenging?

Consider revising or adopting the following:

- Encouraging the City to adopt the <u>International Existing Building Code</u> to allow flexibility for historic buildings. This code recognizes limitations related to existing buildings while still achieving appropriate levels of safety related to repairs, alterations, additions, and changes of occupancy.
- Adopting a graded scale (good, better, best) for some scope of work items to allow review of cumulative effect.
- Removing paint color regulation. Regulating paint colors can be contentious and lead to accusations of bias or being "taste police." If there is community interest, a history of typical colors used could be included, but reconsider the requirement to use those specific colors.
- Existing new construction guidance contains requirements based on specific percentages and measurements of facade, horizontal, and vertical articulation. Consider using broader language when discussing new construction design standards (as well as design standards for additions), rather than specific percentages. This would allow for more flexibility to both design and review on a case-by-case basis depending on the particular location and surroundings.



• Existing new construction guidance reads, "The level of detailing and finish of wall facades shall be consistent on all sides of a building." Consider more flexibility for elevations not visible from the street or public right of way. This was common historically; historic buildings often feature lower levels of ornamentation on less visible elevations.

Consider adding the following:

• Guidance on substitute materials (see NPS Preservation Brief 16).



- Expanded guidance on new additions to historic buildings.
- Guidance on site design and public realm features, tailored to each district, including:
  - Building orientation and setbacks
  - Trees and other landscaping, including references to the <u>Landscaping and Tree Preservation</u> ordinance
  - Hardscaping, such as parking lots and sidewalks
  - Fences
  - Canopies and awnings
  - Lighting, which is particularly important to clarify since Dripping Springs is a designated International Dark Sky Place
  - Signage
- An expanded maintenance and repair guide organized around features, rather than general materials, to provide clearer guidance on preservation treatments and best practices. Examples of features could include:
  - Windows and Doors
  - Exterior Walls
  - Roofs, Roof Elements, and Chimneys
  - Porches

#### 1. Maintenance and Repair Guide

#### EXTERIOR WALL MATERIALS



Non-historic paint coatings and water repellent treatments are inappropriate for historic masonry



Covering historic masonry can cause damage to the underlying historic material.



appropriate, compatible mortar.

Exterior walls may be constructed of or clad in durable materials such as natural or manufactured masonry, wood, stucco, asbestos, or even metal. Regular maintenance of historic building materials is essential to long-term preservation. When possible, these materials should be repaired in-kind, with a material that is similar in look and composition, rather than replaced when damaged or deteriorated.

#### MASONRY

Masonry refers to a type of building construction that consists of separate, individual units laid in rows, stacked on top of one another, and held together by mortar (a mixture of water, sand or gravel, and cement or lime). It can be structural or decorative. Masonry can be natural, such as limestone or granite, or it can be manmade, such as brick or concrete blocks. When maintained properly, masonry is a durable material; however, inappropriate repair, mortar, or cleaning can rapidly deteriorate the material.

#### MAINTAINING EXTERIOR MASONRY

- Do not paint historic masonry, and avoid applying water-repellent coatings or sealants.
- Historic masonry should not be coated or covered with any additional materials.
- Repoint missing or deteriorated masonry joints with a mortar that matches the historic in strength, composition, color, and texture, per guidance in National Park Service Preservation Brief #2 (see Additional Resources on page #). It should look the same as the existing mortar and be as soft or softer than original.
- Never use Portland cement to patch or repoint historic masonry as it is too hard and can damage the historic material.
- If any masonry units need to be replaced, the replacement material should match existing historic in size, color, texture, and composition.

Maintenance and Repair Guide Excerpt from the Wimberley Design Guidelines, prepared by Post Oak




• An inventory table of historic resources as well as current and historic photos that property owners can reference when planning projects.

Use the chart on the following pages to determine if a building in the Heritage District is contributing or non-contributing to the District. Each resource has an individual page with A current photo of the resource and a historic photo, if available. Additional historic photos of the resource may be available in Appendix 5.

	PILOT POINT RESOURCE INVENTORY							
	AREA 1							
#	Address	Parcel #	Year Built	Style/Form	Historic/Current Function	C/NC		
1	100 N Washington	39436	1896	Eclectic 2-part commercial block	Historic: Housed the Farmers and Merchants Bank until 1929 and never reopened as a bank. Current: Residence on second story	с		
2	102 N Washington	39439	c. 1920	1-part commercial block	Historic: First identified as a storage room/warehouse (1921 Sanborn map) by 1940 it housed an undertaker. Current: Vacant	с		
3	106 N Washington	39438	c. 1920	1-part commercial block	Historic: Identified as a photographer's studio (1921 Sanborn map) and store (1940). Current: Vacant	с		
4	112-114 W Main	39405, 39404	1872; add. c. 1920	Italianate 2-part commercial block	Historic: Sanborn maps from 1891 through 1940 identify the storefront occupants as a grocer (114) and drugstore (112), while the upper floor served as a fraternal hall. Current: 112-Private Residence; 114-Purple Door Day Spa	с		
5	110 W Main	39403	c. 1890	1-part commercial block	Historic: This building housed the original post office and a variety of retail establishments throughout the years. Current: Pilot Point Coffee House	с		

#### Resource 1

Downtown Heritage District Resources | Area 1



100 NORTH WASHINGTON Parcel #: 39436 Year Built: 1896 Style/Form: Eclectic, 2-part commercial block C/NC: Contributing

Historic function: Housed the Farmers and Merchants Bank until 1929 and never reopened as a bank. Current function: Residence on second story Current conditions: Largely unchanged since original construction. Unpainted stone exterior. Retains historic wood windows with leaded glass transoms and decorative first-story grills.

> Resource Inventory Excerpts from the Pilot Point Design Guidelines, prepared by Post Oak

Consider combining and reorganizing the Design Guidelines and Vision Statements to create a more user-friendly document.



- Create one document with standalone chapters that property owners and commission members can reference as needed. Examples of standalone chapters could include:
  - Design Review Process
  - History of Dripping Springs
  - Existing Character of Dripping Springs Historic Districts
  - Guidelines to Retain and Preserve Existing Features
  - Separate chapters for each historic district with topics tailored to each district's unique character, including Design Goals, Landscaping Design, Site Design, and Design of New Buildings and Additions
  - Demolitions
  - Lighting
  - Signage
- Attach appendices to provide further in-depth information without overwhelming the main chapters. Appendices could include:
  - Secretary of the Interior's Standards
  - Relevant National Park Service Preservation Briefs
  - Maintenance and Repair Guides
  - Grant and Incentive Resources
  - Inventory table of historic resources with current and historic photographs
- Include graphics and photographs throughout to create a more visual and easily digestible document.

Consider providing the Dripping Springs Historic Preservation Commission with the opportunity to receive formal training. It can be beneficial for Historic Preservation Commissions to attend occasional commission trainings, especially as they gain new members or adopt new ordinances and guidelines. Lead by qualified preservation professionals, trainings educate commission members on regulatory procedures and best practices for the stewardship of historic resources.

The National Alliance of Preservation Commissions offers a <u>training program</u>, and Post Oak provides training services as well.

## Future Survey and/or Designation Opportunities

Previous survey efforts include an overall survey of historic resources within Dripping Springs performed by Hardy Heck Moore (HHM) in 1988 and a resurvey of the Old Fitzhugh Road district and an assessment of potential historic districts in Dripping Springs performed by Roark-Foster Consulting (RFC) in 2014. The Mercer Street Historic District was designated as a local historic district in 2007 and listed in the National Register of Historic Places in 2013. The current Old Fitzhugh Road, Mercer Street, and Hays Street Historic Overlay Districts were approved by the City of Dripping Springs in 2015.

The following analysis and recommendations are based on previous survey efforts, research using historic and current maps and county assessor data, and an assessment of current conditions through a windshield-level survey of districts and resources within Dripping Springs.

#### Mercer Street Historic District

The Mercer Street Historic District represents the most intact historic district of Dripping Springs with buildings that are characteristic of the unique architectural styles, building techniques, and historic uses of early to mid-20th-century development in Dripping Springs. Mercer Street Historic District is both a local historic district (LHD) as well as a National Register Historic District (NRHD).

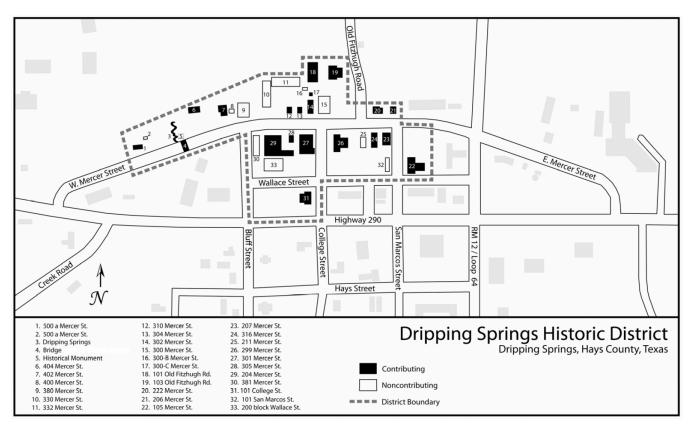
The NRHD boundary is concentrated to contain a majority of contributing resources and also captures all historic resources identified in previous surveys. The LHD boundary extends beyond the NRHD boundary and includes the majority of the commercial district footprint that historically existed, including areas to the east of Ranch Road 12



and to the west of Bluff Street that no longer contain extant historic resources. This allows the City to preserve and manage the character of the larger historic commercial district through the use of design guidelines. The LHD boundary and historic overlay district could potentially be extended to include the area bordered by Wallace Street, US-290, Ranch Road 12, and College Street, but otherwise the existing NRHD and LHD boundaries are logical.



City of Dripping Springs Historic Overlay Districts Zoning Map



Mercer Street National Register Historic District Boundary Map from the National Register of Historic Places Registration Form

#### Old Fitzhugh Road Historic District

Both the 1988 HHM and 2014 RFC surveys of the Old Fitzhugh Road Historic District documented a neighborhood with a high concentration of historic-age properties that retain integrity. The 2014 RFC survey notes that the Ranch Road 12 bypass led to increased development in the Old Fitzhugh Road district since the 1988 HHM survey, primarily in the eastern half of the district on properties oriented toward both Old Fitzhugh Road and Ranch Road 12. This trend has continued with further development since 2014.



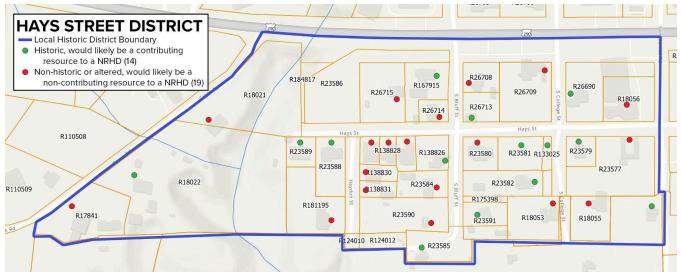
As part of this current agreement between Post Oak and the City of Dripping Springs, a new historic resources survey report (HRSR) has been produced for the Old Fitzhugh Road Historic District. In-depth analysis of the Old Fitzhugh Road Historic District is detailed in the HRSR.

#### Hays Street Historic District

The Hays Street district is a residential neighborhood that represents one of the city's earliest phases of planning and development. The construction of US-290 isolated the Hays Street district from the Mercer Street commercial district to the north, but the historic Hays Street neighborhood grid itself remains largely intact. The Hays Street Historic District is currently a local historic district (LHD).

The 2014 RFC survey identified 14 historic-age dwellings in the immediate Hays Street neighborhood as well as three properties along the east side of Creek Road that could potentially qualify as contributing elements of a possible historic district (the LHD boundary contains these resources). However, an increasing amount of infill and alterations in recent years have compromised the overall historic integrity of the district. A windshield survey of the district and research using maps and county assessor data revealed 14 resources that would likely be contributing resources to a National Register Historic District and 19 resources that are either non-historic infill or that have been altered and no longer retain sufficient historic integrity (see map below). Likely contributing and non-contributing resources are also scattered throughout the district with no clear concentration of contributing resources.

Because the historic integrity of the overall district has been compromised and resources within the district no longer reach the threshold of fifty percent contributing, it is most likely that the Hays Street Historic District would not be eligible for listing in the National Register of Historic Places.



Map of the Hays Street District showing likely contributing and non-contributing resources Base map from Hays County GIS

#### Individual Resources

Preliminary assessment based on review of previous survey efforts and a windshield survey suggests that some resources may be eligible for individual listing, either at the state or federal level. Below are resources located within the Hays Street Historic District. Additional resources within the Old Fitzhugh Road Historic District are detailed in the HRSR.

Jones House



The Jones House, located within the Hays Street Historic District at 200 Bluff Street, may be individually eligible at the state or federal level as a local example of late nineteenth century residential architecture. While it has lost original integrity of setting as a farmstead surrounded by agricultural land, it otherwise retains good integrity.



Jones House Google Street View 2023

#### Will Crow House

The Will Crow House, located within the Hays Street Historic District at 103 Creek Road, may be individually eligible at the state or federal level as a local example of 1930s field-stone bungalow architecture and for its association with the Milk House Springs.



Will Crow House Google Street View 2022



#### Roadmap

The below table describes potential future scopes of work that may be undertaken by the City of Dripping Springs pursuant to the recommendations above. These are listed in somewhat chronological order but some items may overlap.

Scope of Work	Goals	Timeline for Completion
Commission Training	Ensure that preservation commission is following best practices when engaged in performance review	1 month
Administrative Audit of local preservation	Evaluate effectiveness of current preservation program and make recommendations for updates to ordinance and/or implementation manual	6 months w/12 month follow up
Potential small NRHD within existing Old Fitzhugh LHD	Opportunity for historic tax credits for NR-listed properties	12 months
Submit Determinations of Eligibility for potential individual NR listings	Opportunity for historic tax credits for NR-listed properties	12 months
Update Design Guidelines for all LHDs	Provide clarity, more user-friendly document	12-18 months w/12 month follow up

Appendix E: Inventory Forms



Old Fitzhugh Road Historic District

Post Oak Preservation Solutions | Surveyed 2024

#### **IDENTIFICATION**

ADDRESS 775 Old Fitzhugh Road		
CITY/TOWN Dripping Springs		
COUNTY Hays	STATE TX	
HISTORIC NAME Davidson Hous	e	
CURRENT NAME n/a		
LAT 30.200535	LONG -98.088359	
PARCEL# RT110501		
LEGAL DESCRIPTION THE DORIS BREED DAVIDSON SUB, ACRES		
2.06, (0.82 AC HS)		
OWNER NAME Kroll, Mickey Davidson		
OWNER ADDRESS 775 Old Fitzh	ugh Rd	
Dripping Sprin	ngs, TX 78620	



HISTORIC USE Domestic / Single Dwelling

CURRENT USE Domestic / Single Dwelling

ARCHITECTURAL INFORMATION		
	ACREAGE 2.06	
ARCHITECTURAL STYLE(S) Ranch		
NO. OF STORIES 1	PLAN T-plan	
ROOF TYPE Cross gable	ROOF MATERIAL Asphalt shingle	
WALL CLADDING Cut limestone	WINDOWS Historic Replacement	
WINDOW MATERIAL/CONFIGURATION Aluminum frame, do	uble-hung, horizontal 2/2	
FRONT PORCH TYPE/PLACEMENT None		
CHARACTER-DEFINING FEATURES Cut limestone chimney n	ear center of roof	
LANDSCAPE FEATURES The building sits near the middle of the	ne parcel. A gravel drive provides access from the road. Grass, trees, and	
shrubs cover the remainder of the parcel.		
<b>NOTES</b> Primary elevation faces north, toward the driveway. East elevation faces Old Fitzhugh Road.		

DISTRICT PERIOD OF SIGNIFICANCE 1881-1970

#### **ARCHITECTURAL HISTORY**

CONSTRUCTION DATE c. 1970

MOVED No Yes, Date

**HISTORIC CONTEXT** Unnamed source in Dripping Springs library files states that the house burned in 1969 and was rebuilt in 1970. Roark states 1965 (Roark), CAD lists 1976 with 2008 carport (CAD). Property originally belonged to Stephenson family, later the Nelson W. and Doris Breed Davidson property (1956-1980), sold to the Kroll family in the 1980s.

#### **PRIORITY ASSESSMENT**

PRIORITY High Medium Low

INTEGRITY 🛛 Location 🖾 Setting 🖾 Design 🖾 Materials 🖾 Workmanship 🖾 Feeling 🖾 Association 🗌 Not historic-age

**ALTERATIONS** Non-historic roof; c. 2008 carport addition on the west elevation.

NOTES

ENDANGERED No Yes



Google Earth 2023

1

#### PHOTOGRAPHS



View W | East elevation, facing Old Fitzhugh Road



View SW | Parcel landscape with grass, trees, and shrubs



Old Fitzhugh Road Historic District Post Oak Preservation Solutions | Surveyed 2024 Item 3.

#### **IDENTIFICATION**

ADDRESS 750 Old Fitzhugh Road		
CITY/TOWN Dripping Springs		
COUNTY Hays		STATE TX
HISTORIC NAME Mulhollen Hous	e	
CURRENT NAME Jam Boutique, O	Canyon Cycles	
LAT 30.200084	LONG -98.087	956
PARCEL# R17904		
LEGAL DESCRIPTION ABS 415 9	-2316-02-01 PHIL	IP A SMITH
SURVEY 0.754 AC GEO#90401212		
OWNER NAME Weichert Family LP		
OWNER ADDRESS 3821 Juniper	Trce, Ste 10	
Austin, TX 78	738	
		-



HISTORIC USE Domestic / Single Dwelling

CURRENT USE Commerce/ Specialty Store

CATEGORY Building Site Structure Object	ACREAGE 0.754
ARCHITECTURAL STYLE(S) Ranch	· · · ·
NO. OF STORIES 1	PLAN Rectangular
ROOF TYPE Gable	ROOF MATERIAL Corrugated metal
WALL CLADDING Vertical wood plank	WINDOWS Historic Replacement
WINDOW MATERIAL/CONFIGURATION Vinyl, combination	on of picture and single-hung 1/1
FRONT PORCH TYPE/PLACEMENT Recessed entry porch	h on east (primary) elevation
FRONT PORCH TYPE/PLACEMENT       Recessed entry porch         CHARACTER-DEFINING FEATURES       Historic decorative m	
CHARACTER-DEFINING FEATURES Historic decorative m LANDSCAPE FEATURES The building sits near the east side east and south of the building. Decorative stepped concrete parts	netal column at porch corner de of the parcel, close to Old Fitzhugh Road. Gravel parking lots are located to the arking guards sit between the building and east parking lot. A shed sits to the
CHARACTER-DEFINING FEATURES Historic decorative m	netal column at porch corner de of the parcel, close to Old Fitzhugh Road. Gravel parking lots are located to the arking guards sit between the building and east parking lot. A shed sits to the

ANCILLARY STRUCTURES No Xes Shed to the southwest of the building

#### **ARCHITECTURAL HISTORY**

CONSTRUCTION DATE c. 1960

DISTRICT PERIOD OF SIGNIFICANCE 1881-1970

MOVED No Yes, Date

**HISTORIC CONTEXT** Early property owners include T.L. Maxey (1940s), Mavel Herwig (late 1950s), and D.R. Mulhollen (1960-1992). Unnamed source in Dripping Springs library files states Mulhollen House built in the late 1950s. Waits and Roark give construction date of 1960, when D.R. Mulhollen purchased the property. Converted to commercial use c. 2016.

#### **PRIORITY ASSESSMENT**

PRIORITY High Medium Low
INTEGRITY Accation Setting Design Materials Workmanship Feeling Association Not historic-age
ALTERATIONS Non-historic roof; c. 2007 rear porch; c. 2016 siding; c. 2016 windows; c. 2016 entry doors; c. 2016 altered garage.
NOTES The building has been substantially altered and no longer reads as a historic residential dwelling. Gravel parking lots detract from
integrity of setting and the feeling/association of a rural landscape.

#### ENDANGERED No Yes



Google Earth 2023

Α

#### PHOTOGRAPHS



View W | East (primary) elevation and east parking lot




View NE | South elevation and south parking lot

В

ONSTRUCTION DATE c. 2021
STORIC USE n/a; not historic-age
<b>KTERIOR WALL CLADDING</b> Vertical wood plank
DOF MATERIAL Corrugated metal
( (

PRIORITY ASSESSMENT
PRIORITY High Medium Low
INTEGRITY Location Setting Design Materials Workmanship Feeling Association Not historic-age
ALTERATIONS Not historic-age; no alterations noted.
NOTES

### PHOTOGRAPH



View NE | South elevation



Old Fitzhugh Road Historic District

Post Oak Preservation Solutions | Surveyed 2024

Item 3.

#### **IDENTIFICATION**

ADDRESS 28465 RR 12		
CITY/TOWN Dripping Springs		
COUNTY Hays	STATE TX	
HISTORIC NAME Dupuy House	!	
CURRENT NAME n/a		
LAT 30.199986	LONG -98.087345	
PARCEL# R17938	1	
LEGAL DESCRIPTION ABS 415 9	9-2316-01-04 PHILIP A SMITH	
SURVEY 0.29 AC		
OWNER NAME Moody, Marie M		
OWNER ADDRESS 2 Scarlet Rdg	]	
Austin, TX 78	3737	



HISTORIC USE Domestic / Single Dwelling

CURRENT USE Health Care / Medical Office

GORY Building Site Structure Object   HITECTURAL STYLE(S) Ranch DF STORIES 1 F TYPE Cross gable L CLADDING Stacked limestone, vertical wood plank DOW MATERIAL/CONFIGURATION Vinyl, simulated 6/6 NT PORCH TYPE/PLACEMENT n/a	ACREAGE 0.29         PLAN T-plan         ROOF MATERIAL Asphalt shingle         WINDOWS Historic Replacement	
DF STORIES 1         F TYPE Cross gable         L CLADDING Stacked limestone, vertical wood plank         DOW MATERIAL/CONFIGURATION Vinyl, simulated 6/6	ROOF MATERIAL Asphalt shingle	
F TYPE Cross gable  CLADDING Stacked limestone, vertical wood plank  DOW MATERIAL/CONFIGURATION Vinyl, simulated 6/6	ROOF MATERIAL Asphalt shingle	
L CLADDING Stacked limestone, vertical wood plank DOW MATERIAL/CONFIGURATION Vinyl, simulated 6/6		
DOW MATERIAL/CONFIGURATION Vinyl, simulated 6/6	WINDOWS Historic Replacement	
	·	
IT PORCH TYPE/PLACEMENT n/a		
IT PORCH TYPE/PLACEMENT n/a		
CHARACTER-DEFINING FEATURES Stacked limestone chimney on west (rear) elevation		
CHARACTER-DEFINING FEATORES Stacked innestone chiminey on west (rear) elevation		
<b>SCAPE FEATURES</b> The building sits near the east side of the	he parcel closer to RR12. An asphalt curb cut and truncated drive provides	
access from RR 12 to dirt parking along the east side of the parcel. A shed sits near the southwest corner of the building, and a stacked		
limestone fire pit sits near the northwest corner of the building. Grass, trees, and shrubs cover the remainder of the parcel. Wood privacy fences		
one fire pit sits near the northwest corner of the building. Grass,	s, trees, and shrubs cover the remainder of the parcel. Wood privacy fences	

ANCILLARY STRUCTURES No Yes Shed near southwest corner of the building

#### **ARCHITECTURAL HISTORY**

CONSTRUCTION DATE c. 1970

DISTRICT PERIOD OF SIGNIFICANCE 1881-1970

**MOVED** No Yes, Date

HISTORIC CONTEXT Originally part of the Nelson M. Davidson property, later conveyed to James R. Hall. Previous owners include L.E. and Mary Dupuy (1970s), Don Dupuy (1980), Lowie Edward Walker and Sherly Elayne Walker (1980-1984), sold to Steve and Kay Carter in 1984.

# **PRIORITY ASSESSMENT PRIORITY** High Medium Low INTEGRITY XLocation XSetting Design Materials Workmanship XFeeling Association Not historic-age ALTERATIONS Non-historic windows; c. 2023 wooden pergola added to the west (rear) elevation. NOTES ENDANGERED No Yes



Google Earth 2023

#### PHOTOGRAPHS



View NW | West (primary) elevation facing RR 12



View SE | North and east (rear) elevations

Item 3.

В

ANCILLARY STRUCTURE #5B	
CATEGORY Building Site Structure Object	CONSTRUCTION DATE Unknown, likely not historic-age
CURRENT USE Shed	HISTORIC USE Likely not historic-age
NO. OF STORIES 1	EXTERIOR WALL CLADDING Vertical wood plank
ROOF TYPE Gable	ROOF MATERIAL Asphalt shingle
NOTES	

PRIORITY ASSESSMENT
PRIORITY High Medium Low
INTEGRITYLocationSettingDesignMaterialsWorkmanshipFeelingAssociation &_Not historic-age
ALTERATIONS Not historic-age; no alterations noted.
NOTES

#### PHOTOGRAPH



View SE | North and east (rear) elevations



Old Fitzhugh Road Historic District

Post Oak Preservation Solutions | Surveyed 2024

Item 3.

#### **IDENTIFICATION**

ADDRESS 28101 RR 12	
CITY/TOWN Dripping Springs	
COUNTY Hays	STATE TX
HISTORIC NAME n/a	
CURRENT NAME Sunday Booksh	ор
LAT 30.199564	LONG -98.087335
PARCEL# R17936	
LEGAL DESCRIPTION A0415 PH	LIP A SMITH SURVEY, ACRES 0.35
OWNER NAME Frechette Holding	s LLC
OWNER ADDRESS 8504 Bear Cr	eek Dr
Austin, TX 78	737

 HISTORIC USE
 Domestic / Single Dwelling

 CURRENT USE
 Commerce/ Specialty Store

ARCHITECTURAL INFORMATION			
CATEGORY Building Site Structure Object	ACREAGE 0.35		
ARCHITECTURAL STYLE(S) National Folk — Gable-Front-&-Wing	]		
NO. OF STORIES 1	PLAN Compound T-plan with wing		
ROOF TYPE Cross gable	ROOF MATERIAL Standing-seam metal		
WALL CLADDING Wood clapboard         WINDOWS Historic Replacement			
WINDOW MATERIAL/CONFIGURATION Wood sash, double-hung, 2/2			
FRONT PORCH TYPE/PLACEMENT Non-historic one-half east elevation porch, non-historic L-shaped west elevation porch			
CHARACTER-DEFINING FEATURES Gable returns, simple corner pilasters			
LANDSCAPE FEATURES The building sits near the middle of the parcel. A gravel drive/parking lot extends along the south side of the			
parcel and extends between RR 12 and Old Fitzhugh Road. Grass and trees cover the remainder of the parcel.			
NOTES Concrete foundation dates to c. 2016, after the building was moved. Converted to commercial use c. 2015. Faces RR 12.			

6

#### **ARCHITECTURAL HISTORY**

CONSTRUCTION DATE 1907	DISTRICT PERIOD OF SIGNIFICANCE 1881-1970

#### MOVED No Yes, Date c. 2015

**HISTORIC CONTEXT** Originally part of the Nelson M. Davidson property, later conveyed to James R. Hall. Previous owners include CB and Mary Blowers (1971-2010), Voorheis Family Trust (2010), and Alisa Naumann (2014-2017). The current building was moved to this location ca. 2015 from Rainey Street in Austin. CAD lists the construction date as 1907.

#### **PRIORITY ASSESSMENT**

PRIORITY High Medium Low
INTEGRITY Location Setting Design Materials Workmanship Feeling Association Not historic-age
ALTERATIONS C. 2015, moved from original location on Rainey Street in Austin; c. 2016, concrete foundation and east/west elevation
porches added.
<b>NOTES</b> Moved outside the period of significance.



Google Earth 2023

6

#### PHOTOGRAPHS



View NE | West elevation facing Old Fitzhugh Road



View NW | East (primary) and south elevations



Old Fitzhugh Road Historic District

Post Oak Preservation Solutions | Surveyed 2024

Item 3.

#### **IDENTIFICATION**

ADDRESS 730 Old Fitzhugh Road	, 801 Old Fitzhugl	n Road	Ser. 3
CITY/TOWN Dripping Springs			
COUNTY Hays STATE TX			
HISTORIC NAME William Roberts	House		
CURRENT NAME n/a			
LAT 30.199535	LONG -98.087	7931	
PARCEL# R17905, R17906		- Can	
LEGAL DESCRIPTION A0415 PH	ILIP A SMITH SU	RVEY, ACRES 1.00,	
A0415 PHILIP A SMITH SURVEY, AC	RES 0.32		
OWNER NAME Katter LLC			
OWNER ADDRESS 130 Dream Lr	1		and the second second
Concord, VT	05824-9697		
HISTORIC USE Domestic / Single	Dwelling		1



CURRENT USE Domestic / Single Dwelling

ATEGORY Building Site Structure Object	
ARCHITECTURAL STYLE(S) Vernacular Craftsman	
NO. OF STORIES 1 PLAN Rectangular	
ROOF TYPE Gable	<b>ROOF MATERIAL</b> Standing-seam metal, corrugated metal on porch
WALL CLADDING Asbestos shingle       WINDOWS Historic Replacement	
WINDOW MATERIAL/CONFIGURATION Wood sash, doub	le-hung, 4/4
FRONT PORCH TYPE/PLACEMENT Full front porch with fro	ont gable roof, square wood columns, and concrete slab base.
CHARACTER-DEFINING FEATURES Minimal detailing, exp LANDSCAPE FEATURES The building sits near the east side located between the building and the road. A garage sits to the	osed rafter tails e of the parcel, close to Old Fitzhugh Road. A gravel-covered parking area is north of the building and a second dwelling sits to the south. A gravel drive
CHARACTER-DEFINING FEATURES Minimal detailing, exp LANDSCAPE FEATURES The building sits near the east side	osed rafter tails e of the parcel, close to Old Fitzhugh Road. A gravel-covered parking area is north of the building and a second dwelling sits to the south. A gravel drive
CHARACTER-DEFINING FEATURES Minimal detailing, exp LANDSCAPE FEATURES The building sits near the east side located between the building and the road. A garage sits to the	osed rafter tails e of the parcel, close to Old Fitzhugh Road. A gravel-covered parking area is north of the building and a second dwelling sits to the south. A gravel drive
<b>CHARACTER-DEFINING FEATURES</b> Minimal detailing, exp <b>LANDSCAPE FEATURES</b> The building sits near the east side located between the building and the road. A garage sits to the extends through the parcel leading to 731 Old Fitzhugh Road. Gr	osed rafter tails e of the parcel, close to Old Fitzhugh Road. A gravel-covered parking area is north of the building and a second dwelling sits to the south. A gravel drive
<b>CHARACTER-DEFINING FEATURES</b> Minimal detailing, exp <b>LANDSCAPE FEATURES</b> The building sits near the east side located between the building and the road. A garage sits to the extends through the parcel leading to 731 Old Fitzhugh Road. Gr	osed rafter tails e of the parcel, close to Old Fitzhugh Road. A gravel-covered parking area is north of the building and a second dwelling sits to the south. A gravel drive
<b>CHARACTER-DEFINING FEATURES</b> Minimal detailing, exp <b>LANDSCAPE FEATURES</b> The building sits near the east side located between the building and the road. A garage sits to the extends through the parcel leading to 731 Old Fitzhugh Road. Gr	osed rafter tails e of the parcel, close to Old Fitzhugh Road. A gravel-covered parking area is north of the building and a second dwelling sits to the south. A gravel drive

#### **ARCHITECTURAL HISTORY**

CONSTRUCTION DATE c. 1945

DISTRICT PERIOD OF SIGNIFICANCE 1881-1970

#### MOVED No Yes, Date

**HISTORIC CONTEXT** This property encompasses portions of two lots originally part of P.L. Turner landholdings. This portion of the lot contains the William Allison Roberts House, likely constructed 1945 when the Roberts purchased the property from Turner. Remained in the Roberts family until it was sold to Leslie Renfro in 2011.

#### **PRIORITY ASSESSMENT**

PRIORITY High Medium Low
INTEGRITY 🖾 Location 🖾 Setting 🖾 Design 🖾 Materials 🖾 Workmanship 🖾 Feeling 🖾 Association 🗌 Not historic-age
ALTERATIONS Non-original roof; non-original porch posts; c. 2019 entry doors.
NOTES



Google Earth 2023

#### PHOTOGRAPHS



View SW | North and west (primary) elevations



View NW | West (primary) and south elevations

OLD FITZHUGH ROAD HISTORIC DISTRICT | RESOL

В


ANCILLARY STRUCTURE #/B	
CATEGORY Building Site Structure Object	CONSTRUCTION DATE c. 1945
CURRENT USE Garage	HISTORIC USE Garage
NO. OF STORIES 1	EXTERIOR WALL CLADDING Corrugated metal
ROOF TYPE Gable	ROOF MATERIAL Corrugated metal
NOTES Likely constructed at the same time as the main building. Per	material cladding, and doors appear to be replacements

Root material, cladding, and doors appear to be replacements. he time as the main building.

#### **PRIORITY ASSESSMENT**

PRIORITY High Medium Low
INTEGRITY 🛛 Location 🖾 Setting 🖾 Design 🗋 Materials 🖾 Workmanship 🖾 Feeling 🖾 Association 🗋 Not historic-age
ALTERATIONS Non-original roof; non-original siding; non-original doors.
NOTES
NOTES

#### PHOTOGRAPH



View SW | North and west elevations

OLD FITZHUGH ROAD HISTORIC DISTRICT | RESOU

#### **ANCILLARY STRUCTURE #7C**

CATEGORY Building Site Structure Object	CONSTRUCTION DATE c. 1940
CURRENT USE Domestic / Single Dwelling	HISTORIC USE Domestic / Single Dwelling
NO. OF STORIES 1	EXTERIOR WALL CLADDING Stucco
ROOF TYPE Front gable	ROOF MATERIAL Corrugated metal

**NOTES** This was likely the original home of Wade and Velma Turner. Wade was a local stonemason. Noah Edwards purchased a larger tract of land from E.O Wiley . Jr. in 1959 that included this parcel. In 1960 Lupe and Aggie Lerma purchased the lot with the small house from Noah Edwards. They sold property to Benito F. Garza in 1978. Garza's son Ramiro "Ramsey" purchased it in 1997.

#### PRIORITY ASSESSMENT

PRIORITY High Medium Low

INTEGRITY Scottion Setting Design Materials Workmanship Feeling Association Not historic-age

**ALTERATIONS** Likely non-original siding; likely non-original porch posts.

NOTES

ENDANGERED No Yes

#### PHOTOGRAPH





Old Fitzhugh Road Historic District

Post Oak Preservation Solutions | Surveyed 2024

Item 3.

#### **IDENTIFICATION**

CURRENT USE Domestic / Single Dwelling

ADDRESS 650 Old Fitzhugh Road	, 28109 RR 12		
CITY/TOWN Dripping Springs			
COUNTY Hays		STATE TX	
HISTORIC NAME n/a	I		
CURRENT NAME n/a			
LAT 30.199283	LAT 30.199283 LONG -98.087581		
PARCEL# R17935			
LEGAL DESCRIPTION ABS 415 9	-2316-01-07 PHILI	P A SMITH	
SURVEY 0.30 AC GEO#90401244			<b>100</b>
OWNER NAME Ziegler, Cari & Ker	1		De la companya de la
OWNER ADDRESS PO Box 799			and the second second
Dripping Sprin	ngs, TX 78620		
HISTORIC USE Domestic / Single	Dwelling		

 ARCHITECTURAL INFORMATION

 CATEGORY Building Site Structure Object
 ACREAGE 0.3

 ARCHITECTURAL STYLE(S) National Folk, Hall-&-Parlor

 NO. OF STORIES 1
 PLAN Rectangular

 ROOF TYPE Side gable
 ROOF MATERIAL Standing-seam metal

 WALL CLADDING Wooden clapboard
 WINDOWS Historic Replacement

**WINDOW MATERIAL/CONFIGURATION** Some historic wood sash, double-hung, 6/4 with non-historic aluminum frame storms. Some nonhistoric vinyl frame, single sash, single lite. Building retains historic wood window surrounds.

**FRONT PORCH TYPE/PLACEMENT** The front porch roof extends across the full west (primary) elevation, supported by log posts. A nonhistoric wood stoop with wood railings extends from the primary entrance behind the log posts.

CHARACTER-DEFINING FEATURES Wood door and window surrounds

**LANDSCAPE FEATURES** The main building sits near the west side of the parcel. The parcel slopes slightly toward OFR. Non-original brick masonry steps lead to the front stoop. A gravel drive occupies the northwest corner of the parcel. A secondary building is located to the east of the main building, oriented toward RR 12, and a gravel drive and parking lot wraps around its east and north elevations. Grass, trees, and shrubs cover the remainder of the parcel.

NOTES

**ANCILLARY STRUCTURES** No Yes Secondary building to the east of the main building, shed near the northeast corner of the main building

DISTRICT PERIOD OF SIGNIFICANCE 1881-1970

#### **ARCHITECTURAL HISTORY**

#### CONSTRUCTION DATE 1900

MOVED No Yes, Date Unknown

**HISTORIC CONTEXT** Originally part of the P.L. Turner landholdings that were later sold to C.W. Spillar (1946) and then Nelson M. Davidson (1953) and James R. Hall (1959). Later owners include George and Florence Johnson and their heirs (1971-1996), Billie Jean Parker (1996-2000), and Cheryl Elizondo (2000-2004). Building was moved to its current location.

# PRIORITY ASSESSMENT PRIORITY High Medium Low INTEGRITY Location Setting Design Materials Workmanship Feeling Association Not historic-age ALTERATIONS Some non-original windows; non-original entry door; porch has likely been altered. NOTES ENDANGERED No Yes




Google Earth 2023

#### PHOTOGRAPHS



View E | West (primary) elevation



View SE | North and west (primary elevations)

OLD FITZHUGH ROAD HISTORIC DISTRICT | RESOU

В

#### **ANCILLARY STRUCTURE #8B**

CATEGORY Building Site Structure Object	CONSTRUCTION DATE c. 1975
CURRENT USE Commerce/Trade / Specialty Store	HISTORIC USE Domestic / Single Dwelling
NO. OF STORIES 1	EXTERIOR WALL CLADDING Brick masonry
ROOF TYPE Side gable	ROOF MATERIAL Asphalt shingle
NOTES The building was constructed between 1962 and 1980, although most likely in the 1970s following the completion of the new	

alignment of RR12.

#### **PRIORITY ASSESSMENT**

PRIORITY High Medium Low
INTEGRITY Location Setting Design Materials Workmanship Feeling Association Not historic-age
ALTERATIONS Not historic-age; no alterations noted.
NOTES

#### PHOTOGRAPH



View SW | North and east (primary) elevations

Item 3.

С

ANCILLARY STRUCTURE #8C	
CATEGORY Building Site Structure Object	CONSTRUCTION DATE Unknown, likely not historic-age
CURRENT USE Shed	HISTORIC USE Likely not historic-age
NO. OF STORIES 1	EXTERIOR WALL CLADDING Vertical wood plank
ROOF TYPE Gable	ROOF MATERIAL Asphalt shingle
NOTES	

PRIORITY ASSESSMENT
PRIORITY High Medium Low
INTEGRITY Location Setting Design Materials Workmanship Feeling Association Not historic-age
ALTERATIONS Not historic-age; no alterations noted.
NOTES

## PHOTOGRAPH



View SW | North and east elevations



Old Fitzhugh Road Historic District

Post Oak Preservation Solutions | Surveyed 2024

Item 3.

#### **IDENTIFICATION**

ADDRESS 602 Old Fitzhug			
CITY/TOWN Dripping Sprin	ngs		
COUNTY Hays	9	STATE TX	
HISTORIC NAME n/a	i		
CURRENT NAME n/a			
LAT 30.198987	LONG -98.0874	98	
PARCEL# R17932			
LEGAL DESCRIPTION AB	S 415 9-2316-01-08 P A SN	/ITH SURVEY	
0.54 AC GEO#90401241;ME	ELBA A KILLGO LIFE ESTAT	TE	
OWNER NAME Hunt, Ryar	n C & Andrea L		
OWNER ADDRESS 151 Blu	le Creek Rnch		
Drippi	ng Springs, TX 78620		
HISTORIC USE Domestic /	Single Dwelling		
CURRENT USE Domestic /	/ Single Dwelling		

ARCHITECTURAL INFORMATION	
CATEGORY Building Site Structure Object	ACREAGE 0.54
ARCHITECTURAL STYLE(S) Minimal Traditional	· · · ·
NO. OF STORIES 1	PLAN U-shaped
ROOF TYPE Side gable	ROOF MATERIAL Asphalt shingle
WALL CLADDING Wood clapboard, corrugated metal	WINDOWS Historic Replacement
WINDOW MATERIAL/CONFIGURATION Historic wood sas	sh, double-hung, 6/6 on front portion; vinyl replacements on rear ell
CHARACTER-DEFINING FEATURES Exposed rafter tails, w	-gable roof, metal columns, concrete stoop vood shutters at west (primary) elevation window
CHARACTER-DEFINING FEATURES Exposed rafter tails, w	
CHARACTER-DEFINING FEATURES Exposed rafter tails, w LANDSCAPE FEATURES The building sits near the center-so the building, connecting with a gravel drive that extends betwee	wood shutters at west (primary) elevation window outh of the parcel. A concrete parking pad is located at the southeast corner of en OFR and RR 12. A wood privacy fence lines the south side of the parcel from
CHARACTER-DEFINING FEATURES Exposed rafter tails, w LANDSCAPE FEATURES The building sits near the center-so the building, connecting with a gravel drive that extends betwee	wood shutters at west (primary) elevation window outh of the parcel. A concrete parking pad is located at the southeast corner of en OFR and RR 12. A wood privacy fence lines the south side of the parcel from
<b>CHARACTER-DEFINING FEATURES</b> Exposed rafter tails, w <b>LANDSCAPE FEATURES</b> The building sits near the center-so the building, connecting with a gravel drive that extends between OFR to the concrete pad. Grass and trees cover the remainder of	wood shutters at west (primary) elevation window outh of the parcel. A concrete parking pad is located at the southeast corner of en OFR and RR 12. A wood privacy fence lines the south side of the parcel from
<b>CHARACTER-DEFINING FEATURES</b> Exposed rafter tails, w <b>LANDSCAPE FEATURES</b> The building sits near the center-so the building, connecting with a gravel drive that extends between OFR to the concrete pad. Grass and trees cover the remainder of	wood shutters at west (primary) elevation window outh of the parcel. A concrete parking pad is located at the southeast corner of en OFR and RR 12. A wood privacy fence lines the south side of the parcel from of the parcel. extends from the rear, creating an overall U-shaped plan. The ell is likely either
CHARACTER-DEFINING FEATURES Exposed rafter tails, we LANDSCAPE FEATURES The building sits near the center-so the building, connecting with a gravel drive that extends between OFR to the concrete pad. Grass and trees cover the remainder of NOTES The front portion of the building is rectangular. An ell e	wood shutters at west (primary) elevation window outh of the parcel. A concrete parking pad is located at the southeast corner en OFR and RR 12. A wood privacy fence lines the south side of the parcel fro of the parcel. extends from the rear, creating an overall U-shaped plan. The ell is likely eithe

ANCILLARY STRUCTURES No Yes

OLD FITZHUGH ROAD HISTORIC DISTRICT | RESC Item 3.

DISTRICT PERIOD OF SIGNIFICANCE 1881-1970

#### **ARCHITECTURAL HISTORY**

CONSTRUCTION DATE c. 1940

MOVED No Yes, Date c. 1960

**HISTORIC CONTEXT** Unnamed source in DS library files states house was moved from Austin 1959-1960, confirmed via aerial analysis. Roark lists the construction date as 1940, CAD lists 1950. Property originally part of the P.L. Turner, then to James R. Hall (1959). Later owners include John H. Greiner (1966-1972), Alice and A.H. Benney (1972-1986), Aileen Gillis (1986-1999), and later members of the Gillis family.

#### **PRIORITY ASSESSMENT**

**PRIORITY** High Medium Low

INTEGRITY Sctting Design Materials Workmanship Feeling Association Not historic-age

ALTERATIONS Non-original east (rear) addition; non-original siding on east (rear) addition.

**NOTES** The east addition is significant in size, but it does not overly detract from the integrity of the house, especially given its position at the rear.

#### ENDANGERED No Yes



Google Earth 2023

#### PHOTOGRAPHS



View E | West (primary) elevation



View SE | North and west (primary) elevations

9



View SW | North and east (rear) elevations





Old Fitzhugh Road Historic District

Post Oak Preservation Solutions | Surveyed 2024

Item 3.

#### **IDENTIFICATION**

CITY/TOWN Dripping Sp		
COUNTY Hays	STATE TX	
HISTORIC NAME Clowe	er House	
CURRENT NAME Tots of	n 12	
LAT 30.198618	LONG -98.087507	
PARCEL# R17933		
LEGAL DESCRIPTION	ABS 415 P A SMITH SURVEY 0.52 AC	
GEO#90401242		
OWNER NAME Rhea, N	eal & Peggy	
OWNER ADDRESS 390	1 Green Emerald Terrace	
Aus	tin, TX 78739	
HISTORIC USE Domesti	c / Single Dwelling	

ARCHITECTURAL INFORMATION	
CATEGORY Building Site Structure Object	ACREAGE 0.52
ARCHITECTURAL STYLE(S) Ranch	
NO. OF STORIES 1	PLAN Rectangular
ROOF TYPE Side gable	ROOF MATERIAL Corrugated metal
WALL CLADDING Vinyl and limestone veneer	WINDOWS Historic Replacement
WINDOW MATERIAL/CONFIGURATION Vinyl, double-hung, 1/	1
<b>FRONT PORCH TYPE/PLACEMENT</b> A non-historic canopy with elevation.	wood post supports extends over the primary entrance on the north
	a wast alouation, limestone vaneer aladding at base of exterior wells on all
elevations	e west elevation, limestone veneer cladding at base of exterior walls on all
from a gravel drive that extends between OFR and RR 12. A low lime lines the west side of the parcel atop the retaining wall as well as the	the parcel. A gravel parking lot lines the north side of the parcel, accessed estone retaining wall lines the west side of the parcel. A wood privacy fence a south side of the parcel. Tall metal fencing lines the north and east sides. Serves as playgrounds for the daycare. The property features a number of
NOTES	

O

#### **ARCHITECTURAL HISTORY**

CONSTRUCTION DATE c. 1963

DISTRICT PERIOD OF SIGNIFICANCE 1881-1970

MOVED No Yes, Date

**HISTORIC CONTEXT** James Hall sold the lot to Jonathon Clower in 1962. Clower subsequently built a house on the lot. Property reverted to Hall in 1963, was then sold to John Greiner in 1965, Calvin Knauth in 1966, L.D. and Mary Beth Spears in 1980, then Aileen Gillis in 1985 who converted the property to a daycare.

#### **PRIORITY ASSESSMENT**

PRIORITY High Medium Low
INTEGRITY 🖾 Location 🗍 Setting 🖾 Design 🖾 Materials 🖾 Workmanship 🗍 Feeling 🗍 Association 🗍 Not historic-age
ALTERATIONS Non-original canopy; non-original vinyl siding; non-original windows; non-original entry door.


**NOTES** Metal fencing surrounding the property and gravel covering the lawn detracts from integrity of setting and the feeling/association of a rural landscape.

#### ENDANGERED No Yes



Google Earth 2023

#### PHOTOGRAPHS



View SE | North and west elevations



View SE | North and west elevations



Old Fitzhugh Road Historic District

Post Oak Preservation Solutions | Surveyed 2024

Item 3.

#### **IDENTIFICATION**

ADDRESS 601 Old Fitzhugh Road	
CITY/TOWN Dripping Springs	
COUNTY Hays	STATE TX
HISTORIC NAME P. L. Turner House	· · · · · · · · · · · · · · · · · · ·
CURRENT NAME n/a	
LAT 30.198689 LC	<b>DNG</b> -98.088072
PARCEL# R17907	
LEGAL DESCRIPTION A0415 PHILI	P A SMITH SURVEY, ACRES
2.071	
OWNER NAME Brooks, Henry Harris	son III
OWNER ADDRESS PO Box 118	
Dripping Spring	s, TX 78620



HISTORIC USE Domestic / Single Dwelling

CURRENT USE Domestic / Single Dwelling

CATEGORY Building Site Structure Object	ACREAGE 2.071
ARCHITECTURAL STYLE(S) Vernacular Craftsman	L
NO. OF STORIES 1	PLAN Rectangular
ROOF TYPE Front gable	ROOF MATERIAL Corrugated metal
WALL CLADDING Wood clapboard, asbestos siding	WINDOWS Historic Replacement
WINDOW MATERIAL/CONFIGURATION Wood sash, dou	ble-hung, 1/1
	s the south half of the east (primary) elevation with a front gable roof, turned
<b>FRONT PORCH TYPE/PLACEMENT</b> Porch extends across wood columns, wood railing, and concrete deck.	s the south half of the east (primary) elevation with a front gable roof, turned
wood columns, wood railing, and concrete deck.	
wood columns, wood railing, and concrete deck.	
wood columns, wood railing, and concrete deck. CHARACTER-DEFINING FEATURES Eave brackets, expos	
wood columns, wood railing, and concrete deck. CHARACTER-DEFINING FEATURES Eave brackets, expose LANDSCAPE FEATURES The building sits at the east side of	sed rafter tails, turned wood porch columns
wood columns, wood railing, and concrete deck. CHARACTER-DEFINING FEATURES Eave brackets, expose LANDSCAPE FEATURES The building sits at the east side of	sed rafter tails, turned wood porch columns of the property, near OFR. Gravel covers a strip along the east side of the around the building. Historic masonry gateposts stand at the southeast corner of
wood columns, wood railing, and concrete deck. CHARACTER-DEFINING FEATURES Eave brackets, expose LANDSCAPE FEATURES The building sits at the east side of property. A chainlink fence surrounds a portion of the property	sed rafter tails, turned wood porch columns of the property, near OFR. Gravel covers a strip along the east side of the around the building. Historic masonry gateposts stand at the southeast corner of

ANCILLARY STRUCTURES No Xes Shed to the west (rear) of the main building, shed to the south of the main building

Item 3.

#### **ARCHITECTURAL HISTORY**

CONSTRUCTION DATE 1921

DISTRICT PERIOD OF SIGNIFICANCE 1881-1970

#### MOVED No Yes, Date

**HISTORIC CONTEXT** The homesite of P.L. Turner, who owned the property until his death in 1956. In 1959 it appears the property was subdivided, and the lot was sold to Noah Edwards, and later Raymond and Betty Whisenant (1966). Whisenant family retained property until 2013. Historic masonry gatepost has '1937' etched into concrete curb.

#### **PRIORITY ASSESSMENT**

PRIORITY High Medium Low

INTEGRITY Accation Setting Design Materials Workmanship Feeling Association Not historic-age

**ALTERATIONS** Non-original siding; non-original entry door. Historic wood clapboards extant at porch; historic clapboards may be extant under non-original asbestos siding.

NOTES

ENDANGERED No Yes



Google Earth 2023

Α

# PHOTOGRAPHS




View W | East (front) elevation



View NW | East (front) and south elevations

Δ



View NW | 1937 date at masonry fence post

Item 3.

В

ANCILLARY STRUCTURE #11B	
CATEGORY Building Site Structure Object	CONSTRUCTION DATE c. 1930
CURRENT USE Shed	HISTORIC USE Shed
NO. OF STORIES 1	EXTERIOR WALL CLADDING Wood plank
ROOF TYPE Gable, shed	ROOF MATERIAL Corrugated metal
NOTES	

### **PRIORITY ASSESSMENT**

	cation 🛛 Setting 🖾 Design 🖾 Materials 🖾 Workmanship 🖾 Feeling 🖾 Association 🗌 Not historic-age
ALTERATIONS	bes not appear to have any substantial alterations, although siding and roof material may have been updated over time.
NOTES	
ENDANGERED	No lyres

## PHOTOGRAPH



View SW | East and north elevations

OLD FITZHUGH ROAD HISTORIC DISTRICT | RESOU

Item 3.

## **ANCILLARY STRUCTURE #11C**

CATEGORY Building Site Structure Object	CONSTRUCTION DATE c. 1930	
CURRENT USE Shed	HISTORIC USE Shed	
NO. OF STORIES 1         EXTERIOR WALL CLADDING Wood plank		
ROOF TYPE Gable, shed         ROOF MATERIAL Corrugated metal		
NOTES This apple authoritating with partially upon aloos a side ro	com appears to be one of the few remaining demostic or agricultural	

**NOTES** This gable outbuilding with partially unenclosed side room appears to be one of the few remaining domestic or agricultural outbuildings dating to the early twentieth century.

## **PRIORITY ASSESSMENT**

PRIORITY High Medium Low


INTEGRITY ALocation Setting Design Materials Workmanship Feeling Association Not historic-age

**ALTERATIONS** Does not appear to have any substantial alterations, although siding and roof material may have been updated over time.

NOTES

ENDANGERED No Yes

## PHOTOGRAPH



OLD FITZHUGH ROAD HISTORIC DISTRICT | RESOU

## **ANCILLARY STRUCTURE #11D**

CATEGORY Building Site Structure Object	CONSTRUCTION DATE c. 1960
CURRENT USE Outbuilding, possible second dwelling	HISTORIC USE Outbuilding, possible second dwelling
NO. OF STORIES 1	EXTERIOR WALL CLADDING Unknown, not visible from ROW
ROOF TYPE Gable	ROOF MATERIAL Corrugated metal

**NOTES** This building is not visible from public ROW, however, it appears to be a residence. It is likely the property formerly belonging to Antanacio Boconegra and Eriberta Garza Boconegra and Benito Falcon Garza and Florencia Cordoba Garza (per deed V184/P390), who purchased in 1960 and subsequently built a residence.

### **PRIORITY ASSESSMENT**

PRIORITY High Medium Low

INTEGRITY ALocation Setting Design Materials Workmanship Feeling Association Not historic-age

**ALTERATIONS** Unknown, not visible from public ROW. Historic aerial photographs indicate a likely addition on the east elevation.

NOTES

ENDANGERED No Yes

### PHOTOGRAPH



View Google Earth 2024 Aerial | Roof



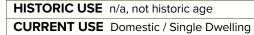
Old Fitzhugh Road Historic District

Post Oak Preservation Solutions | Surveyed 2024

Item 3.

# **IDENTIFICATION**

ADDRESS 575 Old Fitzhugh Road		
CITY/TOWN Dripping Springs		
COUNTY Hays STATE TX		
HISTORIC NAME George Fry Hor	use	
CURRENT NAME n/a		
LAT 30.198343 LONG -98.088446		
PARCEL# R17910		
LEGAL DESCRIPTION A0415 PH	ILIP A SMITH SU	RVEY, ACRES 0.50
OWNER NAME Fry, George A & C	Cherry Jane Need	ham
OWNER ADDRESS PO Box 425		
Buda, TX 786	510	



ARCHITECTURAL INFORMATION		
CATEGORY Building Site Structure Object ACREAGE 0.50		
ARCHITECTURAL STYLE(S) Minimal Traditional	<b>!</b>	
NO. OF STORIES 1	PLAN Rectangular	
ROOF TYPE Side gable	ROOF MATERIAL Corrugated metal	
WALL CLADDING Aluminum lap siding, coursed rubble	WINDOWS Historic Replacement	
limestone		
WINDOW MATERIAL/CONFIGURATION Aluminum frame,	, double-hung, 1/1	
LANDSCAPE FEATURES. The building sits near the center of	of the parcel, set back from OFR. A gravel drive extends from OFR to the	
	der of the parcel, with some mature trees between the building and OFR. A	
chainlink fence surrounds the parcel.	······································	
NOTES		
NOTES		
NOTES		

ANCILLARY STRUCTURES No Yes

2

### **ARCHITECTURAL HISTORY**

CONSTRUCTION DATE c. 1975

DISTRICT PERIOD OF SIGNIFICANCE 1881-1970

MOVED No Yes, Date

**HISTORIC CONTEXT** Originally part of the P.L. Turner landholdings, it was sold to Vanda Volmering in 1941, who built a house. In 1970 Volmering's heirs sold the Garcia family .In 1975, George A. Fry purchased the property, the original house was demolished, and a new house constructed. The Fry family still owns the home.

PRIORITY ASSESSMENT
PRIORITY High Medium Low
INTEGRITY Location Setting Design Materials Workmanship Feeling Association Not historic-age
ALTERATIONS Not historic-age; no alterations noted.
<b>NOTES</b> Although not yet 50 years old, the building retains excellent integrity from its date of construction. c. 1975.

### LOCATION MAP



Google Earth 2023

# PHOTOGRAPHS



View W | East (primary) elevation



View NW | South and east (primary) elevation



Old Fitzhugh Road Historic District

Post Oak Preservation Solutions | Surveyed 2024

Item 3.

#### **IDENTIFICATION**

<b>ADDRESS</b> 27951 RR 12			
CITY/TOWN Dripping Springs			
COUNTY Hays STATE TX		STATE TX	
HISTORIC NAME n/a			
CURRENT NAME n/a			
LAT 30.198660	LONG -98.087	7479	
<b>PARCEL#</b> R17931			
LEGAL DESCRIPTION	A0415 PHILIP A SMITH SU	JRVEY, ACRES	
0.44			
OWNER NAME Red Bu	ffalo Properties LLC		
<b>OWNER ADDRESS</b> 110	0 West Ave		
Au	stin, TX 78701		
HISTORIC USE Domes	tic / Single Dwelling		
CURRENT USE Comme	erce/Trade / Business		

ARCHITECTURAL INFORMATION		
ATEGORY Building Site Structure Object ACREAGE 0.44		
ARCHITECTURAL STYLE(S) Craftsman		
O. OF STORIES 1.5 PLAN Rectangular		
ROOF TYPE Front gable	ROOF MATERIAL Asphalt shingle	
WALL CLADDING Wood clapboard         WINDOWS Historic Replacement		
WINDOW MATERIAL/CONFIGURATION Wood sash, double-hu	ng, 1/1, majority paired; Wood frame, single sash, multi-lite window in west	
(primary) gable		
FRONT PORCH TYPE/PLACEMENT Recessed front porch at not	rtheast corner with corner wood column	
CHARACTER-DEFINING FEATURES Eave brackets, exposed raf	ter tails	
LANDSCAPE FEATURES The building sits near the center of the	parcel along the south side. A dirt/gravel drive extends along the north	
side of the parcel between OFR and RR 12 with a dirt/gravel parking I remainder of the parcel with some mature trees.	ot directly to the east (front) of the building. Grassy lawn covers the	
<b>NOTES</b> The building fronts RR 12.		

ANCILLARY STRUCTURES No Yes

## **ARCHITECTURAL HISTORY**

CONSTRUCTION DATE c. 1925

DISTRICT PERIOD OF SIGNIFICANCE 1881-1970

MOVED No Yes, Date c. 1970

**HISTORIC CONTEXT** This building does not appear on the 1962 aerial in this location and was likely moved prior to 1983. Previous owners of the property include Fred and Betty Garnett (1969-1971), Lewis C. and Oralia Cruz (1971-1979), and Fay and Zelma F. Jones (1979-2002). Converted to commercial use c. 2021.

#### **PRIORITY ASSESSMENT**

PRIORITY High Medium Low

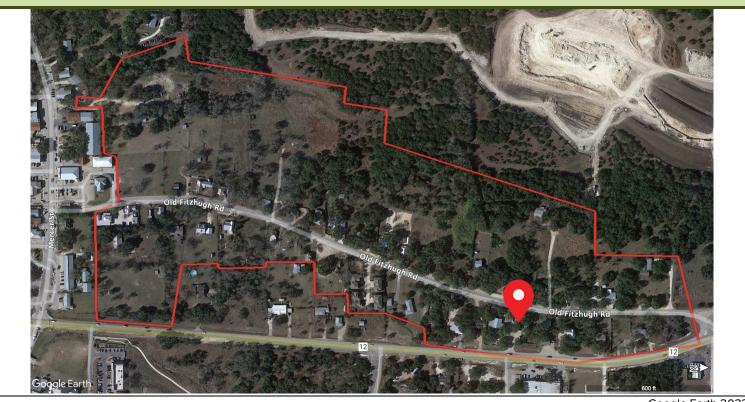
INTEGRITY Location Setting Design Materials Workmanship Feeling Association Not historic-age

**ALTERATIONS** C. 2022, ramp with wood/composite decking and metal railings added along the north elevation leading to the front porch/primary entrance; front entrance appears to have been replaced.

**NOTES** A gravel parking lot covers a significant portion of the parcel to the east of the building, which somewhat detracts from integrity of setting and the feeling/association of a rural landscape.

### ENDANGERED No Yes

#### LOCATION MAP



Google Earth 2023

4

## PHOTOGRAPHS



View W | East (primary) elevation



View SE | North and west (rear) elevations



Old Fitzhugh Road Historic District

Post Oak Preservation Solutions | Surveyed 2024

Item 3.

### **IDENTIFICATION**

ADDRESS 700 Old Fitzhugh Road	d / 27951 RR 12	
CITY/TOWN Dripping Springs		
COUNTY Hays STATE TX		STATE TX
HISTORIC NAME n/a		
CURRENT NAME Rustic Roots S	alon, BeneVita A	Aesthetics and
Wellness		
LAT 30.198101 LONG -98.087469		
PARCEL# R17929		
LEGAL DESCRIPTION ABS 0415	5 P A SMITH SU	RVEY 0.46 AC
GEO#90401238		
OWNER NAME Napiorkowski Ca	rrie LLC	
OWNER ADDRESS 14909 Fitzhu	ıgh Rd, Unit B	
Austin, TX 7	8736	
	<b>-</b>	



HISTORIC USE Domestic / Single Dwelling

CURRENT USE Commerce/ Specialty Store

CATEGORY Building Site Structure Object	ACREAGE 0.46	
ARCHITECTURAL STYLE(S) Ranch		
NO. OF STORIES 1	PLAN Rectangular	
ROOF TYPE Side gable	ROOF MATERIAL Corrugated metal	
WALL CLADDING         Wood plank and coursed rubble limestone         WINDOWS         Historic         Replacement		
WINDOW MATERIAL/CONFIGURATION Vinyl frame, double-h	ung, 4/4, 6/6, 1/1	

wood railings

CHARACTER-DEFINING FEATURES Coursed rubble limestone cladding, coursed rubble limestone chimney on south elevation

**LANDSCAPE FEATURES** The building sits near the center of the parcel, slightly closer to RR 12. Gravel parking lots sit to the east and west of the building, and a gravel drive extends along the south and east sides of the parcel, connecting the parking lots and OFR to RR 12. Grassy lawn and scattered trees cover the remainder of the parcel. A wood privacy fence extends along the south side of the parcel.

NOTES The historic primary elevation faces OFR. The building currently has acting primary entrances facing both OFR and RR 12.

ANCILLARY STRUCTURES No Yes

### **ARCHITECTURAL HISTORY**

CONSTRUCTION DATE c. 1965

DISTRICT PERIOD OF SIGNIFICANCE 1881-1970

MOVED No Yes, Date

**HISTORIC CONTEXT** Originall constructed as a dwelling. T.B. Porter purchased from James Hall in 1973, sold to Alfred and Carol Chance that year. United Methodist Church purchased in 1975, then sold to Daisy Binkley in 1979. Juanita and Douglas Jernigan purchased in 1980, then sold to Carl Ann and Joseph R Felkel in 1993. Converted to commercial use c. 2019.

#### **PRIORITY ASSESSMENT**

**PRIORITY** High Medium Low

INTEGRITY Accation Setting Design Materials Workmanship Feeling Association Not historic-age

**ALTERATIONS** C. 2019, east (rear) elevation garage doors removed and rear porch with secondary entrance added; non-original windows; non-original entry doors.

**NOTES** A gravel drive and parking lots cover a significant portion of the parcel, which detracts from integrity of setting and the feeling/association of a rural landscape.

### ENDANGERED No Yes

#### **LOCATION MAP**



Google Earth 2023

5

## PHOTOGRAPHS



View E | West elevation



View W | East elevation



Old Fitzhugh Road Historic District

Post Oak Preservation Solutions | Surveyed 2024

Item 3.

### **IDENTIFICATION**

CITY/TOWN Dripping Spring	gs	
COUNTY Hays	STATE TX	
HISTORIC NAME n/a		
CURRENT NAME n/a		
LAT 30.197769	LONG -98.087634	
PARCEL# R17930	I	
LEGAL DESCRIPTION ABS	415 9-2316-01-12 P A SMITH SURVEY	
0.46 AC GEO#90401239		
OWNER NAME Scott, John	Jr	
OWNER ADDRESS PO Box	115	
Drippin	g Springs, TX 78620	
HISTORIC USE Domestic / S	Single Dwelling	

CATEGORY Building Site Structure Object	ACREAGE 0.46
ARCHITECTURAL STYLE(S) National Folk - Massed Plan	
NO. OF STORIES 1	PLAN Rectangular
ROOF TYPE Side gable	ROOF MATERIAL Corrugated metal
WALL CLADDING Wood clapboard	WINDOWS Historic Replacement
WINDOW MATERIAL/CONFIGURATION Wood sash, dou	ubl-hung, 1/1; Some historic wood frame storm windows with screens are extant
CHARACTER-DEFINING FEATURES Curved roofline abo	ove primary entrance with decorative eave brackets
CHARACTER-DEFINING FEATURES Curved roofline abo LANDSCAPE FEATURES The building sits near the west s	ide of the parcel. A gravel drive extends from OFR into the property to the south
CHARACTER-DEFINING FEATURES Curved roofline abo LANDSCAPE FEATURES The building sits near the west s of the building. Grass, trees, and shrubs cover the remainder of	ove primary entrance with decorative eave brackets
	ide of the parcel. A gravel drive extends from OFR into the property to the south
<b>CHARACTER-DEFINING FEATURES</b> Curved roofline abo <b>LANDSCAPE FEATURES</b> The building sits near the west s of the building. Grass, trees, and shrubs cover the remainder of building north to the adjacent property's privacy fence.	ide of the parcel. A gravel drive extends from OFR into the property to the south

ANCILLARY STRUCTURES No XYes Shed to east (rear) of the main building

### **ARCHITECTURAL HISTORY**

CONSTRUCTION DATE c. 1935	DISTRICT PERIOD OF SIGNIFICANCE 1881-1970
---------------------------	---

### MOVED No Yes, Date Unknown

**HISTORIC CONTEXT** The building was likely moved from Austin and does not appear on the 1962 aerial but does appear on the 1983 aerial. James R. Hall, county surveyor, sold the property to William R. and Bessie Scott in 1973 and was later inherited by John Scott Jr, Janie Scott, and Jessie Scott in 2020.

## **PRIORITY ASSESSMENT**

PRIORITY High Medium Low
INTEGRITY
ALTERATIONS Non-original foundation.
<b>NOTES</b> It is unknown if the building was moved within the period of significance.

## LOCATION MAP




Google Earth 2023

## PHOTOGRAPHS



View E | West (primary) elevation



View SE | North and west (primary) elevations

OLD FITZHUGH ROAD HISTORIC DISTRICT | RESOU

Item 3.

R

ANCILLARY STRUCTURE #16B	
CATEGORY Building Site Structure Object	CONSTRUCTION DATE Unknown
CURRENT USE Shed	HISTORIC USE Unknown
NO. OF STORIES 1	EXTERIOR WALL CLADDING Wood clapboard, corrugated metal
ROOF TYPE Gable, shed	ROOF MATERIAL Corrugated metal
NOTES	

### **PRIORITY ASSESSMENT**

PRIORITY High Medium Low

INTEGRITY Schule Control Setting Design Materials Workmanship Feeling Association Not historic-age

ALTERATIONS Non-original siding.

**NOTES** It is unknown if the building was constructed within the period of significance. It does not appear on the 1962 aerial but does appear on the 1983 aerial.

## ENDANGERED No Yes

### PHOTOGRAPH



View E | West elevation



Old Fitzhugh Road Historic District Post Oak Preservation Solutions | Surveyed 2024 Item 3.

## **IDENTIFICATION**

ADDRESS 766 Old Fitzhugh Road		
CITY/TOWN Dripping Springs		
COUNTY Hays	STATE	TX
HISTORIC NAME n/a		
CURRENT NAME Haus of Jayne		
LAT 30.197485	LONG -98.087766	
PARCEL# R17927	L	
LEGAL DESCRIPTION A0415 PHILIP A SMITH SURVEY, ACRES 1.00		
OWNER NAME 766 Old Fitzhugh LLC		
OWNER ADDRESS 766 Old Fitzh	ugh Rd	
Dripping Spri	ngs, TX 78620	

HISTORIC USEn/a; not historic ageCURRENT USECommerce / Specialty Store

ARCHITECTURAL INFORMATION		
CATEGORY Building Site Structure Object	ACREAGE 1.00	
ARCHITECTURAL STYLE(S) No style		
NO. OF STORIES 1	PLAN L-plan	
ROOF TYPE Hipped	ROOF MATERIAL Corrugated metal	
WALL CLADDING Polygonal limestone veneer	WINDOWS Historic Replacement	
WINDOW MATERIAL/CONFIGURATION Vinyl frame, double-hu	ing, 8/8 and 6/6	
FRONT PORCH TYPE/PLACEMENT Porch extends from the wes	st elevation with square wood posts and wood railings	
CHARACTER-DEFINING FEATURES Polygonal limestone venee	r	
LANDSCAPE FEATURES The building sits near the middle of the		
	n side of the parcel and a paved sidewalk leads from the drive to the main	
building. Mature trees line the north side of the parcel with a few scattered throughout the parcel; grassy lawn covers the remainder of the		
parcel. NOTES		
ANCILLARY STRUCTURES No XYes Carport and shed to the south of the main building		

### **ARCHITECTURAL HISTORY**

CONSTRUCTION DATE c. 1975

DISTRICT PERIOD OF SIGNIFICANCE 1881-1970

MOVED No Yes, Date

**HISTORIC CONTEXT** CAD dates the building as 1992 but the building appears on 1981 aerial. James Hall sold lot to John L. Barnes in 1971, although later defaulted and property went to FHA. Purchased by H. Alyne Rodgers in 1975, sold to Mac Belk in 1976.

PRIORITY ASSESSMENT
PRIORITY High Medium Low
INTEGRITY Location Setting Design Materials Workmanship Feeling Association Not historic-age
ALTERATIONS 2006, west elevation porch added.
NOTES

### LOCATION MAP



Google Earth 2023

## PHOTOGRAPHS



View E | North and west (primary) elevations



View E | West (primary) elevation

В

ANCILLARY STRUCTURE #17B	
CATEGORY Building Site Structure Object	CONSTRUCTION DATE 1992
CURRENT USE Carport	HISTORIC USE n/a, not historic age
NO. OF STORIES 1	EXTERIOR WALL CLADDING Corrugated metal
ROOF TYPE Gable	ROOF MATERIAL Corrugated metal
NOTES	

PRIORITY ASSESSMENT
PRIORITY High Medium Low
INTEGRITY Location Setting Design Materials Workmanship Feeling Association Not historic-age
ALTERATIONS Not historic-age; no alterations noted.
NOTES

# PHOTOGRAPH



View SE | North and west elevations

С

ANCILLARY STRUCTURE #17C	
CATEGORY Building Site Structure Object	CONSTRUCTION DATE 1992
CURRENT USE Storage shed	HISTORIC USE n/a, not historic age
NO. OF STORIES 1	EXTERIOR WALL CLADDING Aluminum lap siding
ROOF TYPE Gambrel	ROOF MATERIAL Corrugated metal
NOTES	

PRIORITY ASSESSMENT
PRIORITY High Medium Low
INTEGRITY Location Setting Design Materials Workmanship Feeling Association Not historic-age
ALTERATIONS Not historic-age; no alterations noted.
NOTES

# PHOTOGRAPH





Old Fitzhugh Road Historic District Post Oak Preservation Solutions | Surveyed 2024 Item 3.

## **IDENTIFICATION**

ADDRESS 430 Old Fitzhugh Road		
CITY/TOWN Dripping Springs		
COUNTY Hays STATE TX		STATE TX
HISTORIC NAME n/a		
CURRENT NAME Old Fitzhugh To	wnhomes	
, , , , , , , , , , , , , , , , , , ,		
LAT 30.196905 LONG -98.088013		
PARCEL# See additional information		
LEGAL DESCRIPTION See additional information		
OWNER NAME See additional information		
OWNER ADDRESS See additional information		



 HISTORIC USE
 n/a, not historic age

 CURRENT USE
 Domestic / Multiple dwelling

ARCHITECTURAL INFORMATION		
CATEGORY Building Site Structure Object	Iding     Site     Structure     Object     ACREAGE     0.948	
ARCHITECTURAL STYLE(S) New Traditional - Craftsman		
NO. OF STORIES 2.5	PLAN Compound	
ROOF TYPE Hipped	ROOF MATERIAL Asphalt shingle	
WALL CLADDING         Fiber cement, masonry veneer         WINDOWS         Historic         Replacement		
WINDOW MATERIAL/CONFIGURATION Vinyl frame, double-	hung, 1/1; vinyl frame sliding casement; vinyl frame fixed single sash	
CHARACTER-DEFINING FEATURES Decorative eave brackets, multiple siding types		
LANDSCAPE FEATURES The buildings are arranged at the north and south sides of the parcel facing a short paved cul-de-sac. Paved		
drives lead to garages in each building. Wood privacy fences surround the backyards and line the east side of the parcel. Stone-lined		
landscaping beds with young trees line the drive near OFR, and young trees line the cul-de-sac. Grassy lawn covers the remainder of the parcel.		
<b>NOTES</b> The parcel contains four buildings, each containing two units.		

ANCILLARY STRUCTURES No Yes

Þ

ARCHITECTURAL HISTORY	
CONSTRUCTION DATE 2011	DISTRICT PERIOD OF SIGNIFICANCE 1881-1970
MOVED No Yes, Date	
HISTORIC CONTEXT Not historic-age.	

PRIORITY ASSESSMENT
PRIORITY High Medium Low
INTEGRITYLocationSettingDesignMaterialsWorkmanshipFeelingAssociationNot historic-age
ALTERATIONS Not historic-age; no alterations noted.
NOTES

# LOCATION MAP



Google Earth 2023

#### **IDENTIFICATION – ADDITIONAL INFORMATION**

**PARCEL#** R136041, R136042, R136043, R136044, R136045, R136046, R136047, R136048

**LEGAL DESCRIPTION** OLD FITZHUGH TOWNHOMES, UNIT 1, 12.5% COMMON AREA INTEREST, PHILIP A SMITH SURVEY; OLD FITZHUGH TOWNHOMES, UNIT 2, 12.5% COMMON AREA INTEREST, PHILIP A SMITH SURVEY; OLD FITZHUGH TOWNHOMES, UNIT 3, 12.5% COMMON AREA INTEREST, PHILIP A SMITH SURVEY; OLD FITZHUGH TOWNHOMES, UNIT 4, 12.5% COMMON AREA INTEREST, PHILIP A SMITH SURVEY; OLD FITZHUGH TOWNHOMES, UNIT 5, 12.5% COMMON AREA INTEREST, PHILIP A SMITH SURVEY; OLD FITZHUGH TOWNHOMES, UNIT 6, 12.5% COMMON AREA INTEREST, PHILIP A SMITH SURVEY; OLD FITZHUGH TOWNHOMES, UNIT 7, 12.5% COMMON AREA INTEREST, PHILIP A SMITH SURVEY; OLD FITZHUGH TOWNHOMES, UNIT 8, 12.5% COMMON AREA INTEREST, PHILIP A SMITH SURVEY

OWNERS Unit 1: Cox, Cameron & Kathryn, 205 Glen Ellen Ct, Driftwood, TX 78619
Unit 2: Oswald, Erich, 397 Julieanne Cv, Dripping Springs, TX 78620
Unit 3: Berg, Stacy Cameron, 430 Old Fitzhugh Rd, Dripping Springs, TX 78620
Unit 4: Blue Diamond Holdings Series LLC Series D, 6 Villa Jardin, San Antonio, TX 78230
Unit 5: Parsley, Julie C, 430 Old Fitzhugh Rd #5, Dripping Springs, TX 78620
Unit 6: Bibeau, Andrea & Gregory, 447 Whispering Wind Way, Austin, TX 78737
Unit 7: Fischer Michelle J & Frederick R, PO Box 312, Kendalia, TX 78027
Unit 8: Bibeau, Andrea & Gregory, 447 Whispering Wind Way, Austin, TX 78737

D

## PHOTOGRAPHS



View NE | South (primary) and west elevations



View SE | North (primary) and west elevations



Old Fitzhugh Road Historic District

Post Oak Preservation Solutions | Surveyed 2024

Item 3.

### **IDENTIFICATION**

CURRENT USE Commerce / Restaurant

ADDRESS 501 Old Fitzhugh Road			
CITY/TOWN Dripping Springs			
COUNTY Hays		STATE TX	
HISTORIC NAME Tom W. Ragland	House		
CURRENT NAME Sidecar Tasting F	Room		
LAT 30.197390	LONG -98.088	618	Antrus Villes
PARCEL# R17914			
LEGAL DESCRIPTION ABS 415 PH	HILIP A SMITH SU	JRVEY 0.4866 AC	
GEO#90401219			
OWNER NAME Sidecar Tasting Roo	om		
OWNER ADDRESS 3850 Bell Sprir	ngs Rd		
Dripping Spring	gs, TX		A CARD AND A CARD AND A
HISTORIC USE Domestic / Single D	Dwelling		<u> </u>

ARCHITECTURAL INFORMATION		
CATEGORY Building Site Structure Object	ACREAGE 0.4866	
ARCHITECTURAL STYLE(S) Vernacular Craftsman		
NO. OF STORIES 1	PLAN Rectangular	
ROOF TYPE Front gable	ROOF MATERIAL Corrugated metal	
WALL CLADDING Vertical composite plank	WINDOWS Historic Replacement	
<b>FRONT PORCH TYPE/PLACEMENT</b> Extends across the east (primary) elevation with a front gable roof and non-historic wood posts and railings		
	st (primary) elevation with a front gable roof and non-historic wood posts and	
	st (primary) elevation with a front gable roof and non-historic wood posts and	
railings CHARACTER-DEFINING FEATURES Exposed rafter tails	st (primary) elevation with a front gable roof and non-historic wood posts and	

south.

ANCILLARY STRUCTURES No Yes Shed at northwest corner of the main building

OLD FITZHUGH ROAD HISTORIC DISTRICT | RESOU

### **ARCHITECTURAL HISTORY**

#### CONSTRUCTION DATE c. 1939

DISTRICT PERIOD OF SIGNIFICANCE 1881-1970

### **MOVED** No Yes, Date

**HISTORIC CONTEXT** Property was originally part of P.L. Turner landholdings, sold to T.W. Ragland in 1939. Ragland built a home that year, using reclaimed lumber from the former Dripping Springs Hotel. He owned the property until he sold it to M.T. and Abbie Lee Jones in 1963. Billie Lynn Taylor inherited the property in 1982, and later sold it to Lila Murray in 2002. Property was converted to commercial use c. 2015. Now the Sidecar Tasting Room. Roark suggests the building may have been moved but this is not supported by historic aerial analysis.

#### **PRIORITY ASSESSMENT**

PRIORITY High Medium Low

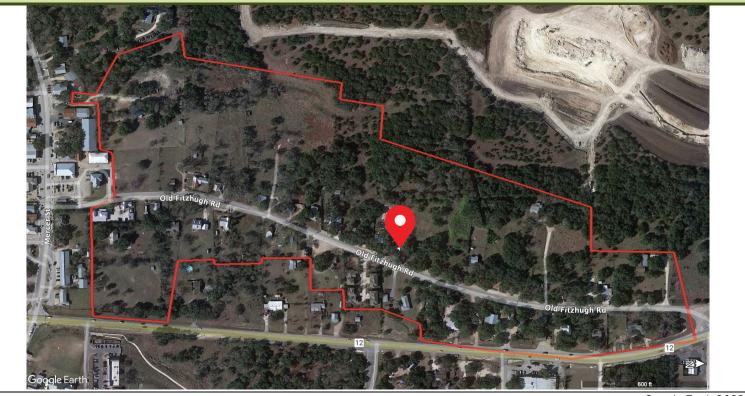
INTEGRITY Accation Setting Design Materials Workmanship Feeling Association Not historic-age

ALTERATIONS Non-historic roof; non-historic windows; non-historic siding; altered front porch gable; non-historic front porch posts/railings.

**NOTES** Gravel landscaping and parking lots, which cover a significant portion of the parcel, detract from the feeling/assocation of a rural landscape.

### ENDANGERED No Yes

### LOCATION MAP



Google Earth 2023

# PHOTOGRAPHS



View NW | East (primary) and south elevations




View W | East elevation

OLD FITZHUGH ROAD HISTORIC DISTRICT | RESOU

Δ



View W | Masonry posts



View W | Well


Item 3.

В

ANCILLARY STRUCTURE #19B	
CATEGORY Building Site Structure Object	CONSTRUCTION DATE c. 2021
CURRENT USE Shed	HISTORIC USE n/a; not historic age
NO. OF STORIES 1	EXTERIOR WALL CLADDING Vertical composite plank
ROOF TYPE Gable	ROOF MATERIAL Corrugated metal
NOTES	

PRIORITY ASSESSMENT
PRIORITY High Medium Low
INTEGRITY Location Setting Design Materials Workmanship Feeling Association Not historic-age
ALTERATIONS Not historic-age; no alterations noted.
NOTES

# PHOTOGRAPH



View NW | South elevation



Old Fitzhugh Road Historic District

Post Oak Preservation Solutions | Surveyed 2024

Item 3.

## **IDENTIFICATION**

ADDRESS 511 Old Fitzhugh Road		
CITY/TOWN Dripping Springs		
COUNTY Hays STATE TX		STATE TX
HISTORIC NAME J.D. and Willie Edna Ragland House		
CURRENT NAME Pink West Salo	n	
LAT 30.197152 LONG -98.088699		
PARCEL# R17915	I	
LEGAL DESCRIPTION ABS 415 F	S SMITH SURVE	Y 0.504 AC
GEO#90401220		
OWNER NAME Carter, Deborah		
OWNER ADDRESS 511 Old Fitzhu	ıgh Road	
Dripping Spri	ngs, TX 78620	



HISTORIC USE Domestic / Single Dwelling

CURRENT USE Commerce / Specialty Store

	ACREAGE 0.504	
CATEGORY Building Site Structure Object	ACREAGE 0.504	
ARCHITECTURAL STYLE(S) National Folk - Massed Plan		
NO. OF STORIES 1	PLAN Rectangular	
ROOF TYPE Side gable	ROOF MATERIAL Standing seam metal	
WALL CLADDING Asbestos shingle, vinyl lap, fiber cement lap	WINDOWS Historic Replacement	
WINDOW MATERIAL/CONFIGURATION Vinyl frame, double-h	hung, 1/1; Vinyl frame, sliding casement, 1/1	
FRONT PORCH TYPE/PLACEMENT Extends across the east (primary) elevation with a shed roof. North and south portions enclosed with a		
FRONT PORCH TYPE/PLACEMENT Extends across the east (p	primary) elevation with a shed roof. North and south portions enclosed with a	
<b>FRONT PORCH TYPE/PLACEMENT</b> Extends across the east (p centered recessed entrance.	primary) elevation with a shed roof. North and south portions enclosed with a	
centered recessed entrance.		
centered recessed entrance.		
centered recessed entrance. CHARACTER-DEFINING FEATURES Minimal detailing, low-pitc	ched, side gable roofline with shed roof porch	
centered recessed entrance. CHARACTER-DEFINING FEATURES Minimal detailing, low-pitc LANDSCAPE FEATURES The building sits near the east side of t	ched, side gable roofline with shed roof porch the parcel. A gravel drive extends along the north side of the parcel,	
centered recessed entrance. CHARACTER-DEFINING FEATURES Minimal detailing, low-pitc LANDSCAPE FEATURES The building sits near the east side of t	ched, side gable roofline with shed roof porch	

ANCILLARY STRUCTURES No Yes

0

### **ARCHITECTURAL HISTORY**

### CONSTRUCTION DATE c. 1941

### DISTRICT PERIOD OF SIGNIFICANCE 1881-1970

## MOVED No Yes, Date

**HISTORIC CONTEXT** Originally part of P.L. Turner landholdings, sold to T.W. Ragland in 1938. Ragland subdivided the property and sold this lot to J.D. and Willie Edna Ragland in 1940, they constructed the home soon after. Property passed to C.H. A. Wallace in 1946, to T.W. Ragland in 1950, James L. and Virgina Eastwood sold to Melvin J. and Mae Williamson in 1952, then to Austin Frances Glass 1967, Virginia Lee Thomas, to Rosemary Kay Baen 1974, Fred Garnett in 1993. Converted to commercial use c. 2010. Now the Pink West hair salon.

PRIORITY ASSESSMENT
PRIORITY High Medium Low
INTEGRITY 🛛 Location 🖾 Setting 🗋 Design 🗍 Materials 🖾 Workmanship 🖾 Feeling 🖾 Association 🗍 Not historic-age
<b>ALTERATIONS</b> Non-historic siding; non-historic windows; enclosed porch (north side pre-2008, south side c. 2015); 2021 west deck addition.
NOTES

## LOCATION MAP



Google Earth 2023

## PHOTOGRAPHS



View SW | East (primary) and north elevations



View SW | Masonry posts



Old Fitzhugh Road Historic District

Post Oak Preservation Solutions | Surveyed 2024

Item 3.

### **IDENTIFICATION**

IDEITITIOATION	
ADDRESS 519 Old Fitzhugh Roa	d
CITY/TOWN Dripping Springs	
COUNTY Hays STATE TX	
HISTORIC NAME Jim and Nora	Howard House
CURRENT NAME n/a	
LAT 30.196792	LONG -98.088869
PARCEL# R17916	
LEGAL DESCRIPTION A0415 F	PHILIP A SMITH SURVEY, ACRES 0.84
OWNER NAME Satterfield Reso	ources LLC

OWNER ADDRESS 1491 Hazy Hills Loop Dripping Springs, TX 78620

 HISTORIC USE
 Domestic / Single Dwelling

 CURRENT USE
 Domestic / Single Dwelling



ARCHITECTURAL INFORMATION			
TEGORY       Building       Site       Structure       Object       ACREAGE       0.84			
ARCHITECTURAL STYLE(S) National Folk - Gable-Front			
NO. OF STORIES 1.5	PLAN Rectangular		
ROOF TYPE Front gable	ROOF MATERIAL Asphalt shingle		
WALL CLADDING Wood clapboard	WINDOWS Historic Replacement		
WINDOW MATERIAL/CONFIGURATION Wood-sash, double-hung, 1/1; some historic exterior wood-frame screens remain extant			
FRONT PORCH TYPE/PLACEMENT One-bay stoop with a front gable roof, square wood posts, and wood deck			
CHARACTER-DEFINING FEATURES Triple front gable detail, exposed rafter tails, brick masonry chimney on north elevation			
LANDSCAPE FEATURES The building sits near the east side of the parcel. A gravel drive extends from OFR to the garage, located to the			
north of the main building. Grass, trees, and shrubs cover the remainder of the parcel.			
NOTES ANCILLARY STRUCTURES No Yes Garage to the north of the main building			

## **ARCHITECTURAL HISTORY**

CONSTRUCTION DATE c. 1936

DISTRICT PERIOD OF SIGNIFICANCE 1881-1970

MOVED No Yes, Date

**HISTORIC CONTEXT** Property was originally part of P.L. Turner landholdings, sold to J.H. Howard and Nora Bryant in 1936. The house was likely built shortly after. Property was sold to Clarence Williamson and William McNair, and then Betty and Charlie Haydon in 1959. The property remained in the Haydon family until 2022.


# PRIORITY ASSESSMENT

PRIORITY High Medium Low
INTEGRITY 🖾 Location 🖾 Setting 🖾 Design 🖾 Materials 🖾 Workmanship 🖾 Feeling 🖾 Association 🗌 Not historic-age
ALTERATIONS Historic-age south addition
NOTES



Google Earth 2023

# PHOTOGRAPHS



THE THE

View W | East (primary) elevation

Rank D

17 upon the ME

OLD FITZHUGH ROAD HISTORIC DISTRICT | RESOU

Item 3.

в

# ANCILLARY STRUCTURE #21B

CATEGORY Building Site Structure Object	CONSTRUCTION DATE c. 1936
CURRENT USE Garage/shed	HISTORIC USE Garage
NO. OF STORIES 1	EXTERIOR WALL CLADDING Corrugated metal
ROOF TYPE Front gable	ROOF MATERIAL Corrugated metal
<b>NOTES</b> Likely constructed at the same time as the main building.	·

#### **PRIORITY ASSESSMENT**

PRIORITY High Medium Low

INTEGRITY	Location	Setting	Design	Materials	Workmanship	Feeling	Association	Not historic-age
-----------	----------	---------	--------	-----------	-------------	---------	-------------	------------------

**ALTERATIONS** Non-original roof; non-original siding; non-original doors.

**NOTES** Despite replacement materials, the structure retains importance as one of the few early historic-age automobile-related ancillary structures to remain extant in the district.

# ENDANGERED No Yes

## PHOTOGRAPH



View W | East (primary) elevation



Old Fitzhugh Road Historic District

Post Oak Preservation Solutions | Surveyed 2024

Item 3.

#### **IDENTIFICATION**

ADDRESS 515 Old Fitzhugh Road		
CITY/TOWN Dripping Springs		
COUNTY Hays		STATE TX
HISTORIC NAME Jesse E. Raglar	nd House	
CURRENT NAME n/a		
LAT 30.196589	LONG -98.088	3948
<b>PARCEL#</b> See additional informati	on	
LEGAL DESCRIPTION See addition	onal information	
OWNER NAME See additional inf	ormation	
OWNER ADDRESS See additiona	al information	
HISTORIC USE Domestic / Single	Dwelling	



ARCHITECTURAL INFORMATION

CURRENT USE Domestic / Single Dwelling

CATEGORY Building Site Structure Object	ACREAGE 0.84
ARCHITECTURAL STYLE(S) Vernacular Craftsman	
NO. OF STORIES 1	PLAN L-plan
ROOF TYPE Cross gable	ROOF MATERIAL Standing seam metal
WALL CLADDING Polygonal rubble limestone	WINDOWS Historic Replacement
WINDOW MATERIAL/CONFIGURATION Vinyl frame, double-hu	ing, 1/1

FRONT PORCH TYPE/PLACEMENT Center of east (primary) elevation with front gable roof and limestone piers

CHARACTER-DEFINING FEATURES Polygonal rubble limestone cladding, exposed rafter tails, north elevation limestone chimney

**LANDSCAPE FEATURES** The main building sits near the southeast corner of parcel R17917. A large ancillary building and a paved parking lot straddles the northeast corner of parcel R17917 and the southeast corner of parcel R17916. A wood picket fence encircles the front yard in front of the main building. Gravel covers the area between the picket fence and OFR. Grassy lawn with trees and landscaping beds cover the remainder of parcel R17917.

**NOTES** Resources 22A and 22C are located on parcel R17917. Resource 22B straddles parcels R17917 and R17916.

ANCILLARY STRUCTURES No Yes Building to the north of the main building, shed at the southwest corner of the parcel

## **ARCHITECTURAL HISTORY**

CONSTRUCTION DATE c. 1941

DISTRICT PERIOD OF SIGNIFICANCE 1881-1970

#### MOVED No Yes, Date

**HISTORIC CONTEXT** P.L. Turner sold this property to J. and Nora Howard in 1936. They subdivided the lot and sold this portion to Jesse E. Ragland in 1941. The Ragland's owned the property until 1970 when they sold to Eddie W. Needham. Needham sold to Sherri Lynne Johnson (later Bennett) in 1996.

#### **PRIORITY ASSESSMENT**

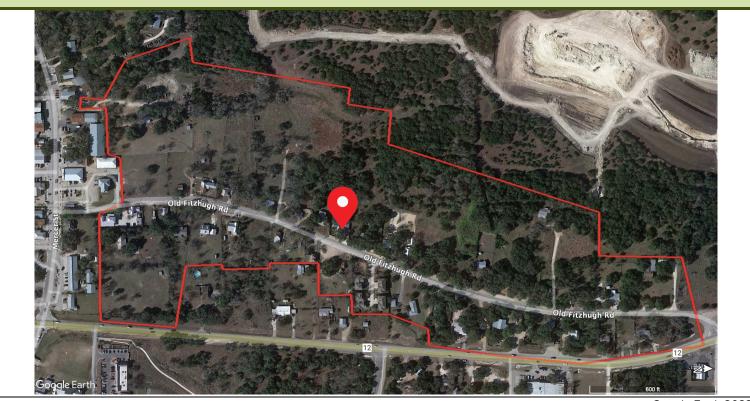
PRIORITY High Medium Low

INTEGRITY ALocation Setting Design Materials Workmanship Feeling Association Not historic-age

**ALTERATIONS** Addition on south elevation; non-original roof; non-original windows.

**NOTES** The south addition is significant in size, but it does not overly detract from the integrity of the building.

#### ENDANGERED No Yes



Google Earth 2023

# PHOTOGRAPHS





Α

#### **IDENTIFICATION – ADDITIONAL INFORMATION**

**PARCEL#** R17917, R17916

LEGAL DESCRIPTION A0415 PHILIP A SMITH SURVEY, ACRES 0.5; A0415 PHILIP A SMITH SURVEY, ACRES 0.84

OWNERS R17917 : Martin, Kerry & Lee Ann, 515 Old Fitzhugh Road, Dripping Springs, TX 78620 R17916 : Satterfield Resources LLC, 1491 Hazy Hills Loop, Dripping Springs, TX 78620

OLD FITZHUGH ROAD HISTORIC DISTRICT | RESOUR

R

ANCILLARY STRUCTURE #22B	
CATEGORY Building Site Structure Object	CONSTRUCTION DATE Unknown
CURRENT USE Commerce / Specialty Store	HISTORIC USE Unknown
NO. OF STORIES 1	EXTERIOR WALL CLADDING EIFS, vinyl shingles, limestone
	veneer
ROOF TYPE Front gable	ROOF MATERIAL Corrugated metal
NOTES Straddles parcels R17917 and R17916.	

# PRIORITY ASSESSMENT PRIORITY High Medium Low INTEGRITY Location Setting Design Materials Workmanship Feeling Association Not historic-age ALTERATIONS Limestone veneer and piers added c. 2016; vinyl gable shingles added c. 2019.

**NOTES** Waits states that Mrs. Sherri Lynne Bennett established an upholstery business "in a building next to her house" in 1993 but does not specify if the building was constructed at that time. Unable to confirm presense on historic aerials due to dense tree cover. Does not appear to have been surveyed by Roark in 2014.

ENDANGERED No Yes

#### **PHOTOGRAPH**




С

ANCILLARY STRUCTURE #22C	
CATEGORY Building Site Structure Object	CONSTRUCTION DATE Unknown
CURRENT USE Storage shed	HISTORIC USE Unknown
NO. OF STORIES 1	EXTERIOR WALL CLADDING Wood
ROOF TYPE Front gable, shed	ROOF MATERIAL Corrugated metal
NOTES	

PRIORITY ASSESSMENT
PRIORITY High Medium Low
INTEGRITYLocationSettingDesignMaterialsWorkmanshipFeelingAssociationNot historic-age
ALTERATIONS Not historic-age; no alterations noted.
NOTES

# PHOTOGRAPH



View W | East (primary) elevation



Old Fitzhugh Road Historic District Post Oak Preservation Solutions | Surveyed 2024 Item 3.

#### **IDENTIFICATION**

ADDRESS 400 Old Fitzhugh Roac			
CITY/TOWN Dripping Springs			
COUNTY Hays		STATE TX	
HISTORIC NAME John T. Spaw H	louse		
			the second second
CURRENT NAME n/a			
	T		
LAT 30.196538	LONG -98.088	399	
PARCEL# R17925			
LEGAL DESCRIPTION ABS 0415	9-2316-01-17 P A S	SMITH SURVEY	
0.850 AC GEO#90401234			
OWNER NAME Austin, Bart & Thu	ianh, T Ho		
OWNER ADDRESS 8517 Steamlin	ne Cir		
Austin, TX 78	745		
HISTORIC USE Domestic / Single	Dwelling		
CURRENT USE Domestic / Single	Dwelling		

ARCHITECTURAL INFORMATION				
CATEGORY Building Site Structure Object	ACREAGE 0.850			
ARCHITECTURAL STYLE(S) National Folk - Pyramidal Fami	ly			
NO. OF STORIES 1	PLAN Compound			
ROOF TYPE Hipped	ROOF MATERIAL Asphalt shingle			
WALL CLADDING Coursed square rubble limestone	WINDOWS Historic Replacement			
WINDOW MATERIAL/CONFIGURATION Vinyl frame, doub	ble-hung, 6/6			
	half of the west (primary) elevation with a shed roof and wood posts			
	half of the west (primary) elevation with a shed roof and wood posts ttle to no eave overhang, coursed square rubble limestone exterior walls			
CHARACTER-DEFINING FEATURES Pyramidal roof with lit				
CHARACTER-DEFINING FEATURES Pyramidal roof with lit LANDSCAPE FEATURES The building sits near the northwe	ttle to no eave overhang, coursed square rubble limestone exterior walls			
CHARACTER-DEFINING FEATURES Pyramidal roof with lit LANDSCAPE FEATURES The building sits near the northwe	ttle to no eave overhang, coursed square rubble limestone exterior walls est corner of the parcel. A gravel lot covers the southwest corner of the parcel. A wire metal fence with wood posts encloses a small area along the south			
CHARACTER-DEFINING FEATURES Pyramidal roof with lite LANDSCAPE FEATURES The building sits near the northwere low limestone wall separates the building from the gravel lot. A	ttle to no eave overhang, coursed square rubble limestone exterior walls est corner of the parcel. A gravel lot covers the southwest corner of the parcel. A wire metal fence with wood posts encloses a small area along the south			
<b>CHARACTER-DEFINING FEATURES</b> Pyramidal roof with litt <b>LANDSCAPE FEATURES</b> The building sits near the northwer low limestone wall separates the building from the gravel lot. A elevation of the house. Grass, trees, and shrubs cover the rema	ttle to no eave overhang, coursed square rubble limestone exterior walls est corner of the parcel. A gravel lot covers the southwest corner of the parcel. A wire metal fence with wood posts encloses a small area along the south			
<b>CHARACTER-DEFINING FEATURES</b> Pyramidal roof with litt <b>LANDSCAPE FEATURES</b> The building sits near the northwer low limestone wall separates the building from the gravel lot. A elevation of the house. Grass, trees, and shrubs cover the rema	ttle to no eave overhang, coursed square rubble limestone exterior walls est corner of the parcel. A gravel lot covers the southwest corner of the parcel. A wire metal fence with wood posts encloses a small area along the south			

ANCILLARY STRUCTURES No Xes Shed to the east (rear) of the main building, shed to the south of the main building

## **ARCHITECTURAL HISTORY**

CONSTRUCTION DATE c. 1913

DISTRICT PERIOD OF SIGNIFICANCE 1881-1970

MOVED No Yes, Date

**HISTORIC CONTEXT** Built by John T. Spaw, originally with wood siding, using lumber from the old Middlebrook school and church. Spaw added stones personally hauled from Creek Road at a later time. The building remained in the Spaw family, inherited by subsequent generations, until it was sold in 2002.

## **PRIORITY ASSESSMENT**

PRIORITY 🛛	High Medium Low
	⊠Location ⊠Setting ⊠Design ⊠Materials ⊠Workmanship ⊠Feeling ⊠Association ⊡Not historic-age
ALTERATION	<b>S</b> Stone veneer added during period of significance; non-original vinyl windows; non-original porch roof.
NOTES Vinyl	windows somewhat detract from integrity of materials.
FNDANGERE	D 🕅 No 🗍 Yes



Google Earth 2023

Δ

# PHOTOGRAPHS



View NE | West (primary) and south elevations



View E | West (primary) elevation

OLD FITZHUGH ROAD HISTORIC DISTRICT | RESOUR

в

# ANCILLARY STRUCTURE #22B

CATEGORY Building Site Structure Object	CONSTRUCTION DATE c. 1915		
CURRENT USE Shed	HISTORIC USE Agriculture / Smokehouse		
NO. OF STORIES 1 EXTERIOR WALL CLADDING Asphalt shingle			
ROOF TYPE Gable         ROOF MATERIAL Corrugated metal			
NOTES According to the 2014 Roark survey, this is the last remaining smokehouse located within the survey area. Roark did not assign the			

resource a survey number.

# **PRIORITY ASSESSMENT**

PRIORITY High Medium Low				
INTEGRITY 🛛	ocation 🛛 Setting 🖾 Design 🗌 Materials 🖾 Workmanship 🖾 Feeling 🖾 Association 🗌 Not historic-age			
ALTERATIONS It appears the resource may have some replacement siding, but it was difficult to view from the public ROW.				
NOTES				

ENDANGERED No Yes

# PHOTOGRAPH



View NE | South (primary) and west elevations

OLD FITZHUGH ROAD HISTORIC DISTRICT | RESOUR

ANCILLARY STRUCTURE #22C			
CATEGORY Building Site Structure Object	CONSTRUCTION DATE Unknown - possibly historic-age		
CURRENT USE Shed HISTORIC USE Unknown			
NO. OF STORIES 1 EXTERIOR WALL CLADDING Corrugated metal			
ROOF TYPE Gable ROOF MATERIAL Corrugated metal			
<b>NOTES</b> Unable to confirm presence on historic aerials due to dense tree cover. Does not appear to have been surveyed by Roark in 2014.			

# **PRIORITY ASSESSMENT**

PRIORITY High Medium Low
INTEGRITY 🛛 Location 🖾 Setting 🖾 Design 🖾 Materials 🖾 Workmanship 🖾 Feeling 🖾 Association 🗌 Not historic-age
ALTERATIONS No apparent alterations.
NOTES

# PHOTOGRAPH



View E | West and south elevations



Old Fitzhugh Road Historic District

Post Oak Preservation Solutions | Surveyed 2024

Item 3.

# **IDENTIFICATION**

ADDRESS 505 Old Fitzhugh Road			
CITY/TOWN Dripping Springs			
COUNTY Hays	5	STATE TX	
HISTORIC NAME Jesse and Nora	Howard House		
CURRENT NAME n/a			
LAT 30.196257	LONG -98.0890	39	
PARCEL# R17898			
LEGAL DESCRIPTION ABS 415 P	HILIP A SMITH SUF	RVEY 1.00 AC	
GEO#90401208			
OWNER NAME Hungry Wolf LLC			and the second s
OWNER ADDRESS 207 Seneca	Dr		
Austin, TX 78737			
HISTORIC USE Domestic / Single			
CURRENT USE Domestic / Single	Dwelling		

ARCHITECTURAL INFORMATION				
ATEGORY Building Site Structure Object ACREAGE 1.00				
ARCHITECTURAL STYLE(S) Vernacular Bungalow				
NO. OF STORIES 1.5	PLAN Rectangular			
ROOF TYPE Side gable	ROOF MATERIAL Standing-seam metal			
WALL CLADDING Stucco, fiber cement lap	WINDOWS Historic Replacement			
WINDOW MATERIAL/CONFIGURATION Vinyl frame, double-hung, 6/6; Vinyl frame, fixed sash				
FRONT PORCH TYPE/PLACEMENT Extends across east (prin	mary) elevation with a shed roof, arched fascia between stucco-clad piers, and			
a concrete deck				
CHARACTER-DEFINING FEATURES Arched fascia between porch piers, south elevation polygonal coursed limestone chimney				
LANDSCAPE FEATURES The building sits near the east side of the parcel. A masonry sidewalk leads from OFR to the primary entrance.				
Wood privacy fencing extends from the north and south elevations of the building, shielding the rear portion of the parcel from OFR. Grass and				
trees cover the remainder of the parcel.				

ANCILLARY STRUCTURES No Yes

Δ

## **ARCHITECTURAL HISTORY**

CONSTRUCTION DATE c. 1936

DISTRICT PERIOD OF SIGNIFICANCE 1881-1970

#### MOVED No Yes, Date


HISTORIC CONTEXT The property was sold by Turner to J.H. and Nora Byrant Howard in 1936, and they likely constructed the current dwelling. Nora Bryant sold the property to W.E. and Clarence McNair in 1949, and it later passed to Charlie "Buck" Haydon in 1959. NOTES

PRIORITY ASSESSMENT			
PRIORITY High Medium Low			
INTEGRITY 🛛 Location 🖾 Setting 🗋 Design 🖾 Materials 🗍 Workmanship 🗍 Feeling 🗍 Association 🗍 Not historic-age			
ALTERATIONS Non-historic clerestory addition; 2013 covered porch on west (rear) elevation; non-original roof; non-original windows and			
doors.			
<b>NOTES</b> The clerestory addition detracts from integrity of design, feeling, and association.			



Google Earth 2023

# PHOTOGRAPHS





View NW | East (primary) and south elevations



Old Fitzhugh Road Historic District

Post Oak Preservation Solutions | Surveyed 2024

Item 3.

# **IDENTIFICATION**

ADDRESS 330 Old Fitzhugl	n Road		
CITY/TOWN Dripping Sprin	ıgs		
COUNTY Hays		STATE TX	
HISTORIC NAME n/a			
CURRENT NAME n/a			
LAT 30.19610	LONG -98.08848		
PARCEL# R17924			
LEGAL DESCRIPTION AB	S 415 P A SMITH SURVE	EY 0.168 AC	
GEO#90401233			
OWNER NAME General Te	lephone Co of the Sout	hwest	
OWNER ADDRESS PO Box	x 152206		- Andrewski
Irving,	TX 75015		Careful Statements
HISTORIC USE n/a; not his	toric age		
CURRENT USE Industry / C	Communications Facility	1	

ARCHITECTURAL INFORMATION				
CATEGORY Building Site Structure Object	ACREAGE 0.168			
ARCHITECTURAL STYLE(S) No Style				
NO. OF STORIES 1	PLAN Rectangular			
ROOF TYPE Flat	ROOF MATERIAL BUR			
WALL CLADDING Brick	WINDOWS None			
WINDOW MATERIAL/CONFIGURATION n/a				
FRONT PORCH TYPE/PLACEMENT n/a				
CHARACTER-DEFINING FEATURES Windowless brick masonry communications building with a flat roof				
LANDSCAPE FEATURES The building sits near the rear (east) of	the parcel. A wood privacy fenced area containing equipment extends from			
the west elevation. Paved parking with landscape islands cover the remainder of the parcel.				
NOTES				

5

ARCHITECTURAL HISTORY	
CONSTRUCTION DATE c. 1985	DISTRICT PERIOD OF SIGNIFICANCE 1881-1970
MOVED No Yes, Date	
HISTORIC CONTEXT n/a	

PRIORITY ASSESSMENT
PRIORITY High Medium Low
INTEGRITY Location Setting Design Materials Workmanship Feeling Association Not historic-age
ALTERATIONS Not historic-age, no alterations noted.
NOTES



Google Earth 2023

5

# PHOTOGRAPHS



View SE | North and west elevations



View E | West elevation



**Old Fitzhugh Road Historic District** 

Post Oak Preservation Solutions | Surveyed 2024

Item 3.

#### **IDENTIFICATION**

ADDRESS Old Fitzhugh Road (no street number listed)				
CITY/TOWN Dripping Springs				
COUNTY Hays		STATE TX		
HISTORIC NAME n/a				
CURRENT NAME n/a				
LAT 30.195953 LONG -98.089164				
PARCEL# R17900				
LEGAL DESCRIPTION A0415 PHILIP A SMITH SURVEY, ACRES 4.38				
OWNER NAME Hungry Wolf LLC				
OWNER ADDRESS 207 Seneca Dr				
Austin, TX 78737				

 HISTORIC USE
 Domestic / Secondary Structure

 CURRENT USE
 Domestic / Secondary Structure

A ser l

ARCHITECTURAL INFORMATION			
CATEGORY Building Site Structure Object	ACREAGE 4.38		
ARCHITECTURAL STYLE(S) No Style			
NO. OF STORIES 1	PLAN Rectangular		
ROOF TYPE Front gable	ROOF MATERIAL Corrugated metal		
WALL CLADDING Vertical wood plank	WINDOWS None		
WINDOW MATERIAL/CONFIGURATION n/a			
FRONT PORCH TYPE/PLACEMENT n/a			
CHARACTER-DEFINING FEATURES n/a			
LANDSCAPE FEATURES The structure sits near the northe	east corner of the parcel. A curved paved drive provides access to the garage		
from OFR. Grass and trees cover the remainder of the parcel.			
NOTES			

6

## **ARCHITECTURAL HISTORY**

CONSTRUCTION DATE c. 1980

DISTRICT PERIOD OF SIGNIFICANCE 1881-1970

MOVED No Yes, Date

**HISTORIC CONTEXT** Property originally part of W.A. and IIa Mae Horner landholdings purchased in 1930. The Horners sold the property to Johnny Gonzales in 1979, then Donny Ray George (1983), Wanda Greer and Rose Glass, and later Olivia Gonzales. Numerous structures on the property have since been demolished.

## **PRIORITY ASSESSMENT**

PRIORITY High Medium Low
INTEGRITY Location Setting Design Materials Workmanship Feeling Association Not historic-age
<b>ALTERATIONS</b> Main residence (a mobile home) and numerous outbuildings on the property demolished ca. 2018.
NOTES
ENDANGERED 🕅 No 🗍 Yes



Google Earth 2023

# PHOTOGRAPHS



View SW | North and east elevations



Old Fitzhugh Road Historic District Post Oak Preservation Solutions | Surveyed 2024 Item 3.

#### **IDENTIFICATION**

ADDRESS 310 Old Fitzhugh Road			
CITY/TOWN Dripping Springs			
	STATE TX		
HISTORIC NAME Old Dripping Springs Telephone Office			
CURRENT NAME Dog 'N' Bone			
LONG -98.088	3820		
PARCEL# R17923			
LEGAL DESCRIPTION ABS 415 PHILIP A SMITH SURVEY 0.63 AC			
GEO#90401232			
OWNER NAME Dog 'N' Bone LLC			
OWNER ADDRESS 310 Old Fitzhugh Road			
Dripping Springs, TX 78620			
	prings Telephone LONG -98.088 PHILIP A SMITH S C ugh Road		



 HISTORIC USE
 Domestic / Single Dwelling; Industry / Communications

 CURRENT USE
 Commerce / Bar

CATEGORY Building Site Structure Object	ACREAGE 0.63	
ARCHITECTURAL STYLE(S) National Folk - Pyramidal F	amily	
NO. OF STORIES 1	PLAN Rectangular	
ROOF TYPE Hipped, shed	ROOF MATERIAL Corrugated metal	
WALL CLADDING Coursed rubble limestone	WINDOWS Historic Replacement	
FRONT PORCH TYPE/PLACEMENT Centered on the w	vest (primary) elevation with a shed roof, square wood posts, and a concrete deck	
with coursed rubble limestone skirting		
with coursed rubble limestone skirting	mestone exterior walls, pyramidal hipped roof, square massing, symmetrical front	
with coursed rubble limestone skirting CHARACTER-DEFINING FEATURES Coursed rubble lir facade		
with coursed rubble limestone skirting CHARACTER-DEFINING FEATURES Coursed rubble lir facade LANDSCAPE FEATURES The building sits near the sout	mestone exterior walls, pyramidal hipped roof, square massing, symmetrical front	

ANCILLARY STRUCTURES No Xered stage near the northwest corner of the parcel, food truck near the center of the parcel

#### **ARCHITECTURAL HISTORY**

CONSTRUCTION DATE 1923

DISTRICT PERIOD OF SIGNIFICANCE 1881-1970

## MOVED No Yes, Date

**HISTORIC CONTEXT** Around 1923, Samp McLendon built the small house north of his 1912 house (Resource 21A) and moved the telephone switchboard there. Ila Mae Horner and her husband Wallace moved into the house and Ila Mae took over as switchboard operator, a position she held for 37 years (until 1960). In 1962 James O. Roberts purchased the building and added the rock veneer at that time. The property later passed to Mary Alice Roberts (1998), Alsia Ferrer (2015), and was rehabilitated as the Dog 'N' Bone business ca. 2019.

#### **PRIORITY ASSESSMENT**

PRIORITY High Medium Low

INTEGRITY	Location	Setting Design	Materials	Workmanship	Feeling	Association	Not historic-age
-----------	----------	----------------	-----------	-------------	---------	-------------	------------------

ALTERATIONS C. 1962, exterior stone veneer installed; c. 2019, rehabilitated and converted to commercial use.

**NOTES** The gravel drives and parking lot, which cover a significant portion of the parcel, somewhat detract from the integrity of setting and the feeling/association of a rural landscape. Potentially eligible for listing on the NRHP due to its association with the early twentieth century development of telecommunications in Dripping Springs.

ENDANGERED No Yes



Google Earth 2023

# PHOTOGRAPHS



View E | West (primary) elevation



View SE | West (primary) and north elevations

В

ANCILLARY STRUCTURE #27B	
CATEGORY Building Site Structure Object	CONSTRUCTION DATE c. 2019
CURRENT USE Recreation	HISTORIC USE n/a, not historic age
NO. OF STORIES 1	EXTERIOR WALL CLADDING Corrugated metal
ROOF TYPE Shed	ROOF MATERIAL Corrugated metal
NOTES	

PRIORITY ASSESSMENT
PRIORITY High Medium Low
INTEGRITYLocationSettingDesignMaterialsWorkmanshipFeelingAssociationNot historic-age
ALTERATIONS Not historic-age; no alterations noted.
NOTES

# PHOTOGRAPH



View NE | West and south elevations

С

ANCILLARY STRUCTURE #27C	
CATEGORY Building Site Structure Object	CONSTRUCTION DATE c. 2019
CURRENT USE Commerce / Restaurant (food truck)	HISTORIC USE n/a; not historic-age
NO. OF STORIES 1	EXTERIOR WALL CLADDING Aluminum
ROOF TYPE Flat	ROOF MATERIAL Aluminum
NOTES	

PRIORITY ASSESSMENT
PRIORITY High Medium Low
INTEGRITYLocationSettingDesignMaterialsWorkmanshipFeelingAssociationNot historic-age
ALTERATIONS Not historic-age; no alterations noted.
NOTES

# PHOTOGRAPH



View E | West elevation



Old Fitzhugh Road Historic District

Post Oak Preservation Solutions | Surveyed 2024

Item 3.

#### **IDENTIFICATION**

ADDRESS 301 Old Fitzhug	h Road	
CITY/TOWN Dripping Spri	ngs	
COUNTY Hays		STATE TX
HISTORIC NAME Minnie	Horner House	
CURRENT NAME n/a		
LAT 30.195608	LONG -	98.089345
PARCEL# R17918	I	
LEGAL DESCRIPTION A	3S 415 P A SMITH S	SURVEY 0.50 AC
GEO#90401224		
OWNER NAME Three Zer	o One Old Fitzhugl	h LLC
OWNER ADDRESS 421 S	portsplex Dr Ste C	
Dripp	ing Springs, TX 780	620



HISTORIC USE Domestic / Single Dwelling CURRENT USE Domestic / Single Dwelling

**ARCHITECTURAL INFORMATION** CATEGORY Building Site Structure Object **ACREAGE** 0.50 ARCHITECTURAL STYLE(S) Minimal Traditional **NO. OF STORIES** 1 **PLAN** Rectangular **ROOF MATERIAL** Corrugated metal ROOF TYPE Front gable, shed WALL CLADDING Aluminum lap WINDOWS Historic Replacement WINDOW MATERIAL/CONFIGURATION Aluminum-frame, double-hung, horizontal 2/2 FRONT PORCH TYPE/PLACEMENT Recessed into southeast corner with square wood posts and a concrete deck with limestone apron CHARACTER-DEFINING FEATURES Exposed rafter tails, aluminum-frame windows, limestone porch apron LANDSCAPE FEATURES The building sits near the northeast corner of the parcel. Grassy lawn and trees cover the remainder of the parcel. NOTES ANCILLARY STRUCTURES No Yes

## **ARCHITECTURAL HISTORY**

CONSTRUCTION DATE 1950	DISTRICT PERIOD OF SIGNIFICANCE 1881-1970

# MOVED No Yes, Date

**HISTORIC CONTEXT** P.L. Turner sold to W.A. and IIa Mae Horner in 1930. A house was constructed on the property in 1950, later home to their daughter Minnie. Minnie Horner provided ice to the community from the 1920s through 1950s and kept an icehouse in a small insulated wood building downtown. Mrs. Horner also sold milk, cream, and butter, and often would sell her goods from her Model T coupe. The Horners sold the property to Virgil and Bonnie Prescott, and it remained in their family until 2018 when it was sold to Barbara Jannard.

PRIORITY ASSESSMENT
PRIORITY High Medium Low
INTEGRITY 🛛 Location 🖾 Setting 🖾 Design 🗍 Materials 🖾 Workmanship 🖾 Feeling 🖾 Association 🗍 Not historic-age
ALTERATIONS Possibly historic-age addition on north elevation; non-original aluminum lap siding.
NOTES



Google Earth 2023

# PHOTOGRAPHS



View W | East (primary) elevation



View SW | East (primary) and north elevations



Old Fitzhugh Road Historic District Post Oak Preservation Solutions | Surveyed 2024 Item 3.

**IDENTIFICATION** 

ADDRESS 250 Old Fitzhugh Roac	1		
CITY/TOWN Dripping Springs			
COUNTY Hays		STATE TX	
HISTORIC NAME W.S. McClendo	n House and Tele	ephone Exchange	
CURRENT NAME n/a			
LAT 30.195130	30.195130 LONG -98.088955		
PARCEL# R121424			
LEGAL DESCRIPTION CANNON	ESTATES WEST,	Lot 7B, ACRES	
0.888			Augusta
OWNER NAME Haydon, Charles	W & Sherry E		
OWNER ADDRESS 601 Gatlin Cr	eek Rd		
Dripping Spri	ngs, TX 78620		
HISTORIC USE Domestic / Single	Dwelling		



ARCHITECTURAL INFORMATION

CURRENT USE Domestic / Single Dwelling

CATEGORY Building Site Structure Object	ACREAGE 0.888	
ARCHITECTURAL STYLE(S) Folk Victorian		
NO. OF STORIES 1	PLAN T-plan	
ROOF TYPE Cross gable	ROOF MATERIAL Standing seam metal	
WALL CLADDING Wood clapboard	WINDOWS Historic Replacement	

WINDOW MATERIAL/CONFIGURATION Wood-sash, double-hung, 2/2

**FRONT PORCH TYPE/PLACEMENT** Extends across south 2/3 of west (primary) elevation with a hipped roof, turned wood columns, wood railings, and a wood deck.

**CHARACTER-DEFINING FEATURES** Brick chimney on the south elevation, turned wood porch columns, partial-width inset front porch, angled exterior at projecting front gable purpose-built to house the telephone switchboard.

**LANDSCAPE FEATURES** The building sits near the southwest corner of the parcel. A wood picket fence surrounds the house on the west, north, and south elevations. A circular gravel drive wraps around a grassy landscaping bed between OFR and the picket fence. Grass, trees, and shrubs cover the remainder of the parcel.

NOTES

**ANCILLARY STRUCTURES** No Yes Shed near the northeast corner of the main building, shed near the east side of the parcel

Item 3.

#### **ARCHITECTURAL HISTORY**

CONSTRUCTION DATE c. 1900

DISTRICT PERIOD OF SIGNIFICANCE 1881-1970

MOVED No Yes, Date

**HISTORIC CONTEXT** W. S. "Samp" McLendon home built 1912 with a unique angled room in projecting front gable to house telephone switchboard. The only L-plan dwelling remaining in the city (per HHM). Restored in 1995 by Charlie Haydon.

#### **PRIORITY ASSESSMENT**

PRIORITY High Medium Low

INTEGRITY Accation Setting Design Materials Workmanship Feeling Association Not historic-age

ALTERATIONS C. 2003, east elevation addition; non-historic windows; non-historic front door.

**NOTES** Potentially individually eligible for the NRHP due to its association with early twentieth century development of telecommunications in Dripping Springs.

#### ENDANGERED No Yes



Google Earth 2023

# PHOTOGRAPHS



View E | West (primary) elevation



View NE | West (primary) and south elevations

OLD FITZHUGH ROAD HISTORIC DISTRICT | RESOU

Item 3.

в

# ANCILLARY STRUCTURE #31B

CATEGORY Building Site Structure Object	CONSTRUCTION DATE Unknown, historic-age	
CURRENT USE Outbuilding	HISTORIC USE Outbuilding	
NO. OF STORIES 1	EXTERIOR WALL CLADDING Unknown, not visible from ROW	
ROOF TYPE Gable	ROOF MATERIAL Corrugated metal	
NOTES Along the east (rear) side of the parcel surrounded by trees, and shrubs; limited visibility from OEP		

**NOTES** Along the east (rear) side of the parcel, surrounded by trees, grass, and shrubs; limited visibility from OFR.

# PRIORITY ASSESSMENT

PRIORITY High Medium Low	
INTEGRITY	nanship 🛛 Feeling 🖾 Association 🗌 Not historic-age
ALTERATIONS Unknown - not visible from public ROW.	
<b>NOTES</b> Building appears on 1962 historic aerial photograph.	

# PHOTOGRAPH



Google Earth 2017 Aerial | Roof

OLD FITZHUGH ROAD HISTORIC DISTRICT | RESOU

Item 3.

С

# ANCILLARY STRUCTURE #31C

CATEGORY Building Site Structure Object	CONSTRUCTION DATE Unknown, historic-age	
CURRENT USE Outbuilding	HISTORIC USE Outbuilding	
NO. OF STORIES 1	EXTERIOR WALL CLADDING Unknown, not visible from ROW	
ROOF TYPE Hipped	ROOF MATERIAL Asphalt shingle	
<b>NOTES</b> Located to the east of the main house; surrounded by trees, grass, and shrubs; limited visibility from OFR.		

PRIORITY ASSESSMENT

PRIORITY High Medium Low
INTEGRITY
ALTERATIONS Unknown - not visible from public ROW.
NOTES Building appears on 1962 historic aerial photograph

# PHOTOGRAPH



Google Earth 2017 Aerial | Roof



Old Fitzhugh Road Historic District

Item 3.

#### **IDENTIFICATION**

ADDRESS 251 Old Fitzhugh Road			
CITY/TOWN Dripping Springs			
COUNTY Hays	STATE TX		
HISTORIC NAME Walter and Gertrude Clayton House			
CURRENT NAME n/a			
LAT 30.195015	LAT 30.195015 LONG -98.089481		
PARCEL# R17920			
LEGAL DESCRIPTION A0415 PHILIP A SMITH SURVEY, ACRES 0.37			
OWNER NAME Casedy, Maureen N			
OWNER ADDRESS 910 County Road 126A			
Kingsland, TX 78639			

Post Oak Preservation Solutions | Surveyed 2024

 HISTORIC USE
 Domestic / Single Dwelling

 CURRENT USE
 Domestic / Single Dwelling

ARCHITECTURAL INFORMATION	
CATEGORY Building Site Structure Object	ACREAGE 0.37
ARCHITECTURAL STYLE(S) Minimal Traditional	
NO. OF STORIES 1.5	PLAN Rectangular
ROOF TYPE Front gable	ROOF MATERIAL Corrugated metal
WALL CLADDING Wood clapboard	WINDOWS Historic Replacement

**WINDOW MATERIAL/CONFIGURATION** Largely replacement: vinyl frame, double hung, 6/6. One extant historic window on the north elevation: wood frame, double hung, Queen Anne style multi-lite/1.

**FRONT PORCH TYPE/PLACEMENT** Centered 1-bay stoop with a front gable bracketed awning and a concrete deck with limestone apron. Deck extends beyond the awning footprint. Side 1-bay stoop on east end of north elevation with a front gable roof, square wood posts, and concrete deck.

CHARACTER-DEFINING FEATURES Overhanging eaves with exposed rafter tails, minimal detailing

**LANDSCAPE FEATURES** The building sits near the east side of the parcel. A stone sidewalk leads from OFR to the primary entrance. A gravel drive leads from OFR to the carport located to the north of the building. A chainlink fence surrounds the yard behind the house. Trees, shrubs, and grass covers the remainder of the property.

NOTES

**ANCILLARY STRUCTURES** No Yes Carport to the north of the main building, shed to the west of the main building

## **ARCHITECTURAL HISTORY**

CONSTRUCTION DATE c. 1951

DISTRICT PERIOD OF SIGNIFICANCE 1881-1970

MOVED No Yes, Date

**HISTORIC CONTEXT** Originally part of the I.V. and Katie Davis tract, subdivided and sold to JW Butler in 1949. Walter and Gertrude Clayton purchased it in 1951 and built a home. Stayed in the Clayton family until sold to James and Martha Flaherty in 1980s, then Richard and Katherine Wright, Tim Wright, and Maureen Casedy (1994).

## **PRIORITY ASSESSMENT**

PRIORITY High Medium Low			
INTEGRITY			
ALTERATIONS Non-original windows; non-original front door; possible historic-age rear addition and side porch on north elevation.			
NOTEC			
NOTES			

## LOCATION MAP



Google Earth 2023

Δ

# PHOTOGRAPHS



View W | East (primary) elevation



View SW | East (primary) and north elevations

В

ANCILLARY STRUCTURE #32B	
CATEGORY Building Site Structure Object	CONSTRUCTION DATE c. 2000
CURRENT USE Carport	HISTORIC USE n/a; not historic-age
NO. OF STORIES 1	EXTERIOR WALL CLADDING Lap siding in gables
ROOF TYPE Front gable	ROOF MATERIAL Corrugated metal
NOTES	

PRIORITY ASSESSMENT
PRIORITY High Medium Low
INTEGRITYLocationSettingDesignMaterialsWorkmanshipFeelingAssociationNot historic-age
ALTERATIONS Not historic-age; no alterations noted.
NOTES

# PHOTOGRAPH



View SW | East and north elevations

С

ANCILLARY STRUCTURE #32C	
CATEGORY Building Site Structure Object	CONSTRUCTION DATE c. 2000
CURRENT USE Shed	HISTORIC USE n/a; not historic-age
NO. OF STORIES 1	EXTERIOR WALL CLADDING Vertical wood plank
ROOF TYPE Gable	ROOF MATERIAL Corrugated metal
NOTES	

PRIORITY ASSESSMENT
PRIORITY High Medium Low
INTEGRITY Location Setting Design Materials Workmanship Feeling Association Not historic-age
ALTERATIONS Not historic-age; no alterations noted.
NOTES

# PHOTOGRAPH



D

ANCILLARY STRUCTURE #32D	
CATEGORY Building Site Structure Object	CONSTRUCTION DATE c. 2016
CURRENT USE Shed	HISTORIC USE n/a; not historic-age
NO. OF STORIES 1	EXTERIOR WALL CLADDING Unknown, not visible from ROW
ROOF TYPE Gable	ROOF MATERIAL Metal
NOTES	

PRIORITY ASSESSMENT
PRIORITY High Medium Low
INTEGRITYLocationSettingDesignMaterialsWorkmanshipFeelingAssociationNot historic-age
ALTERATIONS Not historic-age; no alterations noted.
NOTES

# PHOTOGRAPH



View Google Earth 2023 Aerial | Roof



Old Fitzhugh Road Historic District Post Oak Preservation Solutions | Surveyed 2024

IDENTIFICATION					
ADDRESS 215 Old Fitzhug	gh Road				
CITY/TOWN Dripping Spr	rings				
COUNTY Hays STATE TX		TATE TX			
HISTORIC NAME K. M. D	Davis House				
CURRENT NAME n/a			Laktha .		4 A
<b>LAT</b> 30.194724	04724 LONG -98.089560				
PARCEL# R17921				attest y	A A A A A A A A A A A A A A A A A A A
LEGAL DESCRIPTION A	BS 415 9-2316-02-19 P A SMIT	TH SURVEY			
1.789 AC GEO#90401229					
OWNER NAME 215 Old F	Fitzhugh Limited Partnership				
OWNER ADDRESS 350	Dripping Springs Ranch RD				
Dripping Springs, TX 78620					
HISTORIC USE Domestic	: / Single Dwelling				
CURRENT USE Domestic	c / Single Dwelling				

ARCHITECTURAL INFORMATION		
CATEGORY Building Site Structure Object	ACREAGE 1.789	
ARCHITECTURAL STYLE(S) Craftsman		
NO. OF STORIES 1	PLAN L-plan	
ROOF TYPE Cross gable	ROOF MATERIAL Corrugated metal	
WALL CLADDING Wood clapboard, limestone veneer on	WINDOWS Historic Replacement	
addition west (rear) elevation		
WINDOW MATERIAL/CONFIGURATION Wood frame, double hung, 1/1 with non-historic exterior aluminum frame storm windows		

**FRONT PORCH TYPE/PLACEMENT** Centered on the historic east (primary) elevation with a clipped front gable roof, tapered wood posts, non-original wood railings, and a concrete deck with limestone apron.

CHARACTER-DEFINING FEATURES Exposed rafter tails, tapered porch posts, clipped roof gables, projecting front porch

**LANDSCAPE FEATURES** The building sits near the northeast corner of the parcel. A wire fence atop a low limestone wall extends along the east side of the parcel between the house and OFR. A gravel drive extends from OFR to the south of the building. A stone sidewalk leads from the drive to the west (rear) elevation entrance. Grass covers the remainder of the parcel with some scattered trees.

**NOTES** The house has two side-by-side primary entrances on the east elevation. Both doors are replacements.

**ANCILLARY STRUCTURES** No Yes I. V. Davis, Jr. House Addition near the southeast corner of the parcel, shed to the west of the main building

### **ARCHITECTURAL HISTORY**

CONSTRUCTION DATE c. 1941

DISTRICT PERIOD OF SIGNIFICANCE 1881-1970

MOVED No Yes, Date

**HISTORIC CONTEXT** Built by local carpenter (per HHM). Katie Davis dismantled the main portion of the ca. 1902 home directly south to construct the residence. Roark gave the building a high preservation priority rating due it being one of the few "traditional family farms that were once common within the study area." Waits states Katie Davis never lived in the house but rented it out.

#### **PRIORITY ASSESSMENT**

PRIORITY High Medium Low

INTEGRITY Sction Setting Design Materials Workmanship Feeling Association Not historic-age

**ALTERATIONS** c. 1980, north ell addition; non-historic front doors

**NOTES** The c. 1980 addition is significant in size, but it is compatible with the existing building and does not overly detract from the integrity of the building.

### ENDANGERED No Yes

#### **LOCATION MAP**




Google Earth 2023

Α

# PHOTOGRAPHS



View W | East (primary) elevation



View NW | East (primary) and south elevations

Δ



View NE | West (rear) and south elevations

OLD FITZHUGH ROAD HISTORIC DISTRICT | RESOUR

## **ANCILLARY STRUCTURE #33B**

CATEGORY Building Site Structure Object	CONSTRUCTION DATE c. 1916
CURRENT USE Shed	HISTORIC USE Domestic / Single Dwelling
NO. OF STORIES 1	EXTERIOR WALL CLADDING Wood clapboard
ROOF TYPE Side gable	ROOF MATERIAL Corrugated metal

**NOTES** Waits stated this was a two-room 1916 addition to the original 1902 house. The main building was torn down in 1941, and Bradley Davis used the addition for storage. Roark assigned a high preservation priority rating due its role as one of the few "traditional family farms that were once common within the study area."

#### **PRIORITY ASSESSMENT**

**PRIORITY** High Medium Low

INTEGRITY ALocation Setting Design Materials Workmanship Feeling Association Not historic-age

**ALTERATIONS** Loss of the main portion of the house occurred during the period of significance. Additional alterations include replacement front doors and concealed windows.

**NOTES** This building is one of the oldest remaining dwellings in the area, and retains its limestone foundation and most of its original clapboard siding.

ENDANGERED No Yes

#### PHOTOGRAPH



View SW | East (primary) and north elevations

OLD FITZHUGH ROAD HISTORIC DISTRICT | RESOUR

С

# **ANCILLARY STRUCTURE #33C**

CATEGORY Building Site Structure Object	CONSTRUCTION DATE c. 1970	
CURRENT USE Shed	HISTORIC USE Agriculture / Shed	
NO. OF STORIES 1	EXTERIOR WALL CLADDING Corrugated metal	
ROOF TYPE Shed         ROOF MATERIAL Corrugated metal		
NOTES Although one of the few remaining agricultural outbuildings in the study area, this structure was constructed ca. 1970 and does not		


have associations with the early development of the property.

## **PRIORITY ASSESSMENT**

PRIORITY High Medium Low
INTEGRITY 🛛 Location 🖾 Setting 🖾 Design 🖾 Materials 🖾 Workmanship 🖾 Feeling 🖾 Association 🗔 Not historic-age
ALTERATIONS No alterations noted.
NOTES

ENDANGERED No Yes

## PHOTOGRAPH





Old Fitzhugh Road Historic District Post Oak Preservation Solutions | Surveyed 2024 Item 3.

#### **IDENTIFICATION**

ADDRESS 216 Old Fitzhugh Road CITY/TOWN Dripping Springs			
COUNTY Hays	S	STATE TX	
HISTORIC NAME n/a, not historic age			
CURRENT NAME n/a			
LAT 30.194779	LONG -98.088915		
PARCEL# R71262			
LEGAL DESCRIPTION M	YSTY'S ACRES LOT 11.00 A	<u>ر</u>	
OWNER NAME PKB Luna	Enterprises LLC		
OWNER ADDRESS 1510	E Creek Dr		
Dripp	ing Springs, TX 78620		
HISTORIC USE n/a, not hi	istoric age		
CURRENT USE Domestic	/ Single Dwelling		

ARCHITECTURAL INFORMATION		
CATEGORY Building Site Structure Object ACREAGE 1.00		
ARCHITECTURAL STYLE(S) No style		
NO. OF STORIES 2	PLAN Rectangular	
ROOF TYPE Side gable	ROOF MATERIAL Standing seam metal	
WALL CLADDING Limestone veneer, wood clapboard	WINDOWS Historic Replacement	
WINDOW MATERIAL/CONFIGURATION Double hung, 1/1		
FRONT PORCH TYPE/PLACEMENT Extends across the full w	vest (primary) elevation with a shed roof, square wood posts, and a concrete	
deck.		
CHARACTER-DEFINING FEATURES Gabled dormers, limesto		
_	ne parcel. A gravel drive leads from OFR to the garage. Grassy lawn covers	
the remainder of the parcel with some trees at the southwest corner.		
NOTES		
ANCILLARY STRUCTURES No Yes Garage to the north of the main building		

## **ARCHITECTURAL HISTORY**

CONSTRUCTION DATE 1999

DISTRICT PERIOD OF SIGNIFICANCE 1881-1970

## MOVED No Yes, Date

**HISTORIC CONTEXT** Original lot was part of the land sold from J.A. Smith to Dr. E.P. Shelton in 1898. Later belonged to Edgar V. Shelton (1954), John E. Shelton (1962), and Clarence Shelton (1968) who subdivided the lot. Misty and Russell Shelton built home 1996. Later sold to Lori McCarter (2002) and Karen Shelton Britsch (2006). Now owned by PKB Luna Enterprises LLC.

PRIORITY ASSESSMENT
PRIORITY High Medium Low
INTEGRITY Location Setting Design Materials Workmanship Feeling Association Not historic-age
ALTERATIONS Not historic-age; no alterations noted
NOTES

## LOCATION MAP



Google Earth 2023



В

ANCILLARY STRUCTURE #34B	
CATEGORY Building Site Structure Object	CONSTRUCTION DATE 2003
CURRENT USE Garage	HISTORIC USE n/a, not historic age
NO. OF STORIES 1	EXTERIOR WALL CLADDING Wood clapboard
ROOF TYPE Front gable	ROOF MATERIAL Corrugated metal
NOTES	

PRIORITY ASSESSMENT
PRIORITY High Medium Low
INTEGRITYLocationSettingDesignMaterialsWorkmanshipFeelingAssociationNot historic-age
ALTERATIONS Not historic-age; no alterations noted.
NOTES

# PHOTOGRAPH





Old Fitzhugh Road Historic District

Post Oak Preservation Solutions | Surveyed 2024

Item 3.

## **IDENTIFICATION**

ADDRESS 214 Old Fitzhugh Road	d	
CITY/TOWN Dripping Springs		The second se
COUNTY Hays	STATE TX	
HISTORIC NAME n/a		
CURRENT NAME n/a		
LAT 30.194438	LONG -98.088848	
PARCEL# R91736		
LEGAL DESCRIPTION CLAREN	ICE T SHELTON THE, LOT 2, ACRES	
1.06		
OWNER NAME Green, Kathy Ar	in Huey & Robert	
OWNER ADDRESS 9003 Fairw	ay Hill Dr	
Austin, TX 7	78750	
HISTORIC USE n/a, not historic	age	
CURRENT USE Domestic / Sing	le Dwelling	

ARCHITECTURAL INFORMATION		
CATEGORY Building Site Structure Object	ACREAGE 1.06	
ARCHITECTURAL STYLE(S) Ranch		
NO. OF STORIES 1	PLAN Rectangular	
ROOF TYPE Cross gable	ROOF MATERIAL Asphalt shingle	
WALL CLADDING Stone veneer	WINDOWS Historic Replacement	
WINDOW MATERIAL/CONFIGURATION Vinyl frame, double hu	ung, 9/6	
concrete deck at grade. CHARACTER-DEFINING FEATURES Stone veneer, asymmetrica	al front gable	
_	the parcel, set back from OFR. A half-circle gravel drive extends from OFR t of the building; a paved driveway . A low stone wall extends along the	

ANCILLARY STRUCTURES No Yes

5

### **ARCHITECTURAL HISTORY**

CONSTRUCTION DATE 1999

DISTRICT PERIOD OF SIGNIFICANCE 1881-1970

## MOVED No Yes, Date

**HISTORIC CONTEXT** J.A. Smith built the first residence in 1883, later purchased in 1898 by Dr. E.P. Shelton. Shelton and his family resided in the home throughout his life. Later belonged to Edgar V. Shelton (1954), John E. Shelton (1962), and Clarence Shelton (1968) who subdivided the lot. The old home fell into disrepair and was demolished in the late twentieth century. Ruthie May and Jack Huey purchased the lot in 1998 and likely built the current dwelling soon after.

PRIORITY ASSESSMENT
PRIORITY High Medium Low
INTEGRITY Location Setting Design Materials Workmanship Feeling Association Not historic-age
ALTERATIONS Not historic-age; no alterations noted
NOTES

## LOCATION MAP



Google Earth 2023

5

# PHOTOGRAPHS





Old Fitzhugh Road Historic District Post Oak Preservation Solutions | Surveyed 2024 Item 3.

## **IDENTIFICATION**

ADDRESS 150 Old Fitzhug			
CITY/TOWN Dripping Spri	ings		
COUNTY Hays STATE TX			
HISTORIC NAME I.C.P/ M	IcLendon House		
CURRENT NAME n/a			
LAT 30.194211	LONG -98.0892	213	
PARCEL# R23576			
LEGAL DESCRIPTION W	T CHAPMAN #2 BLK N PT	6 ABS 415 PA	
SMITH AC 0.28. 9-2210-03-	02 GEO#90403766		
OWNER NAME Scott, Joh	n Jr		
OWNER ADDRESS PO BO	ox 115		
Dripp	ing Springs, TX 78620		and the second s
HISTORIC USE Domestic	/ Single Dwelling; Industry	/ Communication	 IS
CURRENT USE Domestic	/ Single Dwelling		

	ACREAGE 0.28	
ARCHITECTURAL STYLE(S) National Folk - Massed-Plan		
NO. OF STORIES 1	PLAN Rectangular	
ROOF TYPE Gable	ROOF MATERIAL Corrugated Metal	
WALL CLADDING Aluminum lap siding	WINDOWS Historic Replacement	
WINDOW MATERIAL/CONFIGURATION Wood frame, do	uble hung, 2/2. Non-historic metal storms cover all windows.	
FRONT PORCH TYPE/PLACEMENT Recessed into the southwest corner of the building. Infilled since the 1988 HHM survey.		
FRONT PORCH TYPE/PLACEMENT Recessed into the so	uthwest corner of the building. Infilled since the 1988 HHM survey.	
FRONT PORCH TYPE/PLACEMENT Recessed into the so	uthwest corner of the building. Infilled since the 1988 HHM survey.	
CHARACTER-DEFINING FEATURES Pitched gable roof, c		
CHARACTER-DEFINING FEATURES Pitched gable roof, c LANDSCAPE FEATURES The building sits at the northwest	entral limestone chimney, minimal detailing	
CHARACTER-DEFINING FEATURES Pitched gable roof, c LANDSCAPE FEATURES The building sits at the northwest	entral limestone chimney, minimal detailing	
<b>CHARACTER-DEFINING FEATURES</b> Pitched gable roof, c <b>LANDSCAPE FEATURES</b> The building sits at the northwest privacy fence surrounds the yard to the south and east of the n perimeter.	entral limestone chimney, minimal detailing	
<b>CHARACTER-DEFINING FEATURES</b> Pitched gable roof, c <b>LANDSCAPE FEATURES</b> The building sits at the northwest privacy fence surrounds the yard to the south and east of the m perimeter.	entral limestone chimney, minimal detailing	
<b>CHARACTER-DEFINING FEATURES</b> Pitched gable roof, c <b>LANDSCAPE FEATURES</b> The building sits at the northwest privacy fence surrounds the yard to the south and east of the n perimeter.	entral limestone chimney, minimal detailing	
CHARACTER-DEFINING FEATURES Pitched gable roof, c LANDSCAPE FEATURES The building sits at the northwest privacy fence surrounds the yard to the south and east of the n	entral limestone chimney, minimal detailing	

#### **ARCHITECTURAL HISTORY**

CONSTRUCTION DATE 1890	DISTRICT PERIOD OF SIGNIFICANCE 1881-1970

**MOVED** No Yes, Date

**HISTORIC CONTEXT** Unnamed DS library source claims this is the I.C.P. McLendon House built in 1884 which later housed the telephone exchange until his son Samp built a new house at 115 OFR in 1912. The McLendon family sold the property to O.V. Stubbs in 1921. Subsequent sales of the property include to J.E. Spaw in 1925, I.D. Hedges in 1934, D.W. Crenshaw in 1936, O.J. Bean in 1937, John W. Ireland in 1957, and Bessie Ireland Scott in 1971.

Roark refers to the home as the Patton house, although deed records do not suggest he ever owned the property. If the source material is accurate, this is one of the oldest remaining homes in the district.

**PRIORITY ASSESSMENT** 

PRIORITY High Medium Low

INTEGRITY 🛛 Location 🖾 Setting 🖾 Design 🗍 Materials 🗍 Workmanship 🖾 Feeling 🖾 Association 🗍 Not historic-age

ALTERATIONS Post-1988, infilled front porch; non-original aluminum lap siding; non-original window and door surrounds.

**NOTES** Despite alterations to the porch and materials, the property retains high priority as one of the oldest extant dwellings in the district and for its association with the early development of telecommunications in Dripping Springs.

**ENDANGERED** No Yes Building is leaning/sinking

#### **LOCATION MAP**



Google Earth 2023

# PHOTOGRAPHS



View NE | West and south elevations



View E | West elevation

OLD FITZHUGH ROAD HISTORIC DISTRICT | RESOUR

В


# ANCILLARY STRUCTURE #36B

CATEGORY Building Site Structure Object	CONSTRUCTION DATE 1910	
CURRENT USE Garage	HISTORIC USE Outbuilding	
NO. OF STORIES 1	EXTERIOR WALL CLADDING Vertical wood plank	
ROOF TYPE Side Gable	ROOF MATERIAL Corrugated metal	
<b>NOTES</b> One of the few remaining historic-age outbuildings associated with early twentieth century development.		

## **PRIORITY ASSESSMENT**

PRIORITY High Medium Low
INTEGRITY 🖾 Location 🖾 Setting 🖾 Design 🖾 Materials 🖾 Workmanship 🖾 Feeling 🖾 Association 🗌 Not historic-age
ALTERATIONS Replacement roof; non-original wood plank doors cover what appear to be historic wood doors with glazing.
NOTES

## PHOTOGRAPH



View E | West elevation



Item 3.

#### **IDENTIFICATION**

ADDRESS 102 Old Fitzhugh Road			
CITY/TOWN Dripping Springs			
COUNTY Hays		STATE TX	
HISTORIC NAME W.T. Chapman E	Boarding House		
CURRENT NAME Eclectic Innovat	tive Solutions LLC	2	
LAT 30.193815 LONG -98.089213			
PARCEL# R23575			
LEGAL DESCRIPTION WT CHAP	PMAN #2 9-2210-	03-03 BLK S PT	
OF 6 & ABS 415 P A SMITH SURVEY	0.443 AC* GEO#	490403765	
OWNER NAME Weeton Properties	s LLC		
OWNER ADDRESS 6433 Soter Pl	kwy		-
Austin, TX 78	735		

Old Fitzhugh Road Historic District Post Oak Preservation Solutions | Surveyed 2024



HISTORIC USE Domestic / Boarding House; Domestic / Single Dwelling CURRENT USE Commerce / Business

ARCHITECTURAL INFORMATION		
CATEGORY Building Site Structure Object	ACREAGE 0.443	
ARCHITECTURAL STYLE(S) No Style	· · ·	
NO. OF STORIES 2	PLAN Cross	
ROOF TYPE Cross gable	ROOF MATERIAL Standing seam metal	
WALL CLADDING Fiber cement and stone veneer	WINDOWS Historic Replacement	
WINDOW MATERIAL/CONFIGURATION Vinyl frame, fixed pane with simulated check rail and divided lite grills		
FRONT PORCH TYPE/PLACEMENT Centered on the south (primary) elevation below an enclosed second-story. Features tapered wood		
columns atop stone piers and a concrete slab deck at grade.		

CHARACTER-DEFINING FEATURES Cross-gable massing, limestone veneer exterior walls

**LANDSCAPE FEATURES** The main building is located at the northwest corner of the parcel. A stepped stone wall extends along the west elevation of the main building. A secondary building is located at the southwest corner of the parcel and a carport and trash corral is located near the northeast corner of the parcel. A paved parking lot covers the remainder of the parcel with some landscaping beds and trees.

NOTES

**ANCILLARY STRUCTURES** No Yes Secondary building at the south end of the parcel, carport and trash corral near the northeast corner of the parcel

OLD FITZHUGH ROAD HISTORIC DISTRICT | RESOUR

#### **ARCHITECTURAL HISTORY**

### CONSTRUCTION DATE 1881

DISTRICT PERIOD OF SIGNIFICANCE 1881-1970

## MOVED No Yes, Date

**HISTORIC CONTEXT** In 1881, W.T. Chapman platted the townsite, and the Austin-Fredericksburg Road (roughly present-day Mercer Street) was the main commercial core of the community. That year the first school opened, Dripping Springs Academy, and Chapman constructed a two-story boarding house across Fitzhugh Road to house students. The building was later converted to a residence, and was remodeled several times throughout the twentieth century, most recently ca. 2016 when the entire exterior, and likely interior, was substantially altered.

#### **PRIORITY ASSESSMENT**

PRIORITY High Medium Low

INTEGRITY Accation Design Materials Workmanship Feeling Association Not historic-age

**ALTERATIONS** Original building was remodeled and extensively altered beyond recognition c. 2016. Current structure retains similar form and massing, but materials and proportions have been changed. Current building is unrecognizable as an historic 1881 boarding house and residence.

NOTES

ENDANGERED No Yes

#### LOCATION MAP



Google Earth 2023

Α

# PHOTOGRAPHS



## View NE | South (primary) and west elevations



View SE | North and west elevations

в

ANCILLARY STRUCTURE #37B	
CATEGORY Building Site Structure Object	CONSTRUCTION DATE 2016
CURRENT USE Other / Carport and trash corral	HISTORIC USE n/a; not historic age
NO. OF STORIES 1	EXTERIOR WALL CLADDING Stone veneer
ROOF TYPE Shed	ROOF MATERIAL Standing seam metal
NOTES	

PRIORITY ASSESSMENT
PRIORITY High Medium Low
INTEGRITY Location Setting Design Materials Workmanship Feeling Association Not historic-age
ALTERATIONS Not historic-age; no alterations noted.
NOTES

# PHOTOGRAPH



View NE | South (primary) and west elevations

С

ANCILLARY STRUCTURE #37C	
CATEGORY Building Site Structure Object	CONSTRUCTION DATE 2016
CURRENT USE Commerce / Business	HISTORIC USE n/a; not historic age
NO. OF STORIES 1.5	EXTERIOR WALL CLADDING Fiber cement, stone veneer
ROOF TYPE Hipped, gable	ROOF MATERIAL Standing seam metal
NOTES	

PRIORITY ASSESSMENT
PRIORITY High Medium Low
INTEGRITY Location Setting Design Materials Workmanship Feeling Association Not historic-age
ALTERATIONS Not historic-age; no alterations noted.
NOTES

# PHOTOGRAPH





Old Fitzhugh Road Historic District

Post Oak Preservation Solutions | Surveyed 2024

Item 3.

#### **IDENTIFICATION**

ADDRESS 100 Old Fitzhugh Road		
CITY/TOWN Dripping Springs		
COUNTY Hays		STATE TX
HISTORIC NAME D.W. Crenshaw / John E. Spaw House		
CURRENT NAME n/a		
LAT 30.193653	LONG -98.088	678
PARCEL# R17947		
LEGAL DESCRIPTION A0415 PHILIP A SMITH SURVEY, ACRES 3.17		
OWNER NAME PKB Bebe Enterprises LLC		
OWNER ADDRESS 1510 E Creek	Dr	
Dripping Spri	ngs, TX 78620	

 HISTORIC USE
 Domestic / Single Dwelling

 CURRENT USE
 Domestic / Single Dwelling

ARCHITECTURAL INFORMATION	
CATEGORY Building Site Structure Object	ACREAGE 3.17
ARCHITECTURAL STYLE(S) Craftsman	
NO. OF STORIES 1	PLAN Rectangular
ROOF TYPE Cross-gable	ROOF MATERIAL Corrugated metal
WALL CLADDING Wood clapboard	WINDOWS Historic Replacement
WINDOW MATERIAL/CONFIGURATION Wood-sash, double-h	nung, 1/1; historic wood-frame exterior screens

**FRONT PORCH TYPE/PLACEMENT** One bay roughly centered on the primary (south) elevation with a front-gable roof, tapered box posts on brick piers, and a concrete deck

CHARACTER-DEFINING FEATURES Exposed rafter tails, decorative exterior wood window screens

**LANDSCAPE FEATURES** The building sits near the southwest corner of the parcel. A gravel drive provides access from OFR. A low stone wall extends behind the main building. Mature trees surround the main building and the parcel perimeter and cluster at the center of the parcel. Trees, shrubs, and grass cover the remainder of the parcel.

**NOTES** The main building sits on piers, installed c. 2016 due to structural issues.

ANCILLARY STRUCTURES No Yes Shed near the northeast corner of the main building, shed at the north side of the parcel

#### **ARCHITECTURAL HISTORY**

#### CONSTRUCTION DATE c. 1925

DISTRICT PERIOD OF SIGNIFICANCE 1881-1970

#### **MOVED** No Yes, Date

**HISTORIC CONTEXT** Originally part of John Short Addition, eventually sold to I.C.P. McLendon, then John R. Hamilton (1886), R.H. Haines (1899), J.B. Middlebrooks (1906), and W.L. Dye (1916). D.W. Crenshaw and wife purchased in 1925 and demolished old structure to construct new home. Remained in Crenshaw family until 1939, sold to J.E. Spaw in 1941. Remained in Spaw family until ca. 2011. One of the few parcels within the district that still engages in small-scale agriculture.

#### **PRIORITY ASSESSMENT**

**PRIORITY** High Medium Low

INTEGRITY 🛛 Location 🖾 Setting 🖾 Design 🖾 Materials 🖾 Workmanship 🖾 Feeling 🖾 Association

**ALTERATIONS** Possible early alterations prior to 1930; non-historic carport on north elevation; non-original porch railings; c. 2016, historic foundation removed and replaced with concrete piers

#### NOTES

**ENDANGERED** No Yes; Structural issues appear to have been addressed c. 2016 with concrete foundation piers. However, lower clapboards have not been replaced, leaving the apron and lower walls exposed to the elements and susceptible to rot and deterioration.

#### **LOCATION MAP**



Google Earth 2023

# PHOTOGRAPHS



View NE | South (primary) and west elevations



View SE | North and west elevations

OLD FITZHUGH ROAD HISTORIC DISTRICT | RESOUR

В

ANCILLARY STRUCTURE #38B	
CATEGORY Building Site Structure Object	CONSTRUCTION DATE c. 1925
CURRENT USE Outbuilding	HISTORIC USE Outbuilding
NO. OF STORIES 1	EXTERIOR WALL CLADDING Vertical wood plank
ROOF TYPE Gable	ROOF MATERIAL Corrugated metal
NOTES Associated with 1920s Crenshaw homestead and subsistence	farm/ranch

## **PRIORITY ASSESSMENT**

PRIORITY High Medium Low
INTEGRITY 🛛 Location 🖾 Setting 🖾 Design 🖾 Materials 🖾 Workmanship 🖾 Feeling 🖾 Association 🗔 Not historic-age
ALTERATIONS No significant alterations noted.
NOTEC
NOTES

# PHOTOGRAPH



С

ANCILLARY STRUCTURE #38C	
CATEGORY Building Site Structure Object	CONSTRUCTION DATE c. 2000
CURRENT USE Outbuilding	HISTORIC USE n/a; not historic-age
NO. OF STORIES 1	EXTERIOR WALL CLADDING Unknown; not visible from ROW
ROOF TYPE Flat	ROOF MATERIAL Metal
NOTES	

PRIORITY ASSESSMENT
PRIORITY High Medium Low
INTEGRITY Location Setting Design Materials Workmanship Feeling Association Not historic-age
ALTERATIONS Not historic-age; no alterations noted.
NOTES

# PHOTOGRAPH



View Google Earth 2024 Aerial | Roof



Old Fitzhugh Road Historic District

Post Oak Preservation Solutions | Surveyed 2024

Item 3.

## **IDENTIFICATION**

ADDRESS 380 Mercer Street			
CITY/TOWN Dripping Springs			
COUNTY Hays		STATE TX	
HISTORIC NAME Garza Ranch/G	arnett Ranch		
CURRENT NAME n/a			
LAT 30.193979	LONG -98.090	)547	
PARCEL# R17897, R23572	1		
LEGAL DESCRIPTION A0415 PH	IILIP A SMITH SUF	RVEY, ACRES 1.02;	
A0415 PHILIP A SMITH SURVEY, AC	RES 3.53		
OWNER NAME Garza, Richard R	& Rosa L		
OWNER ADDRESS 380 W Merce	er St		
Dripping Spr	ings, TX 78620		
HISTORIC USE Domestic / Single	Dwelling		
CURRENT USE Domestic / Single	e Dwelling		

CATEGORY Building Site Structure Object	ACREAGE 4.55
	ACREAGE 4.55
ARCHITECTURAL STYLE(S) No Style	T
NO. OF STORIES 1	PLAN Rectangular
ROOF TYPE Gable	ROOF MATERIAL Corrugated metal
WALL CLADDING Limestone, horizontal plank	WINDOWS Historic Replacement
WINDOW MATERIAL/CONFIGURATION Wood-sash, doub	ple-hung, 6/6; some with aluminum-frame storm windows
FRONT PORCH TYPE/PLACEMENT None	
CHARACTER-DEFINING FEATURES Little ornament, limest	tone exterior walls, location setback from main roads adjacent to agricultural
CHARACTER-DEFINING FEATURES Little ornament, limest work zone	tone exterior walls, location setback from main roads adjacent to agricultural
	tone exterior walls, location setback from main roads adjacent to agricultural
work zone	tone exterior walls, location setback from main roads adjacent to agricultural
work zone <b>LANDSCAPE FEATURES</b> The main building sits near the cer	
work zone         LANDSCAPE FEATURES         The main building sits near the certain building sits near	nter of two adjacent, associated parcels. A gravel drive provides access from
work zone <b>LANDSCAPE FEATURES</b> The main building sits near the cer Mercer Street. Ruins associated with former residences are loca grass cover the remainder of the parcels.	nter of two adjacent, associated parcels. A gravel drive provides access from
work zone           LANDSCAPE FEATURES         The main building sits near the cer           Mercer Street. Ruins associated with former residences are local	nter of two adjacent, associated parcels. A gravel drive provides access from
work zone <b>LANDSCAPE FEATURES</b> The main building sits near the cer Mercer Street. Ruins associated with former residences are loca grass cover the remainder of the parcels.	nter of two adjacent, associated parcels. A gravel drive provides access from
work zone <b>LANDSCAPE FEATURES</b> The main building sits near the cer Mercer Street. Ruins associated with former residences are loca grass cover the remainder of the parcels.	nter of two adjacent, associated parcels. A gravel drive provides acc

**ANCILLARY STRUCTURES** No Yes Four outbuildings, two separate ruins associated with former residences

### **ARCHITECTURAL HISTORY**

#### CONSTRUCTION DATE c. 1965

DISTRICT PERIOD OF SIGNIFICANCE 1881-1970

#### MOVED No Yes, Date

**HISTORIC CONTEXT** Property ownership of this parcel was difficult to discern; it appears it was inherited by W.S. Chapman's widow who conveyed it to her daughter Fannie Coopwood in 1918. Coopwood sold to W.S. Garnett, Sr. and W.S. Garnett, Jr. (deed mentions a well, an old barn) in 1935, then by Garnett's heirs to Mary Lou Haster in the 1950s, Epifanio and Francisco Garza in 1960, and Richard and Rosa Garza in 1974. This residence was likely constructed by members of the Garza family.

#### **PRIORITY ASSESSMENT**

**PRIORITY** High Medium Low

INTEGRITY Accation Setting Design Materials Workmanship Feeling Association

**ALTERATIONS** Much of the masonry veneer is in disrepair and is crumbling from the building's exterior. There appears to be a shed roof addition on the north elevation.

**ENDANGERED** No Yes Deteriorated cladding has left the building structure exposed to the elements

## LOCATION MAP



# PHOTOGRAPHS



View SW | North and east elevations



View W | East elevation

OLD FITZHUGH ROAD HISTORIC DISTRICT | RESOUF

В

ANCILLARY STRUCTURE #40B	
CATEGORY Building Site Structure Object	CONSTRUCTION DATE c. 1975
CURRENT USE Agriculture / Outbuilding	HISTORIC USE n/a; not historic-age
NO. OF STORIES 1	<b>EXTERIOR WALL CLADDING</b> Corrugated metal, plywood panels
ROOF TYPE Shed	ROOF MATERIAL Corrugated metal
NOTES Likely constructed during the period of Garza family ownership	

PRIORITY ASSESSMENT
PRIORITY High Medium Low
INTEGRITYLocationSettingDesignMaterialsWorkmanshipFeelingAssociationNot historic-age
ALTERATIONS Not historic-age; replacement siding.
NOTES

# PHOTOGRAPH



OLD FITZHUGH ROAD HISTORIC DISTRICT | RESOUR

С

ANCILLARY STRUCTURE #40C	
CATEGORY Building Site Structure Object	CONSTRUCTION DATE c. 1975
CURRENT USE Agriculture / Outbuilding	HISTORIC USE n/a; not historic-age
NO. OF STORIES 1	EXTERIOR WALL CLADDING Vertical wood plank, plywood
ROOF TYPE Gable	ROOF MATERIAL Corrugated metal
NOTES Likely constructed during the period of Garza family ownership	

PRIORITY ASSESSMENT
PRIORITY High Medium Low
INTEGRITY Location Setting Design Materials Workmanship Feeling Association Not historic-age
ALTERATIONS Not historic-age; replacement siding.
NOTES

# PHOTOGRAPH



View SW | North and east elevations

D

ANCILLARY STRUCTURE #40D	
CATEGORY Building Site Structure Object	CONSTRUCTION DATE c. 1960
CURRENT USE Agriculture / Outbuilding	HISTORIC USE Agriculture / Outbuilding
NO. OF STORIES 1	EXTERIOR WALL CLADDING Corrugated metal
ROOF TYPE Shed	ROOF MATERIAL Corrugated metal
NOTES	

#### **PRIORITY ASSESSMENT**

PRIORITY High Medium Low
INTEGRITY 🛛 Location 🗍 Setting 🖾 Design 🖾 Materials 🖾 Workmanship 🖾 Feeling 🖾 Association 🗌 Not historic-age
ALTERATIONS No significant alterations noted.
NOTES

## PHOTOGRAPH



View W | North and east elevations

OLD FITZHUGH ROAD HISTORIC DISTRICT | RESOUL

E


# ANCILLARY STRUCTURE #40E CATEGORY Building Site Structure Object CONSTRUCTION DATE c. 1940 CURRENT USE Agriculture / Barn HISTORIC USE Agriculture / Barn NO. OF STORIES 1 EXTERIOR WALL CLADDING Vertical wood plank ROOF TYPE Broken Gable ROOF MATERIAL Corrugated metal NOTES Likely constructed during the period of Garza family ownership

#### **PRIORITY ASSESSMENT**

PRIORITY High Medium Low
INTEGRITY 🛛 Location 🏹 Setting 🖾 Design 🖾 Materials 🖾 Workmanship 🖾 Feeling 🖾 Association 🗌 Not historic-age
ALTERATIONS No significant alterations noted, some missing roof material.
NOTES

# ENDANGERED No Yes

#### PHOTOGRAPH



View SW | North and east elevations

OLD FITZHUGH ROAD HISTORIC DISTRICT | RESOU

Item 3.

ANCILLARY STRUCTURE #40F	
CATEGORY Building Site Structure Object	CONSTRUCTION DATE c. 1940
CURRENT USE Other / Ruin	HISTORIC USE Possible Domestic/Single Dwelling or
	Agricultural/Ranching
NO. OF STORIES n/a	EXTERIOR WALL CLADDING Limestone
ROOF TYPE n/a	ROOF MATERIAL n/a
NOTES Unclear if originally domestic or agricultural function. Sketch map in Clear Springs, Limestone Ledges indicates the presence of "rock	

pens" on the Garnett property, so possible this historically served an agricultural/ranching purpose. Likely constructed during the Garnett family ownership.

PRIORITY ASSESSMENT
PRIORITY High Medium Low
INTEGRITY ALocation Setting Design Materials Workmanship Feeling Association Not historic-age
<b>ALTERATIONS</b> Limestone walls of a former structure, possibly a residence. Structure no longer has a roof, doors, or windows.
NOTES

**ENDANGERED** No Yes Ruins, at risk of further deterioration/demolition.

#### PHOTOGRAPH



View W | East elevation

OLD FITZHUGH ROAD HISTORIC DISTRICT | RESOUR

G

ANCILLARY STRUCTURE #40G	
CATEGORY Building Site Structure Object	CONSTRUCTION DATE c. 1940
CURRENT USE Other / Ruin	HISTORIC USE Part of Domestic / Single Dwelling
NO. OF STORIES n/a	EXTERIOR WALL CLADDING n/a
ROOF TYPE n/a	ROOF MATERIAL n/a
<b>NOTES</b> This may be a remnant of the old Garnett family home	

PRIORITY ASSESSMENT
PRIORITY High Medium Low
INTEGRITY 🛛 Location 🖾 Setting 🗋 Design 🖾 Materials 🖾 Workmanship 🗍 Feeling 🗍 Association 🗍 Not historic-age
ALTERATIONS This limestone chimney is all that remains of a former residence.
NOTES
<b>ENDANGERED</b> No Yes Ruins, at risk of further deterioration/demolition.

## PHOTOGRAPH



View SW | East elevation



#### HISTORIC PRESERVATION MANUAL CERTIFICATE OF APPROPRIATENESS REVIEW

Date: March 28, 2024 Project: 575 Old Fitzhugh Road, Dripping Springs, TX 78620 McKena Strobel & Bryan Strobel Applicant: Historic District: Fitzhugh Road Historic District Base Zoning: **Residential** Proposed Use: Commercial (office)  $\Box$  Concept Plan (NA)  $\Box$  Exterior Elevations (N/A) Current Photograph Submittals: Color & Materials Samples The following review has been conducted for the City of Dripping Springs to determine compliance and consistency with the City of Dripping Springs CODE OF ORDINANCES, Title 2 BUILDING AND DEVELOPMENT

REGULATIONS, Chapter 24, BUILDING REGULATIONS, Article 24.07: HISTORIC PRESERVATION, Section

# Project Type & Description:

Add awning for covered entrance, ADA ramp and rear patio, and parking on site

24.07.014: "CRITERIA FOR ISSUANCE OF CERTIFICATE OF APPROPRIATENESS."

Review Summary, General Findings: "Approval as Submitted"

General Compliance Determination- Compliant N/A

**Staff Recommendations / Conditions of Approval:** 

1. Approval as Submitted

Case History / Findings of Fact:

The applicant has request a Certificate of Appropriateness to extend the awning over the ROW-facing entry, to add an ADA accessible ramp and patio to the rear of of the building, and to add parking to the site.

\* \* \*

#### **CERTIFICATE OF APPROPRIATENESS- Staff Review Summary:**

#### Historic Resource Background /Survey Information:

#### 575 Old Fitzhugh Road

Historic District Contribution Status: "Non-Contributing."

Historic Resource "Priority Rating:" N/A

#### **Project Overview: 575 Fitzhugh Rd Renovation**

The applicant is requesting approval to add an awning to the ROW-facing entrance, to add an ADA accessible ramp and a porch to the rear, and to add parking on site.

\* \* \*

#### Design Standards Consistency: "Fitzhugh Road Design and Development Standards"

**Character/Vision:** "Historic Small Farmsteads; Eclectic Revitalization - new/old; Adaptive ReUse / Appropriate Rehab Mixed Use" - The proposed design is compatible with the "historic farmstead" look and feel.

**Design Principles:** "Protect Historic Farmstead Scale & Character" - The alterations are not overwhelming the scale and character of the building.

Preferred Uses: "Residential Rehab" - This project is rehabilitating a house into an office space.

#### Site Planning & Building Placement: N/A

**Parking Arrangement:** "Onsite Lots @ Rear of Property" - The parking will be situated at the rear and in front of the building, however lot provides space for infill to "hide" the front parking in the future. Additionally the front parking is setback approximately 80' from the ROW.

Building Footprint / Massing / Scale: N/A

**Street Frontage / Articulation:** "Front porch / awnings @ Entrances - min. 50% of frontage" - The existing awning, which covers 100% of the facade, will remain. The additional coverage at the front entrance will extend the coverage out from the building.

**Porches:** N/A

**Roofs:** N/A

Materials: N/A

Color Palette: N/A

**Tree Preservation:** N/A

Landscape Features: N/A

#### <u>CRITERIA FOR CERTIFICATE OF APPROPRIATENESS</u> (SECTION 24.07.014)

(a)	STANDARDS & DESIGN GUIDELINES OBSERVED: Project is guided by applicable Historic Preservation Standards and Design Guidelines.
(b)	Compliant Non-Compliant Not Applicable MINIMAL ALTERATION: Reasonable efforts made to adapt property requiring minimal alteration of building, structure, object site & environment.
	Compliant I Non-Compliant I Not Applicable
(c)	<b>ORIGINAL QUALITIES PRESERVED</b> : Distinguishing original qualities or characteristics not destroyed. Removal or alteration of historic material or distinguishing architectural features avoided.
	Compliant I Non-Compliant I Not Applicable
( <b>d</b> )	<b>PERIOD APPROPRIATENESS</b> : Buildings, structures, objects, sites recognized as products of their own time. Alterations without historic basis or creating an earlier appearance discouraged.
	🗆 Compliant 🛛 Non-Compliant 🗖 Not Applicable
(e)	CUMULATIVE & ACQUIRED SIGNIFICANCE:

	Cumulative changes with acquirespected.	ired and contributing significance are recognized and			
	respected.	□ Compliant	□ Non-Compliant	Not Applicable	
( <b>f</b> )	<b>DISTINCTIVE STYLISTIC</b> Distinctive stylistic and charac retained where possible.	cteristic features			
(g)	<b>DETERIORATED ARCHITECTURAL FEATURES</b> : Deteriorated architectural features repaired rather than replaced. Necessary replacements reflect replaced materials. Repair or replacement based on historical evidence not conjecture or material availability.				
		$\Box$ Compliant	□ Non-Compliant	Not Applicable	
( <b>h</b> )	<b>NON-DAMAGING SURFACE CLEANING METHODS</b> : Surface Cleaning Methods prescribed are as gentle as possible. No sandblasting or other				
	damaging cleaning methods.	$\Box$ Compliant	□ Non-Compliant	Not Applicable	
(i)	ARCHEOLOGICAL RESO Reasonable efforts made to pro adjacent to project.	otect and preserv	ve archeological resour	_	
(j)	Compliant Non-Compliant Not Applicable CONTEMPORARY DESIGN- CONTEXT SENSITIVE & COMPATIBLE: Contemporary alterations & additions do not destroy significant historical, architectural, or cultural material and are compatible with the size, scale, color, material and character of the property, neighborhood or environment.				
		Compliant	□ Non-Compliant	□ Not Applicable	
( <b>k</b> )	<b>RETROVERSION- ESSEN</b> Future removal of new additio building, structure, object or si	ns & alterations			
		Compliant	□ Non-Compliant	□ Not Applicable	
(1)	<b>PAINT COLORS- HISTORICAL BASIS:</b> Paint colors based on duplications or sustained by historical, physical or pictorial				
	evidence, not conjecture.	□ Compliant	□ Non-Compliant	Not Applicable	
( <b>m</b> )	HISTORIC DISTRICT COM	NTEXT- OVER	RALL COMPATIBII	JTY:	

Construction plans are compatible with surrounding buildings and environment vis. height, gross volume and proportion.

Compliant Non-Compliant Not Applicable

#### APPLICATION FOR CERTIFICATE OF APPROPRIATENESS (SECTION 24.07.015)

#### (g) EXPEDITED PROCESS FOR SMALL PROJECTS: ELIGIBILITY = "Not Eligible" Expedited process for small projects (cumulative costs < \$10,000); must be "No" to all:

<b>Building Footprint Expansion/Reduction?</b>	$\Box$ Yes	No No
Façade Alterations facing Public Street or ROW?	Yes	🗆 No
Color Scheme Modifications?	$\Box$ Yes	No No
Substantive/Harmful Revisions to Historic District?	$P \square Yes$	No

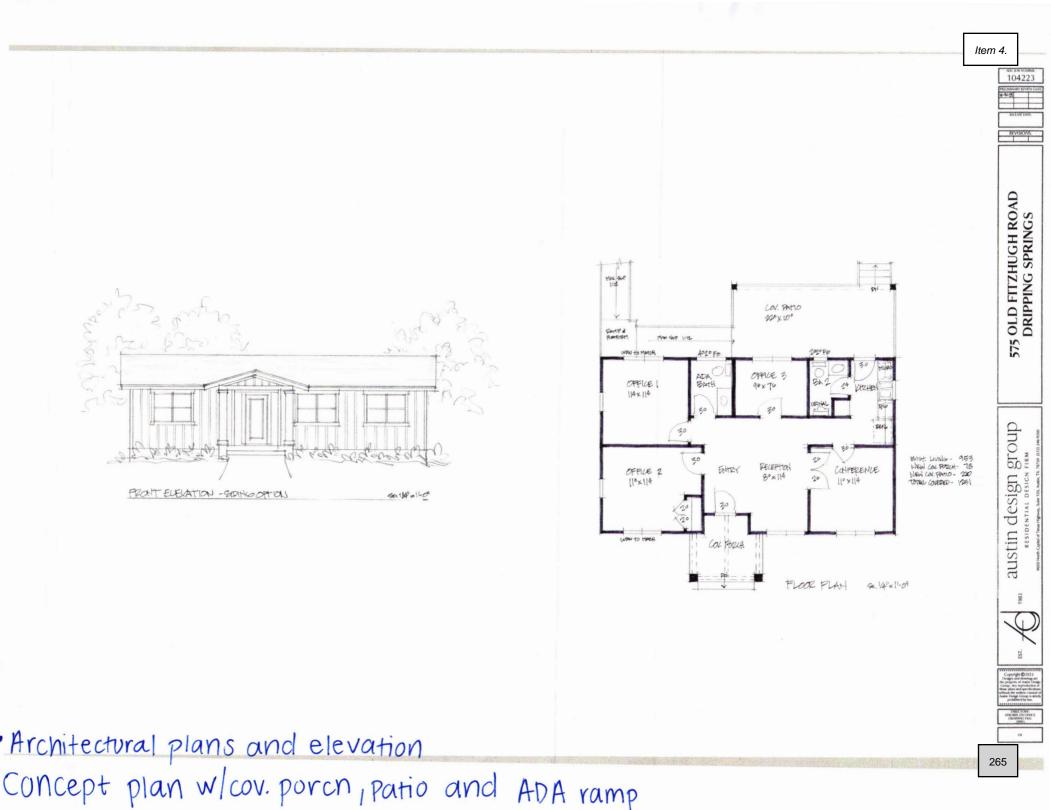
\* \* \*

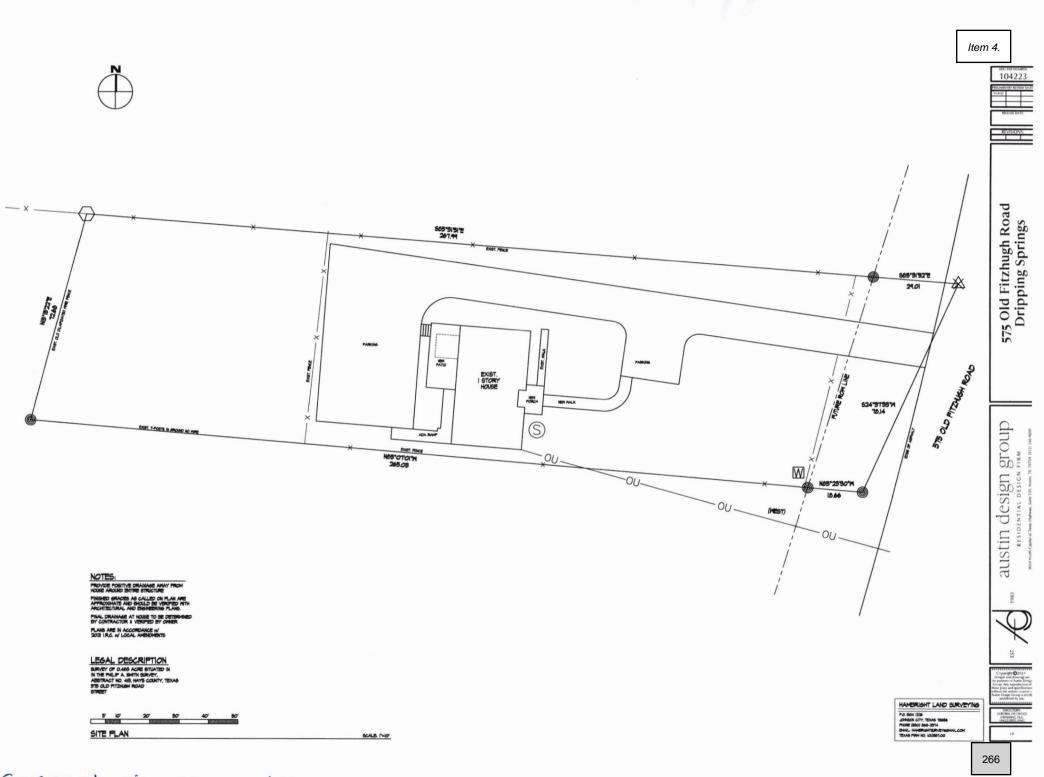
Please contact (512) 659-5062 if you have any questions regarding this review.





**575 OFR: "Current Condition".** Images from Google Maps, 2023.





# Concept site plan w/Flatwork



# APPLICATION FOR CERTIFICATE OF APPROPRIATENESS

Name of Applicant: MCKENA Strobel & Bryan strobel					
Mailing Address: 209 N canyonwood Dr. Dripping Springer Tx 78620					
Phone Number: (512) 408-1883 Email Address: Motrobel a strobel - 110. com					
Name of Owner (if different than Applicant): <u>575 Old Fitzhugh LL</u> C					
Mailing Address: 575 old Fitzhugh Rd Dripping Springer TX 78620					
Phone Number: (512) 448-1883					
Address of Property Where Structure/Site Located: 575 Old Fitzhugh Rd.					
Dripping Springs TX 78620					
District Located or Landmark:  Mercer Street Old Fitzhugh Road Hays Street					
Individual Landmark (Not in an Historic District)					
Zoning Classification of Property: <u>Revidentia</u>					
Proposed Use of Property (reference Land Use Chart in Zoning Ordinance): Resone to commercial and remodel home into					
an office to work from with offices and conference room					
Description of Proposed Work: <u>Create a new roof line For</u>					
a covered entrance and parking.					



지는 가슴 전 가격 전 1973년에 340명 지는 가는 것, 전 2475년 2017년 1월 1977년 1971년 1

이 가는 아이들이 있는 것은 것이 있는 것에서 한 것을 가지 않는 것이 있는 것이 있는 것이 있는 것이 있었다. (1998년 1998년 1997년 1997년 1998년 1998년 1998년 1998년 1997년 - 1997년 1 1997년 - 1997년 1

Description of How Proposed Work will be in Character with Architectural and/or Historical Aspect of Structure/Site and the Applicable Zoning Requirements:

· Exterior paint color to be Heron Plume SW6070 New entry door line for porches New roof ·Add Hatwork ramd for parking Estimated Cost of Proposed Work? 5,000 - 4 50,000 Intended Starting Date of Proposed Work: as possible Intended Completion Date of Proposed Work: 6 months after start

#### ATTACH THE FOLLOWING DOCUMENTS (in a form acceptable to the City):

□ Current photograph of the property and adjacent properties (view from street/right-ofway)

□ Concept Site Plan: A drawing of the overall conceptual layout of a proposed development, superimposed upon a topographic map or aerial photo which generally shows the anticipated plan of development

- □ Elevation drawings/sketches of the proposed changes to the structure/site
- $\Box$  Samples of materials to be used
- □ Color chips of the colors which will be used on the structure (if applicable)
- □ Sign Permit Application (if applicable)
- □ Building Permit Application (if applicable)
- □ Application for alternative exterior design standards and approach (if applicable)
- □ Supplemental Design Information (as applicable)

Signature of Applicant

2 20 2024 Date 2 20 2024 Date

Signature of Property Owner Authorizing the Proposed Work

Date Received: Received By:					
Project Eligible for Expedited Process: 🗆 Yes 🛛 🗆 No					
Action Taken by Historic Preservation Officer:   Approved  Denied					
□ Approved with the following Modifications:					
Signature of Historic Preservation Officer   Date					
Date Considered by Historic Preservation Commission (if required):					
□ Approved □ Denied					
□ Approved with the following Modifications:					
Historic Preservation Commission Decision Appealed by Applicant:  Ves No Date Appeal Considered by Planning & Zoning Commission (if required):					
□ Approved □ Denied					
□ Approved with the following Modifications:					
Planning & Zoning Commission Decision Appealed by Applicant:  Yes  No Date Appeal Considered by City Council (if required):					
□ Approved □ Denied					
□ Approved with the following Modifications:					

Submit this application to City Hall at 511 Mercer St./P.O. Box 384, Dripping Springs, TX 78620. Call City Hall at (512)858-4725 if you have questions regarding this application.